# NOTICE OF A MEETING OF THE COMMISSIONERS COURT OF CALDWELL COUNTY, TEXAS



Notice is hereby given that an open meeting of the Caldwell County Commissioners Court will be held on <u>Tuesday</u>, <u>January 23</u>, <u>2024 at 9:00 AM</u> in 110 S Main St. 2nd Floor, Lockhart, Texas at which time the following subjects will be discussed, considered, passed or adopted, to wit:

- A. CALL MEETING TO ORDER
- B. INVOCATION
- C. PLEDGE OF ALLEGIANCE TO THE U.S. AND TEXAS FLAGS:

(Texas Pledge: Honor the Texas Flag; I pledge allegiance to thee, Texas, one state under God, one and indivisible.)

### D. ANNOUNCEMENTS:

Items or comments from Court members or staff.

#### E. CITIZENS' COMMENTS:

At this time any person may speak to Commissioners Court if they have filled out a Caldwell County Commissioners Court Participation Form. Comments will be limited to four (4) minutes per person. No action will be taken on these items and no discussion will be had between the speaker(s) and members of the Court. The Court does retain the right to correct factual inaccuracies made by the speakers. (If longer than 30 minutes, then the balance of comments will continue as the last agenda item of the day.) Citizens' Comments may be submitted to the Court by using the form found at: http://www.co.caldwell.tx/us/page/caldwell.CommissionersCourtForm

### F. CONSENT AGENDA:

(The following consent items may be acted upon in one motion.)

- F.1 To approve payments of County Invoices and Purchase Orders in the amount of \$679,390.31.
- F.2 To approve County Payroll payment in the amount of \$416,403.66 (12/17/2023 12/30/2023).
- F.3 To approve County Payroll Tax payment in the amount of \$122,832.86 (12/17/2023 12/30/2023).
- F.4 To accept the Caldwell County Constable PCT #3 2023 Racial Profiling Report.
- F.5 To ratify election services contracts with local political parties to conduct their primary elections.

### G. EXECUTIVE SESSION:

- G.1 Pursuant to Texas Government Code Section 551.87: Deliberation regarding economic development negotiations associated with Project Snow. Possible action may follow in open court. Speaker: Judge Haden/Chase Goetz; Backup: 0; Cost: \$0.00
- G.2 Pursuant to Texas Government Code Section 551.87: Deliberation regarding economic development negotiations associated with Project Celebration. Possible action may follow in open court. Speaker: Judge Haden/Chase Goetz; Backup: 0; Cost: \$0.00

### H. DISCUSSION/ACTION ITEMS:

- H.1 Regarding the burn ban. Speaker: Judge Haden/Hector Rangel; Backup: 2; Cost: \$0.00
- H.2 To approve a Proclamation designating February 2024 as Career and Technical Education Month. Speaker: Judge Haden/Rachel Sotelo; Backup: 1; Cost: \$0.00
- H.3 To appoint Christine Ohlendorf to the Board of Caldwell County Community Services Foundation. Speaker: Judge Haden; Backup: 0; Cost: \$0.00
- H.4 To consider the approval of submitting a grant application for the Rural Law Enforcement Grant
   Program established by Senate Bill (SB) 22 to provide financial assistance to the Sheriff's Office.
   Speaker: Judge Haden/Amber Quinley/Sheriff Lane; Backup: 12; Cost: \$0.00
- H.5 To consider the approval of submitting a grant application for the Rural Law Enforcement Grant Program established by Senate Bill (SB) 22 to provide financial assistance to the District Attorney's Office. Speaker: Judge Haden/Amber Quinley/Fred Weber; Backup: 12; Cost: \$0.00
- H.6 To approve budget amendment #07 transferring \$3,100 from Repairs and Maintenance to Sheriff's Office Dues and Subscriptions. Speaker: Judge Haden/Danie Teltow; Backup: 1; Cost: \$0
- H.7 To approve fiscal security for construction of Cool Water Acres with a subdivision bond in the amount of \$2,299,477.33. Speaker: Judge Haden/Commissioner Horne/Donald Leclerc; Backup: 2; Cost: \$0.00
- H.8 To approve the Preliminary Plat of CH Callihan consisting of seven residential lots on approximately 13.177 acres located on Callihan Road and Bugtussle Lane. Speaker: Commissioner Horne/Kasi Miles; Backup: 27; Cost: \$0.00
- H.9 To approve the Final Plat of Tenny Creek Ranch consisting of 20 residential lots on approximately
   60.583 acres located on Hall Road in Luling, Texas. Speaker: Commissioner Horne/Kasi Miles;
   Backup: 40; Cost: \$0.00
- H.10 To approve the Final Plat for Spanish Oaks consisting of 11 residential lots on approximately 20.03 acres located on Old Colony Line Road and Spanish Oaks Road. Speaker: Commissioner Horne/Kasi Miles; Backup: 15; Cost: \$0.00
- H.11 To consider approval of an interlocal cooperation agreement between the County and the Capital Area Council of Governments (CAPCOG), a signatory agent for the South Central Planning and Development Commission (SCPDC), for the County's use of MyGovernmentOnline software to enable online permitting for development services. Speaker: Commissioner Theriot/Chase Goetz; Backup: 18; Cost: \$3,125.04
- H.12 To consider approval of a donation agreement between the County and Sagada Dos LLC, for the donation of \$100,000.00 to construct, maintain, and repair a concrete road within the Sagada Dos subdivision located at Aguila Road off 1950 Homannville Trail, Lockhart, Texas 78644. Speaker: Commissioner Theriot/Chase Goetz; Backup: 3; Cost: \$0.00
- H.13 To approve the Preliminary Plat for Sage Hills Estates consisting of 12 residential lots on approximately 62.322 acres located on Tower Road. Speaker: Commissioner Theriot/Kasi Miles; Backup: 23; Cost: \$0.00
- H.14 To approve the construction bond in the amount of \$1,463,356.73 for Lively Stone Subdivision, Phase 13. Speaker: Judge Haden/Commissioner Thomas/Donald Leclerc; Backup: 3; Cost: \$0.00
- H.15 To approve the Final Plat for Sandy Creek Estates consisting of 8 residential lots on approximately 27.410 acres located on Sandy Creek Road. Speaker: Commissioner Thomas/Kasi Miles; Backup: 22; Cost: \$0.00

### I. DISCUSSION ONLY:

I.1 To discuss the development agreement for the Lantana Subdivision located on FM 2720. Speaker: Commissioner Westmoreland/Kasi Miles/Devin Lee Kleinfelder; Backup: 26; Cost: \$0.00

#### J. ADJOURNMENT:

As authorized by Chapter 551 of the Texas Government Code, the Commissioners Court of Caldwell County, Texas, reserves the right to adjourn into Executive Session at any time during the course of this meeting to discuss any of the matters listed above. The Court may adjourn for matters that may relate to: Texas Government Code Section 551.071(1) (Consultation with Attorney about Pending or Contemplated Litigation or Settlement Offers); Texas Government Code Section 551.071(2) (Consultation with Attorney when the Attorney's Obligations Under the Texas Disciplinary Rules of Professional Conduct of the State Bar of Texas Conflicts with Chapter 551 of the Texas Government Code); Texas Government Code Section 551.072 (Deliberations about Real Property); Texas Government Code Section 551.073 (Deliberations about Prospective Gift Donations); Texas Government Code Section 551.074 (Deliberations about a County Advisory Body); Texas Government Code Section 551.076 (Deliberations about Security Devices or Security Audits); Texas Government Code Section 551.084 (Exclusion of Witness from Hearing); Texas Government Code Section 551.087 (Deliberations about Economic Development Negotiations); and Texas Government Code Section 551.089 (Deliberations about Security Devices or Security Audits). In the event that the Court adjourns into Executive Session, the Court will announce the section of the Government Code the Commissioners Court is using as its authority to enter into an Executive Session. The meeting facility is wheelchair accessible and accessible parking spaces are available. Requests for accommodations or interpretive services must be made 48 hours prior to this meeting. Please contact the County Judge's Office at 512-398-1808 for further information.

Notice: Any documents linked to an item listed in this Agenda are subject to change both after posting and after discussion and vote during the Commissioners Court meeting. A copy of this Notice has been posted on the outdoor bulletin board located at the Caldwell County Courthouse, 110 S. Main Street, Lockhart, Texas 78644. Said place is readily accessible to the general public at all times, and will remain posted continuously for at least 72 hours preceding the scheduled time of the meeting. A copy of this Notice has also been posted online at the County's website at https://www.co.caldwell.tx.us/page/caldwell.CommissionersCourtAgendaMinutesandVideo.

### **AGENDA ITEM NO. F.1**

## **Caldwell County Agenda Item**

**AGENDA DATE:** January 23, 2024

**Type of Agenda Item:** Departmental Report

**Subject:** To approve payments of County Invoices and Purchase Orders

in the amount of \$679,390.31.

**Costs:** \$679,390.31

**Agenda Speakers:** Judge Haden/Danie Teltow

Backup Materials: Attached

**Total # of Pages:** 28



Caldwell County, TX

## **Expense Approval Register**

Packet: APPKT13982 - AP 1/23/2024

ELL					
Vendor Name	Payable Number	Description (Item)	Account Name	Account Number	Amount
Fund: 001 - GENERAL FUND					
BARBARA J. ROBIRDS	81561368	REFUND/REIMBURSEMENT	DISTRICT CLERK FEES	001-4000-0410	615.00
OMNIBASE SERVICES OF TEX	1/9/2024	FAILURE TO APPEAR PROGR	DUE TO State-Failure to App	001-2730	1,356.00
MICHAEL HANFORD MORRIS	076500	DEFENDANT REFUND	REFUNDS & DISCOUNTS	001-1000-0140	335.00
MICHAEL HANFORD MORRIS	076640	REFUND REQUEST	REFUNDS & DISCOUNTS	001-1000-0140	161.00
STRICKLAND LAW FIRM - LA	01032024	EXPUNCTION CERTIFIED MAIL	DISTRICT CLERK FEES	001-4000-0410	449.00
				_	2,916.00
Department : 2120 - COU	NTV TREASURER				
PRINTING SOLUTIONS	4525 POS	OFFICE SUPPLIES 4525 POS	OFFICE SUPPLIES	001-2120-3110	108.00
	.525 : 65	0.1.02 00.1 2.20 1020 1 00		20 - COUNTY TREASURER Total:	108.00
Damanton and 1 2420 COLL	NITY ALIDITOR		- op		
Department : 2130 - COU		VEVDOADD MAQUISE 8 SCAN	MAACHINEDY AND FOLUDATION	004 2420 5240	200.00
AMAZON.COM SALES, INC	161W-W79D-9DYP	REYBOARD/IVIOUSE & SCAIN	MACHINERY AND EQUIPMENT		269.98 <b>269.98</b>
			Department 2	2130 - COUNTY AUDITOR Total:	209.90
Department: 2140 - TAX					
DARLA LAW	DECEMBER 2023	MILEAGE FOR DECEMBER 20		001-2140-4260	271.17
			Department 2140 - TAX	( ASSESSOR - COLLECTOR Total:	271.17
Department: 2150 - COU	NTY CLERK				
TEXAS ASSOCIATION OF CO	344883	2024 PROBATE ACADEMY	TRAINING	001-2150-4810	150.00
TEXAS ASSOCIATION OF CO	344884	2024 PROBATE ACADEMY	TRAINING	001-2150-4810	150.00
PRINTING SOLUTIONS	4510 POS	RUBBER STAMPS	OFFICE SUPPLIES	001-2150-3110	41.20
			Departmen	t 2150 - COUNTY CLERK Total:	341.20
Department: 3200 - DIST	RICT ATTORNEY				
TRANSUNION RISK AND ALT	234599-202312-1	DUES AND SUBSCRIPTIONS	DUES & SUBSCRIPTIONS	001-3200-3050	150.00
TEXAS DISTRICT & COUNTY A	238043	DUES AND SUBSCRIPTIONS	DUES & SUBSCRIPTIONS	001-3200-3050	160.00
CITIBANK NA	3991196637	HotDocs Desktop License	REPAIRS & MAINTENANCE	001-3200-4510	840.00
CITIBANK NA	55432863349208487406805	JUVINILE LAW CONFERENCE	TRAINING	001-3200-4810	375.00
LOCAL LINUX, INC	80041	OFFICE SUPPLIES	OFFICE SUPPLIES	001-3200-3110	526.50
			Department 32	00 - DISTRICT ATTORNEY Total:	2,051.50
Department: 3220 - DIST	RICT CLERK				
DEWITT POTH & SON	741448-0	DISTRICT CLERK 741448	OFFICE SUPPLIES	001-3220-3110	379.90
DEWITT POTH & SON	741530-0	OFFICE SUPPLIES 741530-0	OFFICE SUPPLIES	001-3220-3110	102.71
DEWITT POTH & SON	741530-1	OFFICE SUPPLIES 741530-1	OFFICE SUPPLIES	001-3220-3110	17.62
			Departmen	t 3220 - DISTRICT CLERK Total:	500.23
Department: 3230 - DIST	RICT IUDGE				
CLIFFORD W. MCCORMACK	22-185	CAUSE 22-185	ADULT - ATTY LITIGATION EX	001-3230-4080	5.00
CLIFFORD W. MCCORMACK	22-185	CAUSE 22-185	ADULT - INDIGENT ATTORNEY		960.00
ALEXANDER LEE CALHOUN	21-243/20-295	CAUSE 21-241/20-295	ADULT - ATTY LITIGATION EX		5.00
ALEXANDER LEE CALHOUN	21-243/20-295	CAUSE 21-241/20-295	ADULT - INDIGENT ATTORNEY		1,700.00
HOMER P. CAMPBELL	NOT INDICTED	CAUSE NUMBER NI	ADULT - INDIGENT ATTORNEY	001-3230-4160	500.00
PEARSALL LAW FIRM PC	21-FL-628	ATTORNEY VOUCHER	ADULT - INDIGENT ATTORNEY	001-3230-4160	3,832.25
LEON TRANSLATIONS	23466	23466 12/20/2023	ADMINISTRATIVE EXPENDIT	001-3230-4011	250.00
RELX INC. DBA LEXISNEXIS	3094870205	District Judge	OFFICE SUPPLIES	001-3230-3110	84.00
ANDREA TITUS	21-164	ORDER TO PAY	ADULT - INDIGENT ATTORNEY	001-3230-4160	1,200.00
PHILLIP G TURNER	23-119A	CAUSE 23-119	ADULT - ATTY LITIGATION EX	001-3230-4080	5.00
PHILLIP G TURNER	23-119A	CAUSE 23-119	ADULT - INDIGENT ATTORNEY	001-3230-4160	750.00
			Department	3230 - DISTRICT JUDGE Total:	9,291.25
Department: 3240 - COU	NTY COURT LAW				
DAN MCCORMACK	50018	CAUSE 50018	ADULT - INDIGENT ATTORNEY	001-3240-4160	300.00
LAW OFFICE OF DAVID GLICK		ORDER TO PAY	ADULT - INDIGENT ATTORNEY		700.00
VICTOREA D. BROWN	47831, 48058, 48994, 49410	CAUSE	ADULT - ATTY LITIGATION EX		20.00
VICTOREA D. BROWN	47831, 48058, 48994, 49410	CAUSE	ADULT - INDIGENT ATTORNEY	001-3240-4160	1,080.00
PETER DAVID REED	49050	CAUSE 49050	ADULT - INDIGENT ATTORNEY	001-3240-4160	850.00

1/12/2024 9:53:19 AM Page 1 of 9

Expense Approval Register				Packet: APPKT13982 - A	AP 1/23/2024
Vendor Name	Payable Number	Description (Item)	Account Name	Account Number	Amount
HOLLIS WILBURN BURKLUND	47856	CAUSE 47856	ADULT - INDIGENT ATTORNEY	001-3240-4160	650.00
KRISTEN DAVIS C/O REESE &	48946	expenses	ADULT - ATTY LITIGATION EX	001-3240-4080	5.00
KRISTEN DAVIS C/O REESE &	48946	ATTORNEY FEE	ADULT - INDIGENT ATTORNEY	001-3240-4160	345.00
ODP BUSINESS SOLUTIONS	344960754001	OFFICE SUPPLIES	OFFICE SUPPLIES	001-3240-3110	14.33
ODP BUSINESS SOLUTIONS	3457559667001	OFFICE SUPPLIES	OFFICE SUPPLIES	001-3240-3110	15.09
ODP BUSINESS SOLUTIONS	645753357001	ID CARD HOLDER	OFFICE SUPPLIES	001-3240-3110	23.48
PAUL MATTHEW EVANS	49847	ATTORNEY FEE	ADULT - ATTY LITIGATION EX	001-3240-4080	13.44
PAUL MATTHEW EVANS	49847	ATTORNEY FEE	ADULT - INDIGENT ATTORNEY	001-3240-4160	361.56
MICHAEL M. LEE	49943	CAUSE 49943	ADULT - INDIGENT ATTORNEY	001-3240-4160	1,000.00
PAUL MATTHEW EVANS	50087	ATTORNEY FEE	ADULT - ATTY LITIGATION EX	001-3240-4080	18.32
PAUL MATTHEW EVANS	50087	ATTORNEY FEE	ADULT - INDIGENT ATTORNEY	001-3240-4160	531.68
			Department 324	0 - COUNTY COURT LAW Total:	5,927.90
Department: 3253 - JUST	TICE OF THE PEACE - PRCT. 3				
TEXAS JUSTICE COURT TRAIN	5159	CIVIL COURT TRAINING	TRAINING	001-3253-4810	50.00
			Department 3253 - JUSTICE	OF THE PEACE - PRCT. 3 Total:	50.00
Donortmont : 22E4 IIIST	ICE OF THE BEACE DOCT 4		•		
CARD SERVICE CENTER	FICE OF THE PEACE - PRCT. 4 840-57800400-1-7656215-1	STAMPS	POSTAGE	001-3254-3120	132.00
CARD SERVICE CENTER					66.00
	840-57800400-1-7656228-1	STAMPS DEC 2023 MILEAGE	POSTAGE TRANSPORTATION	001-3254-3120 001-3254-4260	
DOLORES NAVARRO	DEC2023	DEC 2023 MILEAGE		E OF THE PEACE - PRCT. 4 Total:	44.67 <b>242.67</b>
			Department 3254 - JUSTICE	OF THE PEACE - PRCT. 4 Total:	242.67
Department: 4300 - COU	NTY SHERIFF				
BEST WESTERN - GOLIAD TX	63491	SAFVIC TRAINING 2/4-7/2024	TRAINING	001-4300-4810	404.43
MARSHALL CRABB	GOLIAD 2/4-7/2024	TRAINING- PER DIEM MEALS	TRAINING	001-4300-4810	206.00
ODP BUSINESS SOLUTIONS	344955773001	OFFICE SUPPLIES - INK	OPERATING SUPPLIES	001-4300-3130	26.76
CARD SERVICE CENTER	4AA0CFAD-0004	NORTH TECH INC DBA RINGL		001-4300-3130	69.00
CITIBANK NA	55429503354717675450697	FOOD HANDLERS COURSE	TRAINING	001-4300-4810	7.00
AMAZON.COM SALES, INC	1QJT-N6YP-KMTD	AIR PURIFIER FILTER	OPERATING SUPPLIES	001-4300-3130	73.20
QUADIENT LEASING USA, INC	Q1120818	CONTRACT SERVICE - POSTA		001-4300-4610	207.45
AMAZON.COM SALES, INC	1F7W-CFLG-T177	SMART LOCK FOR FRONT D	OPERATING SUPPLIES	001-4300-3130	127.38
LOCKHART MOTOR CO.,INC.	208425	Repair Unit 2001 D. Dement	REPAIRS & MAINTENANCE	001-4300-4510	553.64
			Department	4300 - COUNTY SHERIFF Total:	1,674.86
Department: 4310 - COU	NTY JAIL				
FLOWERS BAKING CO. OF SA	4038388934	Flowers Baking	FOOD SUPPLIES	001-4310-3100	402.17
PERFORMANCE FOODSERVIC	2175686	Performance Foods	FOOD SUPPLIES	001-4310-3100	883.54
TEXAS STATE NOTARY BURE	126713770	R. CUELLAR NOTARY	OPERATING SUPPLIES	001-4310-3130	45.85
SYSCO CENTRAL TEXAS, INC	813428080	Sysco Food Supplies	FOOD SUPPLIES	001-4310-3100	2,262.39
SYSCO CENTRAL TEXAS, INC	813428081	Sysco Operating Costs	OPERATING SUPPLIES	001-4310-3130	27.09
M.B. HAMMO ENTERPRISES,	93786	Janitorial Supplies	OPERATING SUPPLIES	001-4310-3130	668.83
PERFORMANCE FOODSERVIC	2179861	Performance Foods	FOOD SUPPLIES	001-4310-3100	1,567.05
UNIFIRST CORPORATION	2740124317	Uniform Services	OPERATING SUPPLIES	001-4310-3130	91.88
SYSCO CENTRAL TEXAS, INC	813435245	Sysco Food Supplies	FOOD SUPPLIES	001-4310-3100	1,589.54
SYSCO CENTRAL TEXAS, INC	813435246	Sysco Operating Costs	OPERATING SUPPLIES	001-4310-3130	294.06
SYSCO CENTRAL TEXAS, INC	813435247	Sysco Food Supplies	FOOD SUPPLIES	001-4310-3100	580.92
PERFORMANCE FOODSERVIC		Performance Foods	FOOD SUPPLIES	001-4310-3100	1,526.67
GRAINGER	9931497979	REPAIR AND MAINT	REPAIRS & MAINTENANCE	001-4310-4510	44.44
SYSCO CENTRAL TEXAS, INC	813374093	Sysco Food Supplies	FOOD SUPPLIES	001-4310-3100	2,053.28
SYSCO CENTRAL TEXAS, INC	813374094	Sysco Operating Costs	OPERATING SUPPLIES	001-4310-3130	102.03
PERFORMANCE FOODSERVIC		Performance Foods	FOOD SUPPLIES	001-4310-3100	1,427.58
FLOWERS BAKING CO. OF SA		Flowers Baking	FOOD SUPPLIES	001-4310-3100	402.17
SYSCO CENTRAL TEXAS, INC	813388672	Sysco Operating Costs	OPERATING SUPPLIES	001-4310-3130	416.83
SYSCO CENTRAL TEXAS, INC	813388673	Sysco Food Supplies	FOOD SUPPLIES	001-4310-3100	2,522.71
M.B. HAMMO ENTERPRISES,		Janitorial Supplies	OPERATING SUPPLIES	001-4310-3130	927.90
PERFORMANCE FOODSERVIC		Performance Foods	FOOD SUPPLIES	001-4310-3100	1,318.61
GRAINGER	9942731168	REPAIR AND MAINT	REPAIRS & MAINTENANCE	001-4310-4510	307.26
UNIFIRST CORPORATION	2740121011	Uniform Services	OPERATING SUPPLIES	001-4310-3130	91.88
SYSCO CENTRAL TEXAS, INC	813394934	Sysco Food Supplies	FOOD SUPPLIES	001-4310-3100	2,272.44
PERFORMANCE FOODSERVIC		Performance Foods	FOOD SUPPLIES	001-4310-3100	932.93
JAN FORD MUSTIN PH.D, P.C.	8895	PROFESSIONAL SERVICES	EMPLOYEE PHYSICALS	001-4310-4135	350.00
FARMER BROTHERS. CO.	93464693	Farmer Brothers Co.	FOOD SUPPLIES	001-4310-3100	474.50

1/12/2024 9:53:19 AM Page 2 of 9

Expense Approval Register				Packet: APPKT13982 -	AP 1/23/2024
Vendor Name	Payable Number	Description (Item)	Account Name	Account Number	Amount
SYSCO CENTRAL TEXAS, INC	813405892	Sysco Operating Costs	OPERATING SUPPLIES	001-4310-3130	62.13
SYSCO CENTRAL TEXAS, INC	813405893	Sysco Food Supplies	FOOD SUPPLIES	001-4310-3100	1,628.87
SYSCO CENTRAL TEXAS, INC	813405894	Sysco Operating Costs	OPERATING SUPPLIES	001-4310-3130	27.09
M.B. HAMMO ENTERPRISES,		Janitorial Supplies	OPERATING SUPPLIES	001-4310-3130	715.62
ODP BUSINESS SOLUTIONS	347246594001	OFFICE SUPPLIES - PAPER, FIL		001-4310-3130	180.67
FLOWERS BAKING CO. OF SA		Flowers Baking	FOOD SUPPLIES	001-4310-3100	420.36
PERFORMANCE FOODSERVIC		Performance Foods	FOOD SUPPLIES	001-4310-3100	1,486.01
UNIFIRST CORPORATION	2740122965	Uniform Services	OPERATING SUPPLIES	001-4310-3130	91.88
SYSCO CENTRAL TEXAS, INC	813411246	Sysco Food Supplies	FOOD SUPPLIES	001-4310-3100	2,418.01
LARRY D. RIVERA	EMT-30702	5' X 1' SIGN	OPERATING SUPPLIES	001-4310-3130	72.23
LARRY D. RIVERA	EIVI1-30/02	3 X 1 3IGIV		ent 4310 - COUNTY JAIL Total:	30,687.42
Donartment : 4222 COM	STADLES DOT 2		Departin	ent 4310 - COONTT JAIL TOtal.	30,007.42
Department: 4322 - CON		TIMO MAY BADIO V 3	NAACHINEDY AND EQUIDATENT	004 4222 5240	112.07
AMAZON.COM SALES, INC	17RL-PMFF-FTTQ	TWO WAY RADIO X 3	MACHINERY AND EQUIPMENT		113.97
			Department 43	22 - CONSTABLES - PCT 2 Total:	113.97
Department: 4323 - CON	STABLES - PCT 3				
TEXAS ASSOCIATION OF CO	242549/242549 2024	MEMBERSHIP DUES	DUES & SUBSCRIPTIONS	001-4323-3050	70.00
AMAZON.COM SALES, INC	16ML-JFFT-77RG	EXTERNAL HARD DRIVE	MACHINERY AND EQUIPMENT	001-4323-5310	334.03
AMAZON.COM SALES, INC	13Y7-1NYL-LCRT	OFFICE CHAIR X 2	OFFICE SUPPLIES	001-4323-3110	199.94
			Department 43	23 - CONSTABLES - PCT 3 Total:	603.97
Department: 4324 - CON	STABLES - PCT 4				
TEXAS JUSTICE COURT TRAIN		TRAINING	TRAINING	001-4324-4810	185.00
PRINTING SOLUTIONS	4663 POS	4663 POS 12/22/2023	OFFICE SUPPLIES	001-4324-3110	50.00
AMAZON.COM SALES, INC	1G4P-YLPF-NTP6	POSTAL SCALE	OFFICE SUPPLIES	001-4324-3110	55.07
AMAZON.COM SALES, INC	1Q19-3CQK-NXP9	OFFICE SUPPLIES	OFFICE SUPPLIES	001-4324-3110	79.37
AMAZON.COM SALES, INC	11G3-LL6K-T4CM	MOUSE/KEYBOARD	OFFICE SUPPLIES	001-4324-3110	49.98
AMAZON.COM SALES, INC	1103-1100-1400	WOOSE/KETBOAKD		24 - CONSTABLES - PCT 4 Total:	419.42
			Department 43	24 - CONSTABLES - PCT 4 Total.	413.42
Department: 6510 - NON					
CHARTER COMMUNICATIONS.		FY 23-24 Blanket PO	FAX & INTERNET	001-6510-4425	229.17
STEVEN LEWIS CRAIN	231203	FY 23-24 Steven Crain Financ	PROFESSIONAL SERVICES	001-6510-4110	880.00
CHARLES E. LAURENCE, M.D.	85371	Medical Director Monthly	PROFESSIONAL SERVICES	001-6510-4110	1,000.00
DOUCET & ASSOCIATES, INC	000000283	Blanket PO Doucet Services	PROFESSIONAL SERVICES	001-6510-4110	1,680.00
DOUCET & ASSOCIATES, INC	000000284	Blanket PO Doucet Services	PROFESSIONAL SERVICES	001-6510-4110	362.50
DOUCET & ASSOCIATES, INC	000000285	Blanket PO Doucet Services	PROFESSIONAL SERVICES	001-6510-4110	68.75
DOUCET & ASSOCIATES, INC	000000287	Blanket PO Doucet Services	PROFESSIONAL SERVICES	001-6510-4110	6,618.05
DOUCET & ASSOCIATES, INC	000000205	Blanket PO Doucet Services	PROFESSIONAL SERVICES	001-6510-4110	1,601.25
DOUCET & ASSOCIATES, INC	000000207	Blanket PO Doucet Services	PROFESSIONAL SERVICES	001-6510-4110	150.00
DOUCET & ASSOCIATES, INC	000000208	Blanket PO Doucet Services	PROFESSIONAL SERVICES	001-6510-4110	150.00
DOUCET & ASSOCIATES, INC	000000209	Blanket PO Doucet Services	PROFESSIONAL SERVICES	001-6510-4110	1,151.25
DOUCET & ASSOCIATES, INC	000000210	Blanket PO Doucet Services	PROFESSIONAL SERVICES	001-6510-4110	1,578.75
DOUCET & ASSOCIATES, INC	000000211	Blanket PO Doucet Services	PROFESSIONAL SERVICES	001-6510-4110	2,678.75
DOUCET & ASSOCIATES, INC	000000212	Blanket PO Doucet Services	PROFESSIONAL SERVICES	001-6510-4110	150.00
DOUCET & ASSOCIATES, INC	000000213	Blanket PO Doucet Services	PROFESSIONAL SERVICES	001-6510-4110	1,981.25
DOUCET & ASSOCIATES, INC	000000214	Blanket PO Doucet Services	PROFESSIONAL SERVICES	001-6510-4110	220.00
CITIBANK NA	3653676010-FC	FINANCE CHARGES	DUES & SUBSCRIPTIONS	001-6510-3050	71.95
DOUCET & ASSOCIATES, INC	000000236	Blanket PO Doucet Services	PROFESSIONAL SERVICES	001-6510-4110	2,416.25
CALDWELL COUNTY TAX ASS	1110325 2024	JUVENILE PROBATION LICEN	County Fleet-Tags-Titles	001-6510-4853	7.50
ENTERPRISE FM TRUST	588175A-010524	Monthly Maintenance	Lease-REPAIR & MAINTENAN	001-6510-4841	3,798.96
ENTERPRISE FM TRUST	588175A-010524	Monthly Lease	Vehicle Leases	001-6510-4851	66,033.71
STEVEN LEWIS CRAIN	240101	FY 23-24 Steven Crain Financ	PROFESSIONAL SERVICES	001-6510-4110	3,250.00
DOUCET & ASSOCIATES, INC	000000245	Blanket PO Doucet Services	PROFESSIONAL SERVICES	001-6510-4110	542.50
DOUCET & ASSOCIATES, INC	000000246	Blanket PO Doucet Services	PROFESSIONAL SERVICES	001-6510-4110	206.25
DOUCET & ASSOCIATES, INC	000000247	Blanket PO Doucet Services	PROFESSIONAL SERVICES	001-6510-4110	1,581.25
DOUCET & ASSOCIATES, INC	000000248	Blanket PO Doucet Services	PROFESSIONAL SERVICES	001-6510-4110	637.50
DOUCET & ASSOCIATES, INC	000000249	Blanket PO Doucet Services	PROFESSIONAL SERVICES	001-6510-4110	35.00
DOUCET & ASSOCIATES, INC	000000250	Blanket PO Doucet Services	PROFESSIONAL SERVICES	001-6510-4110	35.00
DOUCET & ASSOCIATES, INC	000000251	Blanket PO Doucet Services	PROFESSIONAL SERVICES	001-6510-4110	275.00
DOUCET & ASSOCIATES, INC	000000252	Blanket PO Doucet Services	PROFESSIONAL SERVICES	001-6510-4110	282.17
DOUCET & ASSOCIATES, INC	000000253	Blanket PO Doucet Services	PROFESSIONAL SERVICES	001-6510-4110	3,612.50
DOUCET & ASSOCIATES, INC	000000254	Blanket PO Doucet Services	PROFESSIONAL SERVICES	001-6510-4110	70.00
,					, 0.00

1/12/2024 9:53:19 AM Page 3 of 9

Expense Approval Register	Packet: APPKT13982 - AP 1/23/2024
---------------------------	-----------------------------------

=whereas whereas well-are.					,,
Vendor Name	Payable Number	Description (Item)	Account Name	Account Number	Amount
DOUCET & ASSOCIATES, INC	000000255	Blanket PO Doucet Services	PROFESSIONAL SERVICES	001-6510-4110	1,447.50
DOUCET & ASSOCIATES, INC	000000256	Blanket PO Doucet Services	PROFESSIONAL SERVICES	001-6510-4110	1,951.25
DOUCET & ASSOCIATES, INC	000000257	Blanket PO Doucet Services	PROFESSIONAL SERVICES	001-6510-4110	580.00
DOUCET & ASSOCIATES, INC	000000258	Blanket PO Doucet Services	PROFESSIONAL SERVICES	001-6510-4110	206.25
DOUCET & ASSOCIATES, INC	000000259	Blanket PO Doucet Services	PROFESSIONAL SERVICES	001-6510-4110	137.50
DOUCET & ASSOCIATES, INC	000000260	Blanket PO Doucet Services	PROFESSIONAL SERVICES	001-6510-4110	70.00
DOUCET & ASSOCIATES, INC	000000261	Blanket PO Doucet Services	PROFESSIONAL SERVICES	001-6510-4110	357.50
DOUCET & ASSOCIATES, INC	000000262	Blanket PO Doucet Services	PROFESSIONAL SERVICES	001-6510-4110	580.00
DOUCET & ASSOCIATES, INC	000000263	Blanket PO Doucet Services	PROFESSIONAL SERVICES	001-6510-4110	105.00
DOUCET & ASSOCIATES, INC	000000264	Blanket PO Doucet Services	PROFESSIONAL SERVICES	001-6510-4110	105.00
DOUCET & ASSOCIATES, INC	000000265	Blanket PO Doucet Services	PROFESSIONAL SERVICES	001-6510-4110	105.00
DOUCET & ASSOCIATES, INC	000000266	Blanket PO Doucet Services	PROFESSIONAL SERVICES	001-6510-4110	618.75
DOUCET & ASSOCIATES, INC	000000267	Blanket PO Doucet Services	PROFESSIONAL SERVICES	001-6510-4110	893.75
DOUCET & ASSOCIATES, INC	000000269	Blanket PO Doucet Services	PROFESSIONAL SERVICES	001-6510-4110	137.50
DOUCET & ASSOCIATES, INC	000000273	Blanket PO Doucet Services	PROFESSIONAL SERVICES	001-6510-4110	420.00
WORK QUEST, F/K/A TIBH IN	163010	ATI Shredding Service	PROFESSIONAL SERVICES	001-6510-4110	60.00
O'BANNON FUNERAL HOME	122123 Z. Banefield	Transport	AUTOPSY	001-6510-4123	800.00
FIRST NET BUILT WITH AT&T	287301244412X01032024	FirstNet Hot Spots	FAX & INTERNET	001-6510-4425	4,603.33
AMAZON.COM SALES, INC	1CMP-NQTF-TGKW	KEYBAORD CASE FOR IPAD	OFFICE SUPPLIES	001-6510-3110	119.99
DOUCET & ASSOCIATES, INC	000000215	Blanket PO Doucet Services	PROFESSIONAL SERVICES	001-6510-4110	520.00
DOUCET & ASSOCIATES, INC	000000216	Blanket PO Doucet Services	PROFESSIONAL SERVICES	001-6510-4110	497.50
DOUCET & ASSOCIATES, INC	000000217	Blanket PO Doucet Services	PROFESSIONAL SERVICES	001-6510-4110	632.50
DOUCET & ASSOCIATES, INC	000000218	Blanket PO Doucet Services	PROFESSIONAL SERVICES	001-6510-4110	737.50
DOUCET & ASSOCIATES, INC	000000219	Blanket PO Doucet Services	PROFESSIONAL SERVICES	001-6510-4110	150.00
DOUCET & ASSOCIATES, INC	00000220	Blanket PO Doucet Services	PROFESSIONAL SERVICES	001-6510-4110	150.00
DOUCET & ASSOCIATES, INC	00000221	Blanket PO Doucet Services	PROFESSIONAL SERVICES	001-6510-4110	185.00
DOUCET & ASSOCIATES, INC	000000222	Blanket PO Doucet Services	PROFESSIONAL SERVICES	001-6510-4110	150.00
DOUCET & ASSOCIATES, INC	000000223	Blanket PO Doucet Services	PROFESSIONAL SERVICES	001-6510-4110	360.00
ALLISON, BASS & MAGEE, LLP	2710	Invoice #2710	PROFESSIONAL SERVICES	001-6510-4110	3,538.40
,			Department 651	0 - NON-DEPARTMENTAL Total:	123,574.48
Department (CC20 BIIII	DING BAAINTENIANGE		•		·
Department: 6520 - BUIL	228578913-001	Coisson Lift/Trailor Tilt Dontal	REPAIRS & MAINTENANCE	001 6520 4510	752.62
UNITED RENTALS (NORTH A		Scissor Lift/Trailer Tilt Rental		001-6520-4510	
LOCKHART HARDWARE	50275/1	MAINTENANCE MATERIALS	REPAIRS & MAINTENANCE	001-6520-4510 001-6520-4510	16.35
LOCKHART HARDWARE	50278/1	MAINTENANCE MATERIALS  MAINTENANCE HARDWARE	REPAIRS & MAINTENANCE REPAIRS & MAINTENANCE		34.96
LOCKHART HARDWARE	50283/1 242853			001-6520-4510	1.10
ANGEL PEST CONTROL	2312-601661	TERMITE ANNUAL INSPECTI	LULING ANNEX REPAIRS & MAINTENANCE	001-6520-3510 001-6520-4510	250.00 27.85
SMITH SUPPLY CO LOCKHA		REPAIRS AND MAINTENANCE			
SCHMIDT FIRE & SAFETY CO. SCHMIDT FIRE & SAFETY CO.	25466 25467	FANNING STREET ANNEX FIRE PRECINCT 2 FIRE SAFETY		001-6520-3510 001-6520-3510	54.00
			LULING ANNEX		113.00
SCHMIDT FIRE & SAFETY CO.	25468	LULING ANNEX FIRE SAFETY	LULING ANNEX	001-6520-3510	20.00
LOCKHART HARDWARE	50176/1	MAINTENANCE MATERIALS	REPAIRS & MAINTENANCE	001-6520-4510	56.85
SMITH SUPPLY CO LOCKHA	2312-603087	LYTON SPRINGS	Lytton Springs Annex	001-6520-3660	241.40
LOCKHART HARDWARE	50202/1	REPAIRS AND MAINTENANC	REPAIRS & MAINTENANCE	001-6520-4510	34.98
LOCKHART HARDWARE	50205/1	LYTTON SPRINGS ANNEX	Lytton Springs Annex	001-6520-3660	42.52
LOCKHART HARDWARE	50214/1	LYTON SPRINGS ANNEX HAR	Lytton Springs Annex	001-6520-3660	22.99
LOCKHART HARDWARE	50226/1	LYTTON SPRINGS ANNEX HA	Lytton Springs Annex	001-6520-3660	3.59
LOCKHART HARDWARE	50229/1	LYTON SPRINGS ANNEX HAR	Lytton Springs Annex	001-6520-3660	13.24
LOCKHART HARDWARE	50231/1	LYTON SPRINGS ANNEX HAR	Lytton Springs Annex	001-6520-3660	31.81
SMITH SUPPLY CO LOCKHA					
LOCKHART HARDWARE	2312-604018	LYTTON SPRINGS ANNEX	Lytton Springs Annex	001-6520-3660	46.74
LOCKHART HARDWARE	50242/1	LYTON SPRINGS ANNEX HAR	Lytton Springs Annex	001-6520-3660	13.96
	50242/1 50243/1	LYTON SPRINGS ANNEX HAR MAINTENANCE MATERIALS	Lytton Springs Annex REPAIRS & MAINTENANCE	001-6520-3660 001-6520-4510	13.96 32.97
LOCKHART HARDWARE	50242/1	LYTON SPRINGS ANNEX HAR	Lytton Springs Annex REPAIRS & MAINTENANCE CALDWELL CO. COURTHOUSE	001-6520-3660 001-6520-4510 001-6520-5120	13.96 32.97 25.99
	50242/1 50243/1	LYTON SPRINGS ANNEX HAR MAINTENANCE MATERIALS	Lytton Springs Annex REPAIRS & MAINTENANCE CALDWELL CO. COURTHOUSE	001-6520-3660 001-6520-4510	13.96 32.97
	50242/1 50243/1 50244/1	LYTON SPRINGS ANNEX HAR MAINTENANCE MATERIALS	Lytton Springs Annex REPAIRS & MAINTENANCE CALDWELL CO. COURTHOUSE	001-6520-3660 001-6520-4510 001-6520-5120	13.96 32.97 25.99
LOCKHART HARDWARE	50242/1 50243/1 50244/1	LYTON SPRINGS ANNEX HAR MAINTENANCE MATERIALS	Lytton Springs Annex REPAIRS & MAINTENANCE CALDWELL CO. COURTHOUSE	001-6520-3660 001-6520-4510 001-6520-5120	13.96 32.97 25.99
LOCKHART HARDWARE  Department: 6550 - ELEC	50242/1 50243/1 50244/1 TIONS	LYTON SPRINGS ANNEX HAR MAINTENANCE MATERIALS COURTHOUSE MAINTENANCE	Lytton Springs Annex REPAIRS & MAINTENANCE CALDWELL CO. COURTHOUSE Department 6520 - E	001-6520-3660 001-6520-4510 001-6520-5120 BUILDING MAINTENANCE Total:	13.96 32.97 25.99 1,836.92
LOCKHART HARDWARE  Department: 6550 - ELEC CITIBANK NA	50242/1 50243/1 50244/1 TIONS CITBAN 01.10.2024	LYTON SPRINGS ANNEX HAR MAINTENANCE MATERIALS COURTHOUSE MAINTENANCE Election Center	Lytton Springs Annex REPAIRS & MAINTENANCE CALDWELL CO. COURTHOUSE Department 6520 - E	001-6520-3660 001-6520-4510 001-6520-5120 BUILDING MAINTENANCE Total: 001-6550-4810	13.96 32.97 25.99 <b>1,836.92</b> 796.00
LOCKHART HARDWARE  Department: 6550 - ELEC CITIBANK NA PRINTING SOLUTIONS	50242/1 50243/1 50244/1 TIONS CITBAN 01.10.2024 4363 POS	LYTON SPRINGS ANNEX HAR MAINTENANCE MATERIALS COURTHOUSE MAINTENANCE  Election Center 50 COPIES OF JUDGES HAND	Lytton Springs Annex REPAIRS & MAINTENANCE CALDWELL CO. COURTHOUSE Department 6520 - E  TRAINING ADVERTISING AND LEGAL N	001-6520-3660 001-6520-4510 001-6520-5120 <b>BUILDING MAINTENANCE Total:</b> 001-6550-4810 001-6550-4310	13.96 32.97 25.99 <b>1,836.92</b> 796.00 268.50
Department: 6550 - ELEC CITIBANK NA PRINTING SOLUTIONS LOCKHART POST REGISTER	50242/1 50243/1 50244/1 TIONS CITBAN 01.10.2024 4363 POS 00096124 00096189	LYTON SPRINGS ANNEX HAR MAINTENANCE MATERIALS COURTHOUSE MAINTENANCE  Election Center 50 COPIES OF JUDGES HAND Tabulation Equipment	Lytton Springs Annex REPAIRS & MAINTENANCE CALDWELL CO. COURTHOUSE Department 6520 - E  TRAINING ADVERTISING AND LEGAL N ADVERTISING AND LEGAL N ADVERTISING AND LEGAL N	001-6520-3660 001-6520-4510 001-6520-5120 — <b>BUILDING MAINTENANCE Total:</b> 001-6550-4810 001-6550-4310 001-6550-4310	13.96 32.97 25.99 <b>1,836.92</b> 796.00 268.50 56.88
Department: 6550 - ELECTORY CITIBANK NA PRINTING SOLUTIONS LOCKHART POST REGISTER LOCKHART POST REGISTER	50242/1 50243/1 50244/1 TIONS CITBAN 01.10.2024 4363 POS 00096124 00096189	LYTON SPRINGS ANNEX HAR MAINTENANCE MATERIALS COURTHOUSE MAINTENANCE  Election Center 50 COPIES OF JUDGES HAND Tabulation Equipment Notice of Election	Lytton Springs Annex REPAIRS & MAINTENANCE CALDWELL CO. COURTHOUSE Department 6520 - E  TRAINING ADVERTISING AND LEGAL N ADVERTISING AND LEGAL N ADVERTISING AND LEGAL N	001-6520-3660 001-6520-4510 001-6520-5120 — SUILDING MAINTENANCE Total: 001-6550-4810 001-6550-4310 001-6550-4310 001-6550-4310	13.96 32.97 25.99 <b>1,836.92</b> 796.00 268.50 56.88 1,806.00

1/12/2024 9:53:19 AM Page 4 of 9

Expense Approval Register				Packet: APPKT13982 -	AP 1/23/2024
Vendor Name	Payable Number	Description (Item)	Account Name	Account Number	Amount
MAYRA ORTIZ-CALDERON	071144	FUEL FOR ELECTIONS VEHICLE	TRANSPORTATION	001-6550-4260	29.00
AMG PRINTING & MAILING, L	. 118463	Voter Certificates	OFFICE SUPPLIES	001-6550-3110	1,265.28
PRINTING SOLUTIONS	4042 POS	VOTER REGISTRATION POST	ADVERTISING AND LEGAL N	001-6550-4310	169.50
			Depart	tment 6550 - ELECTIONS Total:	4,611.57
Department: 6560 - CON	MISSIONERS COURT				
CARD SERVICE CENTER	109754	TRAINING	TRAINING	001-6560-4810	160.45
LEXISNEXIS RISK DATA MAN	1623451-20231231	DEC 2023	DUES & SUBSCRIPTIONS	001-6560-3050	50.00
			Department 6560 - 0	COMMISSIONERS COURT Total:	210.45
Department: 6590 - PUR	CHASING				
CITIBANK NA	02305373363000624588232	EXPRESS SHIPPING	POSTAGE	001-6590-3120	28.75
			Departmo	ent 6590 - PURCHASING Total:	28.75
Department: 6610 - IT-TI	ECHNOLOGY				
DELL MARKETING L.P.	10722086877	FY 23-24 Office 365 Renewal	COMPUTER SUPPORT	001-6610-4185	54,295.00
RingCentral, Inc	CD_000722552	Blanket PO FY 23-24 RingCen	MACHINERY AND EQUIPMENT	001-6610-5310	4,812.67
			Department	6610 - IT-TECHNOLOGY Total:	59,107.67
Department: 6630 - GRA	NT WRITING/ADMIN				
PRINTING SOLUTIONS	4542 POS	BUS CARDS - GRANTS	OFFICE SUPPLIES	001-6630-3110	72.60
CARD SERVICE CENTER	2805476607	FERAL HOG DOMAIN RENEW	DUES & SUBSCRIPTIONS	001-6630-3050	52.16
CARD SERVICE CENTER	2839340759	FERAL HOG WEBSITE RENEW		001-6630-3050	203.88
AMAZON.COM SALES, INC	14JW-QJGP-D1WH	OFFICE SUPPLIES	OFFICE SUPPLIES	001-6630-3110	284.03
			Department 6630 - 0	GRANT WRITING/ADMIN Total:	612.67
Department: 6650 - EME	RG MGNT / HOMELAND SEC				
CARD SERVICE CENTER	676439	OUTDOOR CAP PATCH X 25	Awards to Responders	001-6650-4840	497.95
VERIZON WIRELESS	9952001974	Verizon Nov Election	TELEPHONE	001-6650-4420	931.73
JOHNNY & SON'S, LLC	21708	Repairs 2022 Chev Silverado	REPAIRS & MAINTENANCE	001-6650-4510	2,143.80
			Department 6650 - EMERG	MGNT / HOMELAND SEC Total:	3,573.48
Department: 7600 - ANII	MAL CONTROL				
CITY OF LOCKHART	ASL 24-004	Animal Shelter Lease	ANIMAL CONTROL EXPENSES	001-7600-4114	2,024.67
CITY OF LOCKHART	ASV 24-Q1	Animal Shelter Lease	ANIMAL CONTROL EXPENSES	001-7600-4114	48,486.36
			Department	7600 - ANIMAL CONTROL Total:	50,511.03
Department: 7610 - SAN					
LOCKHART POST REGISTER	00096529	REPLAT ROLLING HILLS	ADVERTISING AND LEGAL N	_	44.88
			Department 7610 - SA	NITATION DEPARTMENT Total:	44.88
Department: 7620 - COU		o: 6. II . 5.46.6		004 7500 4000	22.455.55
CITY OF LOCKHART	010124	City of Lockhart EMS Services	LOCKHART EMS	001-7620-4330	29,166.66
LEGENDS TRI-COUNTY FUNE CITY OF LULING EMS		Indigent Cremation	INDIGENT FUNERAL LULING EMS	001-7620-4320 001-7620-4340	816.00 9,000.00
CITY OF LOLING EIVIS	010424	Luling EMS		7620 - COUNTY WELFARE Total:	38,982.66
			•	_	
			FU	und 001 - GENERAL FUND Total:	338,564.10
Fund: 002 - UNIT ROAD FUND					
Department : 1101 - ADN		Diameter DO EV 22, 24	CICNIC	002 1101 2101	1 440 00
PATHMARK TRAFFIC PROD DEWITT POTH & SON	18707 741399-0	Blanket PO FY 23-24 UNIT RD OFFICE SUPPLIES	SIGNS	002-1101-3181	1,449.00
PETROLEUM TRADERS CORP		Blanket PO FY 23-24	OPERATING SUPPLIES FUEL	002-1101-3130 002-1101-3163	230.72 8,617.18
CINTAS CORPORATION #86	4179247232	Unit Road Uniforms	UNIFORMS	002-1101-3103	286.01
CINTAS CORPORATION #86	4179247196	Unit Road Uniforms	UNIFORMS	002-1101-3140	200.17
CINTAS CORPORATION #86	4179247413	Unit Road Uniforms	UNIFORMS	002-1101-3140	275.08
COLORADO MATERIALS, LTD.	382058	Blanket PO FY 23-24	AGGREGATE / GRAVEL	002-1101-3153	48,859.96
JOHN DEERE FINANCIAL	2401-065246	UNIT RD OPERATIONS	OPERATING SUPPLIES	002-1101-3130	192.83
LOCKHART HARDWARE	50361/1	UNIT RD ADMIN OPERATIONS	OPERATING SUPPLIES	002-1101-3130	96.00
MARTINDALE GUADALUPE G	67270	UNIT RD ADMIN - OPERATIO	OPERATING SUPPLIES	002-1101-3130	499.00
TXTAG	100069454176	UNIT RD ADMIN - TOLL	OPERATING SUPPLIES	002-1101-3130	152.40
TXTAG	100069663708	UNIT RD - ADMIN OPERATIO	OPERATING SUPPLIES	002-1101-3130	79.22
Harris County Rentals, LLC	28710-6	4yd Bucket	Kinder Morgan Equipment D		11,850.00
Harris County Rentals, LLC	28710-6	Travis Co Heavy Equip Tax	Kinder Morgan Equipment D		397.46
Harris County Rentals, LLC	28710-6	Sany SW405K	Kinder Morgan Equipment D		175,709.75
ERGON ASPHALT AND EMULS	9403091902	Seal Coating	SEAL COATING	002-1101-4630	16,102.38

1/12/2024 9:53:19 AM Page 5 of 9

Expense Approval Register Packet: APPKT13982 - AP 1/23/2024					
Vendor Name	Payable Number	Description (Item)	Account Name	Account Number	Amount
ERGON ASPHALT AND EMULS	9403094049	Seal Coating	SEAL COATING	002-1101-4630	100.00
TXTAG	790027311222	TOLL	OPERATING SUPPLIES	002-1101-3130	2.30
ERGON ASPHALT AND EMULS	9403095602	Seal Coating	SEAL COATING	002-1101-4630	150.00
ERGON ASPHALT AND EMULS		Seal Coating	SEAL COATING	002-1101-4630	15,670.31
ERGON ASPHALT AND EMULS		Seal Coating	SEAL COATING	002-1101-4630	4,723.53
ERGON ASPHALT AND EMULS		Seal Coating	SEAL COATING	002-1101-4630	15,846.85
GRAINGER	991305907	UNIT RD OPERATIONS	OPERATING SUPPLIES	002-1101-3130	95.85
SUPERIOR DISPOSAL, LLC	64271	30 Yd. Dumpster Pull/Return	RENTALS	002-1101-4610	581.00
TUFF MATE INC.	194886	OPERATION UNIT	OPERATING SUPPLIES	002-1101-3130	292.80
HANSON EQUIPMENT	302516	UNIT RD OPERATIONS	OPERATING SUPPLIES	002-1101-3130	116.53
SOUTHERN TIRE MART, LLC	4650176810	TIRES - FLAT REPAIR	TIRES	002-1101-3190	337.20
BRAUNTEX MATERIALS, INC.	153612	Blanket PO FY 23-24	FLEX BASE MATERIALS	002-1101-3143	24,418.60
CINTAS CORPORATION #86	4178531703	Unit Road Uniforms	UNIFORMS	002-1101-3140	286.01
CINTAS CORPORATION #86	4178531720	Unit Road Uniforms	UNIFORMS	002-1101-3140	275.08
CINTAS CORPORATION #86	4178531758	Unit Road Uniforms	UNIFORMS	002-1101-3140	200.17
CINTAS FAS LOCKBOX 636525	5190684405	RENTALS	RENTALS	002-1101-4610	169.01
HOFMANN'S SUPPLY	CR12230060	UNIT ROAD RENTAL	RENTALS	002-1101-4610	127.33
			Department	1101 - ADMINISTRATION Total:	328,389.73
Department: 1102 - VEH	ICLE MAINTENANCE				
SEAN MATTHEW MANN	16833	UNIT RD VEH SUPPLIES	SUPPLIES & SMALL TOOLS	002-1102-3136	275.52
E & R SUPPLY CO., INC	230252	REPAIR AND MAINT	REPAIRS & MAINTENANCE	002-1102-4510	322.12
E & R SUPPLY CO., INC	230253	REPAIR AND MAINT	REPAIRS & MAINTENANCE	002-1102-4510	218.52
RDO EQUIPMENT CO.	P0520925	Work Order Deposit	REPAIRS & MAINTENANCE	002-1102-4510	1,500.00
ASSOCIATED SUPPLY COMP	PSO466231-1	REPAIRS AND MAINTENANCE	REPAIRS & MAINTENANCE	002-1102-4510	156.65
SEAN MATTHEW MANN	167935	REPAIR AND MAINT	REPAIRS & MAINTENANCE	002-1102-4510	88.56
DOGGETT FREIGHTLINER OF	X112039055 01	MAINTENANCE HARDWARE	REPAIRS & MAINTENANCE	002-1102-4510	165.60
SEAN MATTHEW MANN	167969	UNIT RD VEH SUPPLIES	SUPPLIES & SMALL TOOLS	002-1102-3136	24.50
ASSOCIATED SUPPLY COMP	SWO340614-1	Service Call on Roller (R3) - Id	. REPAIRS & MAINTENANCE	002-1102-4510	1,179.38
			Department 110	2 - VEHICLE MAINTENANCE Total:	3,930.85
Department: 1103 - FLEE	T MAINTENANCE				
LOCKHART MOTOR CO.,INC.	102255	OPERATING SUPPLIES	OPERATING SUPPLIES	002-1103-3135	128.78
SEAN MATTHEW MANN	168187	DARE 1 3 2024 FLEET MAINT	OPERATING SUPPLIES	002-1103-3135	187.32
ALLDATA	101648709-2024	Subscription Renewal 03-06	OPERATING SUPPLIES	002-1103-3135	1,500.00
SEAN MATTHEW MANN	168230	168230 FLEET MAINT OPERA	OPERATING SUPPLIES	002-1103-3135	44.85
CINTAS CORPORATION #86	4179247008	Fleet Uniforms	UNIFORMS	002-1103-3140	67.89
CINTAS CORPORATION #86	4177756001	Fleet Uniforms	UNIFORMS	002-1103-3140	74.45
XL PARTS, LLC	0416DK5511	OPERATING HARDWARE	OPERATING SUPPLIES	002-1103-3135	60.21
SEAN MATTHEW MANN	168010	FLEET OPERATIONS	OPERATING SUPPLIES	002-1103-3135	152.25
SEAN MATTHEW MANN	168024	FLEET OPERATIONS	OPERATING SUPPLIES	002-1103-3135	48.99
CINTAS CORPORATION #86	4178531478	Fleet Uniforms	UNIFORMS	002-1103-3140	67.89
			Department 11	.03 - FLEET MAINTENANCE Total:	2,332.63
			Fu	nd 002 - UNIT ROAD FUND Total:	334,653.21
Fund: 005 - LAW LIBRARY FUN					
Department : 1000 - DEPA		Law Library	OTHER CARITAL CUTLAY	005 1000 5010	440.00
RELX INC. DBA LEXISNEXIS	3094873227	Law Library	OTHER CAPITAL OUTLAY	005-1000-5910	449.00
			Department 1000	) - DEPARTMENTS - Header Total:	449.00
			Fund	1 005 - LAW LIBRARY FUND Total:	449.00
Fund: 010 - GRANT FUND - GE					
Department : 3200 - DIST			050 040 544 4	040 0000 4050	0.654.55
LISA MICHELLE TANNER	0038	Legal Services - Haynes Case	CES CAPITAL MURDER TRIAL	_	2,004.66
			Department 3	3200 - DISTRICT ATTORNEY Total:	2,004.66
Department: 4323 - CON	STABLES - PCT 3				
WILLIAM CHARLES GRAVES	01032024	TOBACCO MINOR STING WILL.	. Operating Exp-PCT 3	010-4323-4515	100.00
			Department 4	4323 - CONSTABLES - PCT 3 Total:	100.00
				_	

1/12/2024 9:53:19 AM Page 6 of 9

2,104.66

Fund 010 - GRANT FUND - GENERAL Total:

Expense Approval Register Packet: APPKT13982 - AP 1/23/2024

Vendor Name Payable Number Description (Item) Account Name Account Number Amount

**Fund: 020 - EMERGENCY SHELTER** 

Department: 1010 - EMERGENCY SHELTER

LANGFORD COMMUNITY M... 5490 GLO-MIT Contract 22-085-02... CDBG-MIT-ADMIN-LANGFORD 020-1010-5124 3,619.34

Department 1010 - EMERGENCY SHELTER Total: 3,619.34

Fund 020 - EMERGENCY SHELTER Total: 3,619.34

Grand Total: 679,390.31

1/12/2024 9:53:19 AM Page 7 of 9

### **Fund Summary**

Fund		<b>Expense Amount</b>
001 - GENERAL FUND		338,564.10
002 - UNIT ROAD FUND		334,653.21
005 - LAW LIBRARY FUND		449.00
010 - GRANT FUND - GENERAL		2,104.66
020 - EMERGENCY SHELTER		3,619.34
	<b>Grand Total:</b>	679,390.31

### **Account Summary**

Account Summary				
Account Number	Account Name	Expense Amount		
001-1000-0140	<b>REFUNDS &amp; DISCOUNTS</b>	496.00		
001-2120-3110	OFFICE SUPPLIES	108.00		
001-2130-5310	MACHINERY AND EQUI	269.98		
001-2140-4260	TRANSPORTATION	271.17		
001-2150-3110	OFFICE SUPPLIES	41.20		
001-2150-4810	TRAINING	300.00		
001-2730	DUE TO State-Failure to	1,356.00		
001-3200-3050	<b>DUES &amp; SUBSCRIPTIONS</b>	310.00		
001-3200-3110	OFFICE SUPPLIES	526.50		
001-3200-4510	REPAIRS & MAINTENAN	840.00		
001-3200-4810	TRAINING	375.00		
001-3220-3110	OFFICE SUPPLIES	500.23		
001-3230-3110	OFFICE SUPPLIES	84.00		
001-3230-4011	ADMINISTRATIVE EXPE	250.00		
001-3230-4080	ADULT - ATTY LITIGATIO	15.00		
001-3230-4160	ADULT - INDIGENT ATTO	8,942.25		
001-3240-3110	OFFICE SUPPLIES	52.90		
001-3240-4080	ADULT - ATTY LITIGATIO	56.76		
001-3240-4160	ADULT - INDIGENT ATTO	5,818.24		
001-3253-4810	TRAINING	50.00		
001-3254-3120	POSTAGE	198.00		
001-3254-4260	TRANSPORTATION	44.67		
001-4000-0410	DISTRICT CLERK FEES	1,064.00		
001-4300-3130	OPERATING SUPPLIES	296.34		
001-4300-4510	REPAIRS & MAINTENAN	553.64		
001-4300-4610	RENTALS	207.45		
001-4300-4810	TRAINING	617.43		
001-4310-3100	FOOD SUPPLIES	26,169.75		
001-4310-3130	OPERATING SUPPLIES	3,815.97		
001-4310-4135	EMPLOYEE PHYSICALS	350.00		
001-4310-4510	REPAIRS & MAINTENAN	351.70		
001-4322-5310	MACHINERY AND EQUI	113.97		
001-4323-3050	<b>DUES &amp; SUBSCRIPTIONS</b>	70.00		
001-4323-3110	OFFICE SUPPLIES	199.94		
001-4323-5310	MACHINERY AND EQUI	334.03		
001-4324-3110	OFFICE SUPPLIES	234.42		
001-4324-4810	TRAINING	185.00		
001-6510-3050	<b>DUES &amp; SUBSCRIPTIONS</b>	71.95		
001-6510-3110	OFFICE SUPPLIES	119.99		
001-6510-4110	PROFESSIONAL SERVICES	47,909.87		
001-6510-4123	AUTOPSY	800.00		
001-6510-4425	FAX & INTERNET	4,832.50		
001-6510-4841	Lease-REPAIR & MAINT	3,798.96		
001-6510-4851	Vehicle Leases	66,033.71		
001-6510-4853	County Fleet-Tags-Titles	7.50		
001-6520-3510	LULING ANNEX	437.00		
001-6520-3660	Lytton Springs Annex	416.25		
001-6520-4510	REPAIRS & MAINTENAN	957.68		
001-6520-5120	CALDWELL CO. COURTH	25.99		
001-6550-3110	OFFICE SUPPLIES	1,265.28		

1/12/2024 9:53:19 AM Page 8 of 9

Expense Approval Register Packet: APPKT13982 - AP 1/23/2024

### **Account Summary**

Account Number	Account Name	Expense Amount
001-6550-4260	TRANSPORTATION	29.00
001-6550-4310	ADVERTISING AND LEGA	2,300.88
001-6550-4510	REPAIRS & MAINTENAN	70.41
001-6550-4610	RENTALS	150.00
001-6550-4810	TRAINING	796.00
001-6560-3050	DUES & SUBSCRIPTIONS	50.00
001-6560-4810	TRAINING	160.45
001-6590-3120	POSTAGE	28.75
001-6610-4185	COMPUTER SUPPORT	54,295.00
001-6610-5310	MACHINERY AND EQUI	4,812.67
001-6630-3050	DUES & SUBSCRIPTIONS	256.04
001-6630-3110	OFFICE SUPPLIES	356.63
001-6650-4420	TELEPHONE	931.73
001-6650-4510	REPAIRS & MAINTENAN	2,143.80
001-6650-4840	Awards to Responders	497.95
001-7600-4114	ANIMAL CONTROL EXPE	50,511.03
001-7610-4310	ADVERTISING AND LEGA	44.88
001-7620-4320	INDIGENT FUNERAL	816.00
001-7620-4330	LOCKHART EMS	29,166.66
001-7620-4340	LULING EMS	9,000.00
002-1101-3130	OPERATING SUPPLIES	1,757.65
002-1101-3139	Kinder Morgan Equipme	187,957.21
002-1101-3140	UNIFORMS	1,522.52
002-1101-3143	FLEX BASE MATERIALS	24,418.60
002-1101-3153	AGGREGATE / GRAVEL	48,859.96
002-1101-3163	FUEL	8,617.18
002-1101-3181	SIGNS	1,449.00
002-1101-3190	TIRES	337.20
002-1101-4610	RENTALS	877.34
002-1101-4630	SEAL COATING	52,593.07
002-1102-3136	SUPPLIES & SMALL TOOLS	300.02
002-1102-4510	REPAIRS & MAINTENAN	3,630.83
002-1103-3135	OPERATING SUPPLIES	2,122.40
002-1103-3140	UNIFORMS	210.23
005-1000-5910	OTHER CAPITAL OUTLAY	449.00
010-3200-4959	CES CAPITAL MURDER TR	2,004.66
010-4323-4515	Operating Exp-PCT 3	100.00
020-1010-5124	CDBG-MIT-ADMIN-LANG	3,619.34
	Grand Total:	679,390.31

### **Project Account Summary**

Project Account Key		Expense Amount
**None**		679,390.31
	Grand Total:	679,390.31

1/12/2024 9:53:19 AM Page 9 of 9



**ALECAL** 

### Caldwell County, TX

**Payment Register** APPKT13982 - AP 1/23/2024

01 - Vendor Set 01

**Total Vendor Amount** 

3,538.40

2022 AP BNK - POOLED CASH-OPERATION-2022 Rank.

**Vendor Number Vendor Name** 

**Total Vendor Amount** ALEXANDER LEE CALHOUN 1,705.00

**Payment Date Payment Amount Payment Type Payment Number** 

Check

01/12/2024 1,705.00 **Payable Number** Description **Payable Date Due Date** Discount Amount Payable Amount

21-243/20-295 CAUSE 21-241/20-295 01/08/2024 01/23/2024 0.00 1,705.00

**Vendor Name** Vendor Number

ALLDATA 1.500.00 **ALLDAT Payment Number Payment Date Payment Amount** 

**Payment Type** Check

01/12/2024 1,500.00 **Payable Number** Description Payable Date **Due Date** Discount Amount Payable Amount

101648709-2024 Subscription Renewal for 03-06-24 thru 03-06-25 01/04/2024 01/23/2024 0.00 1,500.00

**Vendor Name Vendor Number Total Vendor Amount** 

**ALLBAS** ALLISON, BASS & MAGEE, LLP

**Payment Type Payment Number Payment Date Payment Amount** 01/12/2024 3,538.40

**Payable Number** Payable Date Discount Amount Payable Amount Description **Due Date** 

Legal Services 130 Environmental Park 07/27/2018 01/23/2024 0.00 3,538.40 2710

**Vendor Number** Vendor Name **Total Vendor Amount** 

**AMACOM** AMAZON.COM SALES, INC 1,706.94

**Payment Type Payment Number Payment Date Payment Amount** 01/12/2024 1.706.94 Check Pavable Number Description Pavable Date Due Date Discount Amount Payable Amount

i a jabic italiibei	Description:	. ayabic batc	Duc Dutc	Discount / linount	. ayabic / iiii baiic	
11G3-LL6K-T4CM	MOUSE/KEYBOARD	12/31/2023	01/23/2024	0.00	49.98	
13Y7-1NYL-LCRT	OFFICE CHAIR X 2	12/17/2023	01/23/2024	0.00	199.94	
14JW-QJGP-D1WH	OFFICE SUPPLIES	12/19/2023	01/23/2024	0.00	284.03	
161W-W79D-9DYP	KEYBOARD/MOUSE & SCANNER	12/28/2023	01/23/2024	0.00	269.98	
16ML-JFFT-77RG	EXTERNAL HARD DRIVE	11/10/2023	01/23/2024	0.00	334.03	
17RL-PMFF-FTTQ	TWO WAY RADIO X 3	12/16/2023	01/23/2024	0.00	113.97	
1CMP-NQTF-TGKW	KEYBAORD CASE FOR IPAD	12/26/2023	01/23/2024	0.00	119.99	
<u>1F7W-CFLG-T177</u>	SMART LOCK FOR FRONT DOOR	12/31/2023	01/23/2024	0.00	127.38	
1G4P-YLPF-NTP6	POSTAL SCALE	12/26/2023	01/23/2024	0.00	55.07	
1Q19-3CQK-NXP9	OFFICE SUPPLIES	12/26/2023	01/23/2024	0.00	79.37	
1QJT-N6YP-KMTD	AIR PURIFIER FILTER	12/24/2023	01/23/2024	0.00	73.20	

Vendor Number **Total Vendor Amount** Vendor Name

AMG PRINTING & MAILING, LLC 1,265.28 **AMGPRI** 

**Payment Type Payment Number Payment Date Payment Amount** 

01/12/2024 Check 1,265.28

**Payable Number** Description **Payable Date Due Date** Discount Amount Payable Amount

2023 MASS MAILOUT 12/18/2023 118463 01/23/2023 0.00 1,265.28

**Vendor Number Vendor Name Total Vendor Amount** 

**ANDTIT ANDREA TITUS** 1,200.00

**Payment Type Payment Number Payment Date Payment Amount** 

01/12/2024 Check 1,200.00 **Payable Number** Description **Payable Date Due Date** Discount Amount Payable Amount

21-164 21-164 12/04/2023 01/23/2024 0.00 1,200.00

1/12/2024 9:47:54 AM Page 1 of 19

**Vendor Number Vendor Name ANGPES** 

ANGEL PEST CONTROL

**Total Vendor Amount** 250.00

**Total Vendor Amount** 

**Payment Type Payment Number Payment Date Payment Amount** 

01/12/2024 Check 250.00 **Payable Number** Description **Payable Date Due Date** Discount Amount Payable Amount

242853 ANNUAL TERMITE INSPECTION 12/14/2023 01/23/2024 0.00 250.00

Vendor Number Vendor Name

**ASCO** ASSOCIATED SUPPLY COMPANY, INC 1.336.03

> **Payment Date Payment Amount**

> > 0.00

**Payment Type Payment Number** 

Check

01/12/2024 1.336.03 **Payable Number** Description **Payable Date Due Date** Discount Amount Payable Amount PSO466231-1 REPAIRS AND MAINTENANCE 12/21/2023 01/23/2024 0.00 156.65

SWO340614-1 Service Call On Roller (R3) - Idle Issues 12/27/2023 01/23/2024

1,179.38 **Total Vendor Amount** 

615.00

615.00

404.43

**Total Vendor Amount** 

**Vendor Number Vendor Name BARROB** BARBARA J. ROBIRDS

**Payment Type Payment Number Payment Date Payment Amount** Check 01/12/2024

**Payable Number Payable Date Due Date** Discount Amount Payable Amount Description

REFUND/REIMBURSEMENT 01/03/2024 01/23/2024 0.00 615.00 81561368

**Vendor Number Vendor Name** 

840-57800400-1-7656228-1 STAMPS

**BEST WESTERN - GOLIAD TX** 404.43 **BWGOLI** 

**Payment Type Payment Number Payment Date Payment Amount** 

01/12/2024 Check

**Payable Number** Description **Payable Date Due Date** Discount Amount Payable Amount

SAFVIC TRAINING 2/4-7/2024 01/08/2024 01/23/2024 0.00 404.43 63491

**Total Vendor Amount Vendor Number** Vendor Name **BRAMAT** BRAUNTEX MATERIALS, INC. 24.418.60

**Payment Date Payment Type Payment Number Payment Amount** 

01/12/2024 24.418.60 Check

**Payable Number** Description **Payable Date Due Date** Discount Amount Payable Amount

Brauntex Acct # 1600 12/28/2023 01/23/2024 0.00 24,418.60 153612

**Vendor Number Vendor Name Total Vendor Amount** 

**CALTAX** CALDWELL COUNTY TAX ASSESSOR 7.50

**Payment Date Payment Type Payment Number Payment Amount** 

01/12/2024 Check 7.50 **Payable Number** Description **Payable Date Due Date** Discount Amount Payable Amount

1110325 2024 JUVENILE PROBATION LICENSE 01/04/2024 01/23/2024 0.00 7.50

**Vendor Number Vendor Name Total Vendor Amount** 

**CARSER** CARD SERVICE CENTER 1,181.44

**Payment Number Payment Date Payment Amount Payment Type** 01/12/2024 Check 1,181.44 **Payable Number** Description Payable Date **Due Date** Discount Amount Payable Amount

109754 TRAINING 12/15/2023 01/23/2024 0.00 160.45 2805476607 FERAL HOG DOMAIN RENEWAL 2023-2024 12/13/2023 01/23/2024 0.00 52.16 FERAL HOG WEBSITE RENEWAL 2023-2024 12/13/2023 0.00 203.88 2839340759 01/23/2024 NORTH TECH INC DBA RINGLONE 69.00 4AA0CFAD-0004 12/18/2023 01/23/2024 0.00 **OUTDOOR CAP PATCH X 25** 12/13/2023 0.00 497.95 676439 01/23/2024 840-57800400-1-7656215-1 STAMPS 01/04/2024 01/23/2024 0.00 132.00

01/04/2024

01/23/2024

0.00

Page 2 of 19 1/12/2024 9:47:54 AM

66.00

**Vendor Number Vendor Name** 

CHALAU CHARLES E. LAURENCE, M.D. **Total Vendor Amount** 1,000.00

**Payment Type Payment Number** 

**Payment Date Payment Amount** 01/12/2024 1,000.00

Check

**Payable Number** Description

85371 January 2024 Medical Advisor

Blanket PO FY 23-24 Cintas

**Election Center Training** 

**Payable Date Due Date** Discount Amount Payable Amount 01/01/2024 01/23/2024 0.00 1.000.00

Vendor Number Vendor Name

**SPEBUS** CHARTER COMMUNICATIONS HOLDINGS, LLC **Total Vendor Amount** 229 17 **Payment Amount** 

**Payment Type Payment Number** 

Check

01/12/2024 229.17

**Payment Date** 

**Payable Number** Description **Payable Date Due Date** Discount Amount Payable Amount 184512001 Scott Annex 01/01/2024 01/23/2024 0.00 229.17

**Vendor Number Vendor Name** 

**CINTAS CINTAS CORPORATION #86**  **Total Vendor Amount** 1.732.75

**Payment Type Payment Number Payment Date Payment Amount** Check 01/12/2024 1.732.75 **Due Date Payable Number** Description **Payable Date** Discount Amount Payable Amount 12/21/2023 Blanket PO FY 23-24 Cintas 01/23/2024 0.00 74.45 4177756001 12/29/2023 0.00 67.89 4178531478 Blanket PO FY 23-24 Cintas 01/23/2024 4178531703 Blanket PO FY 23-24 Cintas 12/29/2023 01/23/2024 0.00 286.01 Blanket PO FY 23-24 Cintas 12/29/2023 01/23/2024 0.00 275.08 4178531720 Blanket PO FY 23-24 Cintas 12/29/2023 0.00 4178531758 01/23/2024 200.17 4179247008 Blanket PO FY 23-24 Cintas 01/05/2024 01/23/2024 0.00 67.89 4179247196 Blanket PO FY 23-24 Cintas 01/05/2024 01/23/2024 0.00 200.17 4179247232 Blanket PO FY 23-24 Cintas 01/05/2023 01/23/2024 0.00 286.01

01/05/2024

12/28/2023

01/03/2024

10/24/2023

12/20/2023

12/15/2023

01/10/2024

01/23/2024

01/23/2024

**Vendor Number** Vendor Name

4179247413

CINTAS FAS LOCKBOX 636525 **CINFIR** 

**Total Vendor Amount** 169 01

275.08

**Payment Amount** 

**Payment Amount** 

**Payment Type Payment Number** 

Check

01/12/2024 169.01

**Payable Number** Description 5190684405 **RENTALS** 

**Payable Date Due Date** Discount Amount Payable Amount 12/29/2023 01/23/2024 169.01 0.00

**Vendor Number Vendor Name CITBAN** CITIBANK NA

**Total Vendor Amount** 2.118.70

2,118.70

**Payment Type Payment Number Payment Date** 01/12/2024 Payable Date Due Date

**Payable Number** Description 02305373363000624588232 EXPRESS SHIPPING 3653676010-FC **FINANCE CHARGES** 3991196637 Abacus License DA 55429503354717675450697 FOOD HANDLERS COURSE 55432863349208487406805 JUVINILE LAW CONFERENCE

Discount Amount Payable Amount 01/23/2024 0.00 28.75 01/23/2024 0.00 71.95 01/23/2024 0.00 840.00 01/23/2024 0.00 7.00 01/23/2024 0.00 375.00

0.00

**Payment Date** 

0.00

**Payment Date** 

**Vendor Number Vendor Name** CITLOC CITY OF LOCKHART

Check

CITBAN 01.10.2024

**Total Vendor Amount** 79,677.69

796.00

**Payment Amount** 

**Payment Type Payment Number** 

> 01/12/2024 29,166.66 Discount Amount Payable Amount

**Payable Number** Description 010124 January 2024 EMS Billing

**Payable Date Due Date** 01/01/2024 01/23/2024 0.00 29,166.66

Check **Payable Number** Description

01/12/2024 2,024.67 Pavable Date **Due Date** Discount Amount Pavable Amount 01/01/2024 01/23/2024 0.00 2,024.67

ASL 24-004 Lease Payment #148 January 2024 Check

01/12/2024 48.486.36

**Payable Number** Description **ASV 24-Q1** Oct-Dec 2023 Dogs & Cats **Payable Date Due Date** Discount Amount Payable Amount 01/01/2024 01/23/2024 0.00 48,486.36

Page 3 of 19 1/12/2024 9:47:54 AM

**Vendor Number Vendor Name Total Vendor Amount** 

9,000.00

**Total Vendor Amount** 

CITLUL CITY OF LULING EMS **Payment Type Payment Number** 

**Vendor Name** 

**Vendor Number** 

741530-1

**Payment Date Payment Amount** 01/12/2024 9.000.00 Check

**Payable Number** Description **Payable Date Due Date** Discount Amount Payable Amount 010424 2024 Fire Service Contract 01/04/2024 01/23/2024 0.00 9.000.00

Vendor Number Vendor Name **Total Vendor Amount** 

CLIMCC CLIFFORD W. MCCORMACK 965.00

**Payment Type Payment Number Payment Date Payment Amount** 

Check 01/12/2024 965.00

**Payable Number** Description Payable Date **Due Date** Discount Amount Payable Amount 22-185 **CAUSE 22-185** 01/04/2024 01/23/2024 0.00 965.00

COLMAT COLORADO MATERIALS, LTD. 48.859.96 **Payment Amount Payment Type Payment Number Payment Date** 

Check 01/12/2024 48.859.96

Payable Number **Payable Date** Description **Due Date** Discount Amount Payable Amount Blanket PO FY 23-24 Colorado Materials 01/06/2024 01/23/2024 48,859.96 382058 0.00

**Vendor Number Vendor Name Total Vendor Amount** 

**DANMCC** DAN MCCORMACK 300.00 **Payment Date Payment Type Payment Number Payment Amount** 

01/12/2024 Check 300.00 **Payable Number** Description **Payable Date Due Date** Discount Amount Payable Amount

50018 **CAUSE 50018** 01/04/2023 01/23/2024 0.00 300.00

**Vendor Number Vendor Name Total Vendor Amount** DARIAIAW 271 17 **DARLAW** 

**Payment Date Payment Type Payment Number Payment Amount** 

Check 01/12/2024 271.17 **Payable Number** Description **Payable Date Due Date** Discount Amount Payable Amount

DECEMBER 2023 MILEAGE FOR DECEMBER 2023 12/29/2023 01/23/2024 0.00 271.17

**Vendor Number Total Vendor Amount Vendor Name** 

**DELINC** DELL MARKETING L.P. 54,295.00 **Payment Type Payment Number Payment Date Payment Amount** 

01/12/2024 54,295.00 Check

**Payable Number Payable Date** Discount Amount Payable Amount Description **Due Date** 10722086877 FY 23-24 Office 365 Renewal 01/01/2024 01/23/2024 0.00 54,295.00

**Vendor Number** Vendor Name **Total Vendor Amount** 

**DEWPOT DEWITT POTH & SON** 730.95 **Payment Type Payment Number Payment Date Payment Amount** Check 01/12/2024 730.95

**Payable Number** Description **Payable Date Due Date** Discount Amount Payable Amount 01/03/2024 741399-0 **OFFICE SUPPLIES** 01/23/2024 0.00 230.72 741448-0 **OFFICE SUPPLIES 741448** 01/04/2024 01/23/2024 0.00 379.90 741530-0 OFFICE SUPPLIES 741530-0 01/04/2024 01/23/2024 0.00 102.71 OFFICE SUPPLIES 741530-1 01/05/2024 01/23/2024 0.00 17.62

**Vendor Number** Vendor Name **Total Vendor Amount** 

DOGGETT FREIGHTLINER OF SOUTH TEXAS, LLC **DOGFRE** 165.60 **Payment Type Payment Number Payment Date Payment Amount** 

01/12/2024 Check 165.60

**Payable Number** Description Payable Date **Due Date** Discount Amount Payable Amount X112039055 01 MAINTENANCE HARDWARE 12/26/2023 01/23/2024 0.00 165.60

1/12/2024 9:47:54 AM Page 4 of 19 **Payment Register** 

APPKT13982 - AP 1/23/2024

**Total Vendor Amount** 

**Payment Amount** 

44.67

**Vendor Number Vendor Name DOLORES NAVARRO DOLNAV** 

**Payment Type Payment Number** 

Check

**Vendor Number** 

**DOUASS** 

**Payable Number** Description **DEC2023** DEC 2023 MILEAGE

01/12/2024 44.67 Payable Date **Due Date** Discount Amount Payable Amount 01/04/2024 01/23/2024 0.00 44.67

**Vendor Name** 

DOUCET & ASSOCIATES, INC

**Total Vendor Amount** 39,181.47

**Payment Date** 

00A33	DUUCEI & ASS	OCIATES, INC				39,181.4
Payment Type	Payment Numb	per			Payment Date	e Payment Amount
Check					01/12/2024	1,601.25
Payable Num		Description	Payable Date	Due Date	Discount Amount	•
000000205		Project 01911166.002R	01/03/2024	01/23/2024	0.00	1,601.25
Check					01/12/2024	150.00
Payable Num		Description	Payable Date	Due Date	Discount Amount	Payable Amount
000000207		Project 01911207.060R	01/03/2024	01/03/2024	0.00	150.00
Check					01/12/2024	150.00
Payable Num	ber	Description	Payable Date	<b>Due Date</b>	Discount Amount	Payable Amount
000000208		Project 01911207.070R	01/03/2024	01/23/2024	0.00	150.00
Check					01/12/2024	1,151.25
Payable Num	ber	Description	Payable Date	Due Date	Discount Amount	•
000000209		Project 01911238.030R	01/03/2024	01/23/2024	0.00	1,151.25
Check					01/12/2024	1,578.75
Payable Num	ber	Description	Payable Date	Due Date	Discount Amount	•
000000210		Project 01911245.002R	01/03/2024	01/23/2024	0.00	1,578.75
		.,	, , , ,	. , ., .		•
Check Payable Num	her	Description	Payable Date	Due Date	01/12/2024 Discount Amount	2,678.75
000000211		Project 01911261.020R	01/03/2024	01/23/2024	0.00	2,678.75
000000211		F10ject 01911201.020K	01/03/2024	01/23/2024		2,078.73
Check					01/12/2024	150.00
Payable Num		Description	Payable Date	Due Date	Discount Amount	
000000212		Project 01911262.030R	01/03/2024	01/23/2024	0.00	150.00
Check					01/12/2024	1,981.25
Payable Num	ber	Description	Payable Date	Due Date	Discount Amount	Payable Amount
000000213		Project 01911266.030R	01/03/2024	01/23/2024	0.00	1,981.25
Check					01/12/2024	220.00
Payable Num	ber	Description	Payable Date	<b>Due Date</b>	Discount Amount	Payable Amount
000000214		Project 01911316.020R	01/03/2024	01/23/2024	0.00	220.00
Check					01/12/2024	520.00
Payable Num	ber	Description	Payable Date	Due Date	Discount Amount	
000000215		Proj No: 01911334.010R	12/31/2023	01/23/2024	0.00	520.00
Check					01/12/2024	497.50
Payable Num	her	Description	Payable Date	Due Date	Discount Amount	
000000216		Proj No: 01911335.010R	12/31/2023	01/23/2024	0.00	497.50
			12,01,2020	01, 20, 202 .		
Check Payable Num	hau	Description	Davishla Data	Due Dete	01/12/2024 Discount Amount	632.50
	per	Description	Payable Date	<b>Due Date</b> 01/23/2024		•
000000217		Proj No: 01911336.010R	12/31/2023	01/23/2024	0.00	632.50
Check					01/12/2024	737.50
Payable Num	ber	Description	Payable Date	Due Date	Discount Amount	=
000000218		Proj No: 01911337.010R	12/31/2023	01/23/2024	0.00	737.50
Check					01/12/2024	150.00
Payable Num	ber	Description	Payable Date	Due Date	Discount Amount	Payable Amount
000000219		Proj No: 01911338.010R	12/31/2023	01/23/2024	0.00	150.00
Check					01/12/2024	150.00
Payable Num	ber	Description	Payable Date	<b>Due Date</b>	Discount Amount	Payable Amount
000000220		Proj No: 01911338.020R	12/31/2023	01/23/2024	0.00	150.00

Page 5 of 19 1/12/2024 9:47:54 AM

ayment Register				APPK	(T13982 - AP 1/23/202
Check Payable Number 000000221	<b>Description</b> Proj. No: 01911339.010R	<b>Payable Date</b> 12/31/2023	<b>Due Date</b> 01/23/2024	01/12/2024 Discount Amount 0.00	185.00 Payable Amount 185.00
Check	•			01/12/2024	150.00
Payable Number	<b>Description</b> Proj. No: 01911340.010R	Payable Date 12/31/2023	<b>Due Date</b> 01/23/2024	Discount Amount 0.00	
Check Payable Number 000000223	<b>Description</b> Proj. No: 01911341.010R	Payable Date 12/31/2023	<b>Due Date</b> 01/23/2024	01/12/2024 Discount Amount 0.00	360.00 Payable Amount 360.00
Check Payable Number 000000236	<b>Description</b> Project 01911225.070R	<b>Payable Date</b> 01/04/2024	<b>Due Date</b> 01/23/2024	01/12/2024 Discount Amount 0.00	2,416.25 Payable Amount 2,416.25
Check Payable Number 000000245	<b>Description</b> Project 01911189.070R	<b>Payable Date</b> 01/09/2024	<b>Due Date</b> 01/23/2024	01/12/2024 Discount Amount 0.00	542.50 <b>Payable Amount</b> 542.50
Check Payable Number 000000246	<b>Description</b> Project 01911196.030R	<b>Payable Date</b> 01/09/2024	<b>Due Date</b> 01/23/2024	01/12/2024 <b>Discount Amount</b> 0.00	206.25 Payable Amount 206.25
Check Payable Number 000000247	<b>Description</b> Project 01911198.040R	<b>Payable Date</b> 01/09/2024	<b>Due Date</b> 01/23/2024	01/12/2024 Discount Amount 0.00	1,581.25 Payable Amount 1,581.25
Check Payable Number 000000248	<b>Description</b> Project 01911198.050R	<b>Payable Date</b> 01/09/2024	<b>Due Date</b> 01/23/2024	01/12/2024 <b>Discount Amount</b> 0.00	637.50 Payable Amount 637.50
Check Payable Number 000000249	<b>Description</b> Project 01911207.040R	<b>Payable Date</b> 01/09/2024	<b>Due Date</b> 01/23/2024	01/12/2024 Discount Amount 0.00	35.00 Payable Amount 35.00
Check Payable Number 000000250	<b>Description</b> Project 01911207.050R	<b>Payable Date</b> 01/09/2024	<b>Due Date</b> 01/23/2024	01/12/2024 <b>Discount Amount</b> 0.00	35.00 Payable Amount 35.00
Check Payable Number 000000251	<b>Description</b> Project 01911233.010R	<b>Payable Date</b> 01/09/2024	<b>Due Date</b> 01/23/2024	01/12/2024 <b>Discount Amount</b> 0.00	275.00 <b>Payable Amount</b> 275.00
Check Payable Number 000000252	<b>Description</b> Project 01911234.010R	<b>Payable Date</b> 01/09/2024	<b>Due Date</b> 01/23/2024	01/12/2024 Discount Amount 0.00	282.17 Payable Amount 282.17
Check Payable Number 000000253	<b>Description</b> Project 01911238.020R	<b>Payable Date</b> 01/09/2024	<b>Due Date</b> 01/23/2024	01/12/2024 Discount Amount 0.00	3,612.50 Payable Amount 3,612.50
Check Payable Number 000000254	<b>Description</b> Project 01911239.020R	<b>Payable Date</b> 01/09/2024	<b>Due Date</b> 01/23/2024	01/12/2024 <b>Discount Amount</b> 0.00	70.00 Payable Amount 70.00
Check Payable Number 000000255	<b>Description</b> Project 01911251.030R	<b>Payable Date</b> 01/09/2024	<b>Due Date</b> 01/23/2024	01/12/2024 Discount Amount 0.00	1,447.50 Payable Amount 1,447.50
Check Payable Number 000000256	<b>Description</b> Project 01911262.020R	<b>Payable Date</b> 01/09/2024	<b>Due Date</b> 01/23/2024	01/12/2024 Discount Amount 0.00	1,951.25 Payable Amount 1,951.25
Check Payable Number 000000257	<b>Description</b> Proj No: 01911299.010R	<b>Payable Date</b> 01/09/2024	<b>Due Date</b> 01/23/2024	01/12/2024 <b>Discount Amount</b> 0.00	580.00 Payable Amount 580.00
Check Payable Number 000000258	<b>Description</b> Proj No: 01911307.010R	<b>Payable Date</b> 01/09/2024	<b>Due Date</b> 01/23/2024	01/12/2024 <b>Discount Amount</b> 0.00	206.25 Payable Amount 206.25

1/12/2024 9:47:54 AM Page 6 of 19

Payment Register					APPK	(T13982 - AP 1/23/2024
Check					01/12/2024	137.50
Payable Nur	mber	Description	Payable Date	Due Date	Discount Amount	
000000259		Proj No: 01911312.020R	01/09/2024	01/23/2024	0.00	137.50
		•	, ,			
Check		Dannistics.	Pavabla Data	Dua Data	01/12/2024	70.00
Payable Nur	mber	Description	Payable Date	Due Date	Discount Amount	=
000000260		Proj No: 01911316.010R	01/09/2024	01/23/2024	0.00	70.00
Check					01/12/2024	357.50
Payable Nur	mber	Description	Payable Date	Due Date	Discount Amount	Payable Amount
000000261		Proj No: 01911320.010R	01/09/2024	01/23/2024	0.00	357.50
Chask					01/12/2024	F90 00
Check <b>Payable Nu</b> r	mhor	Description	Payable Date	Due Date	01/12/2024 Discount Amount	580.00
•	libei	-	Payable Date			
000000262		Proj No: 000000262	01/09/2024	01/23/2024	0.00	580.00
Check					01/12/2024	105.00
Payable Nur	mber	Description	Payable Date	Due Date	Discount Amount	Payable Amount
000000263		Proj No: 01911326.010R	01/09/2024	01/23/2024	0.00	105.00
Check					01/12/2024	105.00
Payable Nur	mhor	Description	Payable Date	Due Date	01/12/2024 Discount Amount	
•	iibei	-	· · · · · · · · · · · · · · · · · · ·			•
000000264		Proj No: 01911327.010R	01/09/2024	01/23/2024	0.00	105.00
Check					01/12/2024	105.00
Payable Nur	mber	Description	Payable Date	Due Date	Discount Amount	Payable Amount
000000265		Proj No: 01911328.010R	01/09/2024	01/23/2024	0.00	105.00
Check					01/12/2024	618.75
Payable Nur	mhor	Description	Payable Date	Due Date	Discount Amount	
000000266	iibei	Project 01911330.010R	01/09/2024	01/23/2024	0.00	618.75
000000266		Project 01911330.010K	01/09/2024	01/23/2024	0.00	018.73
Check					01/12/2024	893.75
Payable Nur	mber	Description	Payable Date	Due Date	Discount Amount	Payable Amount
000000267		Project 01911331.010R	01/09/2024	01/23/2024	0.00	893.75
Check					01/12/2024	137.50
Payable Nur	mher	Description	Payable Date	Due Date	Discount Amount	
000000269	III CI	Project 01911332.010R	01/09/2024	01/23/2024	0.00	137.50
000000209		F10ject 01911332.010K	01/03/2024	01/23/2024	0.00	137.50
Check					01/12/2024	420.00
Payable Nur	mber	Description	Payable Date	Due Date	Discount Amount	Payable Amount
000000273		Project 01911333.010R	01/09/2024	01/23/2024	0.00	420.00
Check					01/12/2024	1.680.00
Payable Nur	mher	Description	Payable Date	Due Date	Discount Amount	,
000000283		Project 01911249.040R	01/10/2024	01/23/2024	0.00	1,680.00
000000205		110,000 01311243.04010	01/10/2024	01/23/2024		
Check					01/12/2024	362.50
Payable Nur	mber	Description	Payable Date	Due Date	Discount Amount	Payable Amount
000000284		Project 01911205.020R	01/10/2024	01/23/2024	0.00	362.50
Check					01/12/2024	68.75
Payable Nur	mber	Description	Payable Date	Due Date	Discount Amount	
000000285		Project 01911205.030R	01/10/2024	01/23/2024	0.00	68.75
		,	,,	,,		
Check					01/12/2024	6,618.05
Payable Nur	mber	Description	Payable Date	Due Date	Discount Amount	•
000000287		Project 01911100.000R	01/10/2024	01/23/2024	0.00	6,618.05
Vendor Number	Vendor N					Total Vendor Amount
<u>E&amp;RSUP</u>		PLY CO., INC				540.64
Payment Type	Payment	Number			Payment Dat	e Payment Amount
Check					01/12/2024	540.64
Payable Nur	mber	Description	Payable Date	Due Date	Discount Amount	<del>-</del>
230252		REPAIR AND MAINT	01/02/2024	01/23/2024	0.00	322.12
220252		DEDAID AND MAINT	01/02/2024	01/22/2024	0.00	210 52

230253 REPAIR AND MAINT 01/02/2024 01/23/2024 0.00 218.52

1/12/2024 9:47:54 AM Page 7 of 19

**Vendor Number Vendor Name**  **Total Vendor Amount** 

**ELESYS ELECTION SYSTEMS & SOFTWARE INC.** 

**Payment Amount** 

**Payment Type** 

**Payment Number** 

**Payment Date** 

70.41

Check

01/12/2024 Discount Amount Payable Amount

70.41

**Payable Number** Description CD2072039 REPAIR REQUEST

11/20/2023 01/23/2024

**Due Date** 

**Payable Date** 

12/19/2023

12/19/2023

12/19/2023

12/19/2023

**Payable Date** 

**Pavable Date** 

11/11/2023

**Payable Date** 

**Payable Date** 

12/18/2023

12/28/2023

01/01/2024

12/25/2023

12/26/2023

0.00

70.41 **Total Vendor Amount** 

Vendor Number Vendor Name

**ENTFMT ENTERPRISE FM TRUST Payment Type Payment Number** 

69.832.67

**Payment Date Payment Amount** 

Check

01/12/2024

69.832.67

**Payable Number** Description Discount Amount Payable Amount

588175A-010524

January 2024 Cust. # 588175A

**Payable Date Due Date** 01/05/2024 01/23/2024

0.00

69,832.67

52,593.07

**Vendor Number Vendor Name** 

9403095839

93464693

ERGON ASPHALT AND EMULSIONS. INC.

**Total Vendor Amount** 52.593.07

**Payment Type** 

**ERGASP** 

**Payment Number** 

cust 912994

**Payment Date Payment Amount** 

Check

**Payable Number** Description cust 912994 9403091902 cust 912994 9403094049 9403095602 cust 912994 9403095655 cust 912994 cust 912994 9403095656

01/12/2024 **Payable Date Due Date** Discount Amount Payable Amount 12/12/2023 01/23/2024 0.00 12/15/2023 01/23/2024 0.00

01/23/2024

01/23/2024

01/23/2024

01/23/2024

**Due Date** 

**Due Date** 

**Due Date** 

**Due Date** 

01/23/2024

01/23/2024

01/23/2024

01/23/2024

01/23/2024

01/23/2024

16,102.38 100.00 150.00 15,670.31

**Vendor Number** 

**Vendor Name** 

**Total Vendor Amount** 

4,723.53

15,846.85

FARBRO **Payment Type**  FARMER BROTHERS, CO. **Payment Number** 

**Payment Date** 

01/12/2024

0.00

0.00

0.00

0.00

**Payment Amount** 

**Total Vendor Amount** 

150.00

474.50

Check

**Payable Number** Description

Blanket PO FY 23-24 Farmer Brothers Co.

Discount Amount Payable Amount 0.00 474.50

**Vendor Number** 

**Payment Type** 

**Vendor Name** 

**Payment Number** 

FENTRESS UNITED METHODIST CHURCH

150.00 **Payment Date Payment Amount** 

Check

UNIMET

**Payable Number** Description

11/7/2023 ELECTION 41

01/12/2024 150.00 Discount Amount Payable Amount

Vendor Number

Vendor Name

FIRST NET BUILT WITH AT&T

**Total Vendor Amount** 

4.603.33 **Payment Amount** 

Check

**Payment Type** 

**Payment Number** 

01/12/2024

0.00

**Payment Date** 

4.603.33

**Payable Number** 

FIRNET

Description 287301244412X01032024

Acct 287301244412

Blanket PO FY 23-24 Flowers Baking Co.

Discount Amount Payable Amount 0.00 4,603.33

**Vendor Number** 

**Vendor Name** 

FLOWERS BAKING CO. OF SAN ANTONIO

**Total Vendor Amount** 1,224.70

**BUTBAK Payment Type** 

**Payment Number** 

**Payment Amount Payment Date** 

Check

**Payable Number** Description 4038388744 Blanket PO FY 23-24 Flowers Baking Co. 4038388893 Blanket PO FY 23-24 Flowers Baking Co.

01/12/2024 Discount Amount Payable Amount 0.00

0.00

0.00

0.00

1.224.70

4038388934 **Vendor Number Vendor Name** 

**Total Vendor Amount** 

402.17

420.36

402.17

**Payment Type** 

**Payment Number** 

**Payment Date** 

**Payment Amount** 447.55

Check

**GRAING** 

**Pavable Date Due Date** 12/20/2023 01/23/2024

01/12/2024 Discount Amount Payable Amount

**Payable Number** Description UNIT RD OPERATIONS 991305907

GRAINGER

95.85

21

 Payment Register
 APPKT13982 - AP 1/23/2024

 9931497979
 REPAIR AND MAINT
 12/11/2023
 01/23/2024
 0.00
 44.44

 9931497979
 REPAIR AND MAINT
 12/11/2023
 01/23/2024
 0.00
 44.44

 9942731168
 REPAIR AND MAINT
 12/21/2023
 01/23/2024
 0.00
 307.26

Vendor Number Vendor Name Total Vendor Amount

HANSON EQUIPMENT

Payment Type
Payment Number

116.53

Payment Number
Payment Date
Payment Amount

Check 01/12/2024 116.53

Payable NumberDescriptionPayable DateDue DateDiscount AmountPayable Amount302516UNIT RD OPERATIONS12/27/202301/23/20240.00116.53

Vendor Number Vendor Name Total Vendor Amount

HARREN Harris County Rentals, LLC 187,957.21

Payment Type Payment Number Payment Date Payment Amount

Check 01/12/2024 187,957.21

Payable NumberDescriptionPayable DateDue DateDiscount AmountPayable Amount28710-6Sany Loader Customer # 1684 buyboard cont #685-2212/12/202301/23/20240.00187,957.21

Vendor Number Vendor Name Total Vendor Amount

HOFSUP HOFMANN'S SUPPLY 127.33

Payment Type Payment Number Payment Date Payment Amount

Check 01/12/2024 127.33

Payable NumberDescriptionPayable DateDue DateDiscount AmountPayable AmountCR12230060UNIT ROAD RENTAL12/31/202301/23/20240.00127.33

 Vendor Number
 Vendor Name
 Total Vendor Amount

 HOLBUR
 HOLLIS WILBURN BURKLUND
 650.00

Payment Type Payment Number Payment Amount

Check 01/12/2024 650.00

Payable Number Description Payable Date Due Date Discount Amount Payable Amount

<u>47856</u> CAUSE 47856 12/14/2023 01/23/2024 0.00 650.00

 Vendor Number
 Vendor Name
 Total Vendor Amount

 HOMCAM
 HOMER P. CAMPBELL
 500.00

Payment Type Payment Number Payment Amount

Check 01/12/2024 500.00

 Payable Number
 Description
 Payable Date
 Due Date
 Discount Amount
 Payable Amount

 NOT INDICTED
 CAUSE #: NI
 01/08/2024
 01/23/2024
 0.00
 500.00

Vendor Number Vendor Name Total Vendor Amo

 Vendor Number
 Vendor Name
 Total Vendor Amount

 JANMUS
 JAN FORD MUSTIN PH.D, P.C.
 350.00

Payment Type Payment Number Payment Amount

Check 01/12/2024 350.00

Payable Number Description Payable Date Due Date Discount Amount Payable Amount

8895 PROFESSIONAL SERVICES 12/26/2023 01/23/2024 0.00 350.00

5555 01/25/2017 0.00 55000

Vendor Number Vendor Name Total Vendor Amount

FARPLA JOHN DEERE FINANCIAL 192.83

 Payment Type
 Payment Number
 Payment Date
 Payment Amount

 Check
 01/12/2024
 192.83

Check 01/12/2024 192
Payable Number Description Payable Date Due Date Discount Amount Payable Amount

<u>2401-065246</u> UNIT RD OPERATIONS 01/08/2024 01/23/2024 0.00 192.83

 Vendor Number
 Vendor Name
 Total Vendor Amount

 JOHPAI
 JOHNNY & SON'S, LLC
 2,143.80

Payment Type Payment Number Payment Date Payment Amount

Check 01/12/2024 2,143.80

Payable Number Description Payable Date Due Date Discount Amount Payable Amount

21708 Insurance Claim APD20238917 08/21/2023 01/23/2024 0.00 2,143.80

1/12/2024 9:47:54 AM Page 9 of 19

**Vendor Number Vendor Name** 

KRIDAV KRISTEN DAVIS C/O REESE & ESCOBAR L.L.P.

> **Payment Date Payment Amount**

01/12/2024

**Payment Date** 

**Payment Type Payment Number** 

Check

**Payable Number** Description **Payable Date Due Date** Discount Amount Payable Amount 48946 **CAUSE 48946** 12/14/2023 01/23/2024 0.00

Vendor Number Vendor Name

**LANCOM** LANGFORD COMMUNITY MANAGEMENT **Total Vendor Amount Payment Amount** 

**Total Vendor Amount** 

**Total Vendor Amount** 

700.00

**Total Vendor Amount** 

**Total Vendor Amount** 

**Total Vendor Amount** 

**Total Vendor Amount** 

**Payment Amount** 

**Payment Amount** 

816.00

250.00

816.00

350.00

**Total Vendor Amount** 

350.00

350.00

3.619.34

72.23

**Payment Type Payment Number** 

Check

**Vendor Number** 

01/12/2024 3.619.34 **Payable Number** Description Payable Date **Due Date** Discount Amount Payable Amount GLO-MIT Service 08/30/23 - 12/18/23 12/18/2023 01/23/2024 0.00 3,619.34 5490

LASSIG LARRY D. RIVERA

> **Payment Date Payment Amount**

**Payment Type** Check

**Payable Number** 

**Vendor Name** 

**Payment Number** 

01/12/2024 72.23

**Payable Date** Discount Amount Payable Amount Description **Due Date** 5' X 1' SIGN 12/29/2023 01/23/2024 0.00 EMT-30702 72.23

**Vendor Number Vendor Name** 

**RYAVIC** LAW OFFICE OF DAVID GLICKER 700.00

**Payment Number Payment Type** 

Check

**Payment Date Payment Amount** 01/12/2024 700.00

01/12/2024

**Payment Date** 

**Payment Date** 

**Payment Date** 

01/12/2024

**Payable Number** Description 49934

**Payable Date Due Date** Discount Amount Payable Amount ORDER TO PAY 11/15/2023 01/23/2024 0.00

Payable Date

12/20/2023

Due Date

01/23/2024

**Vendor Number** Vendor Name

LEGENDS TRI-COUNTY FUNERAL SERVICES **LEGTRI** 

**Payment Date Payment Amount** 

**Payment Type Payment Number** 

Check

**Payable Number** Description **Payable Date Due Date** Discount Amount Payable Amount 010324 M.A. Powell Cremation 01/03/2024 01/23/2024 0.00 816.00

Vendor Name **Vendor Number** 

THOLEO LEON TRANSLATIONS 250.00

**Payment Type Payment Number** 

Check

**Payable Number** Description

23466 12/20/2023 23466

Discount Amount Payable Amount 0.00 250.00

**Vendor Number Vendor Name** 

**LEXRIS** LEXISNEXIS RISK DATA MANAGEMENT

50.00

**Payment Type Payment Number** 

Check

**Payable Number** 

01/12/2024 50.00 Description **Payable Date Due Date** Discount Amount Payable Amount **DEC 2023** 12/31/2023 1623451-20231231 01/23/2024 0.00 50.00

**Vendor Number Vendor Name** 

LISTAN LISA MICHELLE TANNER 2.004.66

**Payment Amount** 

**Payment Number Payment Type** 

Check

01/12/2024 2.004.66 **Payable Number** Description Payable Date **Due Date** Discount Amount Payable Amount

0038 Legal Services - Haynes Case 12/31/2023 01/23/2024 0.00 2,004.66

1/12/2024 9:47:54 AM Page 10 of 19

**Vendor Number** 

**Payment Type** 

**Vendor Name** 

**Payment Number** 

**BLULAY** LOCAL LINUX, INC 526.50 **Payment Type Payment Number Payment Date Payment Amount** 01/12/2024 Check 526.50 **Payable Number** Description **Payable Date Due Date** Discount Amount Payable Amount 80041 OFFICE SUPPLIES 12/18/2023 01/23/2024 0.00 526.50

Vendor Number Vendor Name

LOCTRU LOCKHART HARDWARE Total Vendor Amount
427.31

Check 01/12/2024 427.31 **Payable Number** Description **Payable Date Due Date** Discount Amount Payable Amount MAINTENANCE MATERIALS 12/21/2023 01/23/2024 50176/1 0.00 56.85 50202/1 REPAIRS AND MAINTENANCEE HARDWARE 12/26/2023 01/23/2024 0.00 34.98 50205/1 LYTTON SPRINGS ANNEX 12/26/2023 01/23/2024 0.00 42.52 LYTON SPRINGS ANNEX HARDWARE 12/26/2023 01/23/2024 0.00 22.99 50214/1 LYTTON SPRINGS ANNEX HARDWARE 12/27/2023 01/23/2024 0.00 3.59 50226/1 LYTON SPRINGS ANNEX HARDWARE 12/28/2023 01/23/2024 0.00 13.24 50229/1 31.81 50231/1 LYTON SPRINGS ANNEX HARDWARE 12/28/2023 01/23/2024 0.00 LYTON SPRINGS ANNEX HARDWARE 12/29/2023 0.00 13.96 50242/1 01/23/2024 50243/1 MAINTENANCE MATERIALS 12/29/2023 01/23/2024 0.00 32.97 50244/1 **COURTHOUSE MAINTENANCE** 12/29/2023 01/23/2024 0.00 25.99 MAINTENANCE MATERIALS 01/02/2024 01/23/2024 0.00 16.35 50275/1 MAINTENANCE MATERIALS 01/02/2024 0.00 50278/1 01/23/2024 34.96 50283/1 MAINTENANCE HARDWARE 01/03/2024 01/23/2024 0.00 1.10 0.00 50361/1 UNIT RD ADMIN OPERATIONS 01/08/2024 01/23/2024 96.00

Vendor Number Vendor Name Total Vendor Amount

LOCKHART MOTOR CO.,INC. 682.42

Payment Type Payment Number Payment Date Payment Amount

 208425
 Repair Unit 2001 D. Dement
 09/20/2023
 01/23/2024
 0.00
 553.64

 Vendor Number
 Vendor Name
 Total Vendor Amount

LOCPOS LOCKHART POST REGISTER 1,907.76

 Payment Type
 Payment Number
 Payment Date
 Payment Amount

 Check
 01/12/2024
 56.88

Payable NumberDescriptionPayable DateDue DateDiscount AmountPayable Amount00096124Lockhart Post Registar Public Notices10/12/202301/08/20240.0056.88Check01/12/20241.806.00

Payable NumberDescriptionPayable DateDue DateDiscount AmountPayable Amount00096189Lockhart Post Registar Public Notices10/26/202301/23/20240.001,806.00

Check 01/12/2024 44.88
Payable Number Description Payable Date Due Date Discount Amount Payable Amount

00096529 REPLAT ROLLING HILLS 12/14/2023 01/23/2024 0.00 44.88

Vendor Number Vendor Name Total Vendor Amount

 JCOJAN
 M.B. HAMMO ENTERPRISES, LLC
 2,312.35

 Payment Type
 Payment Number
 Payment Date
 Payment Amount

Check 01/12/2024 2,312.35 **Payable Number** Payable Date Description **Due Date** Discount Amount Payable Amount 12/20/2023 Blanket PO FY 23-24 JCO Janitorial 01/23/2024 0.00 927.90 93772 12/27/2023 715.62 93779 Blanket PO FY 23-24 JCO Janitorial 01/23/2024 0.00 Blanket PO FY 23-24 JCO Janitorial 01/03/2024 01/23/2024 93786 0.00 668.83

1/12/2024 9:47:54 AM Page 11 of 19

**Total Vendor Amount** 

**Payment Amount** 

**Payment Date** 

01/08/2024

Payable Date

**Payable Date** 

**Payable Date** 

10/26/2023

10/26/2023

**Pavable Date** 

12/21/2023

Payable Date

12/15/2023

12/15/2023

12/15/2023

12/28/2023

12/16/2023

**Payable Date** 

01/09/2024

11/07/2023

01/08/2024

01/23/2024

**Due Date** 

**Due Date** 

**Due Date** 

01/23/2024

01/23/2024

01/23/2024

01/23/2024

**Vendor Number Vendor Name** 

MARCRA MARSHALL CRABB **Total Vendor Amount** 206.00

**Payment Amount** 

199 NO

**Payment Type Payment Number** 

Check

**Payable Number** Description **Payable Date Due Date** Discount Amount Payable Amount

GOLIAD 2/4-7/2024 TRAINING- PER DIEM MEALS 01/12/2024 0.00

**Payment Date** 

206.00

206.00

Total Vendor Amount

Vendor Number Vendor Name

**MARGAS** MARTINDALE GUADALUPE GAS

**Payment Date Payment Amount** 

**Payment Type Payment Number** 

Check

01/12/2024

0.00

499.00

499.00

**Payable Number** Description

**UNIT RD ADMIN - OPERATIONS** 67270

Discount Amount Payable Amount

**Total Vendor Amount** 

**Vendor Number Vendor Name MAYORT** MAYRA ORTIZ-CALDERON

29.00

**Payment Type Payment Number**  **Payment Date** 

**Payment Amount** 

Check

**Payable Number** Description

01/12/2024

29.00

**FUEL FOR ELECTIONS VEHICLE** 071144

Discount Amount Payable Amount 0.00

29.00

**Vendor Number Vendor Name** 

**MICHMORR** MICHAEL HANFORD MORRIS **Total Vendor Amount** 496.00

**Payment Type Payment Number**  **Payment Date** 01/12/2024

**Payment Amount** 496.00

Check

**Payable Number** Description

076500 **DEFENDANT REFUND** 076640 REFEUND REQUEST

Discount Amount Payable Amount

0.00 335.00 0.00 161.00

Vendor Name **Vendor Number** MICHAEL M. LEE **MICLEE** 

**Total Vendor Amount** 1.000.00

**Payment Type Payment Number**  **Payment Date** 01/12/2024

**Payment Amount** 1.000.00

Check

**Payable Number** Description 49943 **CAUSE 49943**  **Payable Date Due Date** 12/04/2023 01/23/2024

**Due Date** 

**Due Date** 

01/23/2024

01/10/2024

01/23/2024

01/23/2024

01/23/2024

**Due Date** 

01/23/2024

01/23/2024

Discount Amount Payable Amount 0.00 1,000.00

**Vendor Number** 

**Vendor Name** 

**Total Vendor Amount** 

800.00

**Payment Type Payment Number** 

O'BANNON FUNERAL HOME

**Payment Date** 

**Payment Amount** 

Check

**OBAFUN** 

Description

01/12/2024

800.00

**Payable Number** 122123 Z. Banefield Z. Banefield Discount Amount Payable Amount

800.00 0.00

Discount Amount Payable Amount

**Vendor Number** 

**Vendor Name** 

**Total Vendor Amount** 

**OFFIDE** 

**ODP BUSINESS SOLUTIONS** 

260.33

**Payment Type** 

**Payment Date Payment Amount** 

**Payment Number** 

01/12/2024 260 33

Check

**Payable Number** Description 344955773001 **OFFICE SUPPLIES - INK OFFICE SUPPLIES** 

344960754001 3457559667001 OFFICE SUPPLIES 347246594001

OFFICE SUPPLIES - PAPER, FILES

**ID CARD HOLDER** 

0.00 26.76 0.00 14.33 0.00 15.09 0.00 180.67

645753357001

1/9/2024

**Vendor Name** 

OMNIBASE SERVICES OF TEXAS, LP

**Total Vendor Amount** 1,356.00

23.48

**OMNBAS Payment Type** 

**Vendor Number** 

**Payment Number** 

**Payment Date** 

0.00

0.00

**Payment Amount** 1,356.00

Check

**Payable Number** Description

FAILURE TO APPEAR PROGRAM Q4- ALL JP'S

01/12/2024

Discount Amount Payable Amount 1,356.00

1/12/2024 9:47:54 AM

Page 12 of 19

**Payable Date** 

**Payable Date** 

12/04/2023

12/04/2023

**Payable Date** 

11/20/2023

01/02/2024

01/05/2024

01/08/2024

**Payable Date** 

**Payable Date** 

Payable Date

12/04/2023

01/04/2024

12/13/2023

01/03/2024

**Due Date** 

**Due Date** 

01/23/2024

01/23/2024

**Due Date** 

01/23/2024

01/23/2024

01/23/2024

01/23/2024

**Due Date** 

**Due Date** 

**Due Date** 

01/23/2024

01/23/2024

01/23/2024

01/23/2024

**Vendor Number Vendor Name** 

**PATMAR** PATHMARK TRAFFIC PROD. OF TX INC **Total Vendor Amount** 1,449.00

**Payment Amount** 

**Payment Type Payment Number** 

Check

**Payable Number** Description

18707 Blanket PO FY 23-24 Pathmark **Payment Date** 01/12/2024

Discount Amount Payable Amount

1,449.00

0.00 1.449.00

Vendor Number Vendor Name

**PAUEVA** PAUL MATTHEW EVANS Total Vendor Amount 925 00

**Payment Type Payment Number Payment Date Payment Amount** 

Check

01/12/2024 925.00

**Payable Number** Description **CAUSE 49847** 49847 **CAUSE 50087** 50087

Discount Amount Payable Amount 0.00 375.00 0.00 550.00

**Vendor Number Vendor Name** 

**PEALAW** PEARSALL LAW FIRM PC **Total Vendor Amount** 3.832.25

3,832.25

**Payment Type Payment Number** Check

**Payment Date Payment Amount** 

**Payable Number** Description 21-FL-628 21-FL-628

01/12/2024 3.832.25 Discount Amount Payable Amount

0.00

**Vendor Number Vendor Name** 

PERFORMANCE FOODSERVICE - TEMPLE **PFGTEM** 

**Total Vendor Amount** 9.142.39

**Payment Type Payment Number Payment Date Payment Amount** Check 01/12/2024 9,142.39 **Payable Number** Description **Payable Date Due Date** Discount Amount Payable Amount Blanket PO FY 23-24 Performance Food Group 12/18/2023 01/23/2024 0.00 2162578 1.427.58 Blanket PO FY 23-24 Performance Food Group 2166837 12/21/2023 01/23/2024 0.00 1,318.61 Blanket PO FY 23-24 Performance Food Group 2169495 0.00 932.93 12/26/2023 01/23/2024 0.00 2173255 Blanket PO FY 23-24 Performance Food Group 12/29/2023 01/23/2024 1.486.01

2175686 Blanket PO FY 23-24 Performance Food Group 2179861 Blanket PO FY 23-24 Performance Food Group 2182160 Blanket PO FY 23-24 Performance Food Group

0.00 883.54 0.00 1,567.05 0.00 1,526.67

**Vendor Number Vendor Name** PETREE PETER DAVID REED **Total Vendor Amount** 850.00

**Payment Type Payment Number** 

**Payment Date Payment Amount** 

Check **Payable Number** Description **CAUSE 49050** 49050

01/12/2024 850.00 Discount Amount Payable Amount 0.00 850.00

**Vendor Number Vendor Name** 

**Total Vendor Amount** 

**PETTRA** PETROLEUM TRADERS CORPORATION 8,617.18

**Payment Type Payment Number**  **Payment Date Payment Amount** 

8.617.18 01/12/2024 Discount Amount Payable Amount

**Payable Number** Description 1951724 Acct 990644/1

0.00 8,617.18

**Vendor Number Vendor Name PHITUR** PHILLIP G TURNER **Total Vendor Amount** 755.00

**Payment Type Payment Number** 

**Payment Date Payment Amount** 01/12/2024 755.00

Check

Discount Amount Payable Amount 0.00 755.00

**Payable Number** Description 23-119A **CAUSE 23-119** 

**Total Vendor Amount** 

**Vendor Number Vendor Name PRISOL** PRINTING SOLUTIONS **Payment Type Payment Number** 

**Payment Date Payment Amount** 

Check

01/12/2024 709.80

**Payable Number** Description

4042 POS **VOTER REGISTRATION POSTERS**  Payable Date **Due Date** Discount Amount Payable Amount 08/03/2023 01/23/2024 0.00 169.50

Payment Register					APPKT13982 - AP 1/2	3/2024
4363 POS		50 COPIES OF JUDGES HANDBOOK	10/10/2023	01/23/2024	0.00 268.50	
4510 POS		RUBBER STAMPS	11/16/2023	01/23/2024	0.00 41.20	
4525 POS		OFFICE SUPPLIES 4525 POS	11/17/2023	01/23/2024	0.00 108.00	
4542 POS		BUS CARDS - GRANTS	11/27/2023	01/23/2024	0.00 72.60	
4663 POS		4663 POS 12/22/2023	12/22/2023	01/23/2024	0.00 50.00	
Vendor Number	Vendor Na	me			Total Vendor	Amount
QUALEA		LEASING USA, INC			Total Velluoi	207.45
Payment Type	Payment N				Payment Date Payment Amo	
Check	,				•	7.45
Payable Nur	mber	Description	Payable Date	Due Date	Discount Amount Payable Amount	
Q1120818		CONTRACT SERVICE - POSTAGE MACHINE LEASE	12/24/2023	01/23/2024	0.00 207.45	
Vendor Number	Vendor Na	me			Total Vendor	Amount
RDOEQU	RDO EQUIP					1,500.00
Payment Type	Payment N				Payment Date Payment Amo	•
Check	r dynnene re	uniber			01/12/2024 1,50	
Payable Nur	mher	Description	Payable Date	Due Date	Discount Amount Payable Amount	
P0520925	iibei	Workorder Deposit Acct # 7269004	11/16/2023	01/23/2024	0.00 1,500.00	
10320323		Workorder Beposit Acct # 7205004	11/10/2023	01/23/2024	0.00 1,500.00	
Vendor Number	Vendor Na	me			Total Vendor	Amount
<u>LEXINE</u>	RELX INC. D	DBA LEXISNEXIS				533.00
Payment Type	Payment N	umber			Payment Date Payment Amo	ount
Check					01/12/2024 8-	4.00
Payable Nur	mber	Description	Payable Date	Due Date	Discount Amount Payable Amount	
3094870205	<u>.</u>	12/01/23 to 12/31/23	12/31/2023	01/23/2024	0.00 84.00	
Check					01/12/2024 44	9.00
Payable Nur	mber	Description	Payable Date	Due Date	Discount Amount Payable Amount	
3094873227	-	12/01/23 to 12/31/23	12/31/2023	01/23/2024	0.00 449.00	
Vendor Number	Vendor Na	ma			Total Vendor	Amount
RINCEN	RingCentral					4,812.67
Payment Type	Payment N				Payment Date Payment Amo	•
Check	· ayınıcını ı				01/12/2024 4,81	
Payable Nur	mber	Description	Payable Date	Due Date	Discount Amount Payable Amount	
CD_0007225		Service 12/28/23 - 01/27/24	12/29/2023	01/23/2024	0.00 4,812.67	
Mandau N	Mandage				Total Vendor	A
Vendor Number	Vendor Na				Total Vendor	
<u>SCHFIR</u>		IRE & SAFETY CO.			Downsont Date - Downsont Amer	187.00
Payment Type	Payment N	umber			Payment Date Payment Amo	
Check		Description	Dovable Date	Due Dete	01/12/2024 18  Discount Amount Payable Amount	7.00
Payable Nur	nber	Description	<b>Payable Date</b> 12/20/2023	<b>Due Date</b> 01/23/2024	•	
<u>25466</u>		FANNING STREET ANNEX FIRE SAFETY	12/20/2023	01/23/2024		
<u>25467</u>		PRECINCT 2 FIRE SAFETY		01/23/2024		
<u>25468</u>		LULING ANNEX FIRE SAFETY	12/20/2023	01/23/2024	0.00 20.00	
Vendor Number	Vendor Na	me			Total Vendor	Amount
REDAUT	SEAN MATT	THEW MANN				821.99
Payment Type	Payment N	umber			Payment Date Payment Amo	ount
Check					01/12/2024 82	1.99
Payable Nur	mber	Description	Payable Date	<b>Due Date</b>	Discount Amount Payable Amount	
<u>167935</u>		UNIT RD REPAIR AND MAINT	12/26/2023	01/23/2024	0.00 88.56	
<u>167969</u>		UNIT RD VEH SUPPLIES	12/27/2023	01/23/2024	0.00 24.50	
<u>168010</u>		UNIT RD FLEET OPERATIONS	12/28/2023	01/23/2024	0.00 152.25	
<u>168024</u>		UNIT RD FLEET OPERATIONS	12/28/2023	01/23/2024	0.00 48.99	
<u>168187</u>		UNIT RD FLEET MAINT	01/03/2024	01/23/2024	0.00 187.32	
168230		168230 FLEET MAINT OPERATIONS	01/04/2024	01/23/2024	0.00 44.85	

1/12/2024 9:47:54 AM Page 14 of 19

01/04/2024

01/02/2024

01/23/2024

01/23/2024

0.00

0.00

168230 FLEET MAINT OPERATIONS

UNIT RD VEH SUPPLIES

<u>168230</u>

<u>16833</u>

44.85

275.52

**Vendor Number Vendor Name Total Vendor Amount SMISUP** SMITH SUPPLY CO.- LOCKHART 315.99

**Payment Number Payment Date Payment Type Payment Amount** 01/12/2024 Check 315 99 Description Discount Amount Payable Amount **Payable Number** Payable Date **Due Date** 2312-601661 REPAIRS AND MAINTENANCE 12/18/2023 01/23/2024 0.00 27.85 2312-603087 LYTON SPRINGS MAINT 12/26/2023 01/23/2024 0.00 241.40 2312-604018 LYTTON SPRINGS ANNEX 12/29/2023 01/23/2024 0.00 46.74

**Vendor Number** Vendor Name

**Vendor Name** 

**Vendor Number** 

**SOUTIR** SOUTHERN TIRE MART, LLC 337.20

**Payment Type Payment Number Payment Date Payment Amount** 

01/12/2024 Check 337.20 **Payable Number** Description **Payable Date Due Date** Discount Amount Payable Amount

TIRES - FLAT REPAIR 12/27/2023 01/23/2024 4650176810 0.00 337.20

**Vendor Number Vendor Name Total Vendor Amount** STEVEN LEWIS CRAIN **STECRA Payment Type Payment Number Payment Date Payment Amount** 

Check 01/12/2024 4,130.00 **Payable Number** Description Payable Date **Due Date** Discount Amount Payable Amount 231203 Assist with 2024 bank recon. 01/01/2024 01/23/2024 0.00 880.00

240101 Blanket PO FY 23-24 Steven Crain Consulting LLC 01/08/2024 01/23/2024 0.00 3,250.00

STRICKLAND LAW FIRM - LAW OFFICE OF PRESTON STR **STRKLD** 449.00 **Payment Type Payment Number Payment Date Payment Amount** 

Check 01/12/2024 449.00 **Payable Number Payable Date Due Date** Discount Amount Payable Amount Description

**EXPUNCTION CERTIFIED MAIL FEE CORRECTION** 11/03/2023 0.00 449.00 01032024 01/23/2024

**Vendor Name Total Vendor Amount Vendor Number SUPEDI** SUPERIOR DISPOSAL, LLC 581.00

**Payment Type Payment Number Payment Date Payment Amount** 

01/12/2024 581.00 Check **Payable Number** 

Description **Payable Date Due Date** Discount Amount Payable Amount 64271 Dec 2023 Service Call - Dumpster Pull/Return 12/21/2023 01/23/2024 0.00 581.00

**Vendor Name Total Vendor Amount Vendor Number** SYSCO CENTRAL TEXAS, INC SYSCO 16,257.39

**Payment Number Payment Date Payment Type Payment Amount** Check 01/12/2024 16,257.39 **Payable Number** Description **Payable Date Due Date** Discount Amount Payable Amount cust 043430 813374093 12/15/2023 01/23/2024 0.00 2,053.28

		,,	,, :		_,
813374094	cust 043430	12/15/2023	01/23/2024	0.00	102.03
813388672	cust 043430	12/20/2023	01/23/2024	0.00	416.83
<u>813388673</u>	cust 043430	12/20/2023	01/23/2024	0.00	2,522.71
813394934	cust 043430	12/22/2023	01/23/2024	0.00	2,272.44
<u>813405892</u>	cust 043430	12/27/2023	01/23/2024	0.00	62.13
813405893	cust 043430	12/27/2023	01/23/2024	0.00	1,628.87
813405894	cust 043430	12/27/2023	01/23/2024	0.00	27.09
813411246	cust 043430	12/29/2023	01/23/2024	0.00	2,418.01
<u>813428080</u>	cust 043430	01/03/2024	01/23/2024	0.00	2,262.39
<u>813428081</u>	cust 043430	01/03/2024	01/23/2024	0.00	27.09
813435245	cust 043430	01/05/2024	01/23/2024	0.00	1,589.54
813435246	cust 043430	01/05/2024	01/23/2024	0.00	294.06
813435247	cust 043430	01/05/2024	01/23/2024	0.00	580.92

1/12/2024 9:47:54 AM Page 15 of 19

**Total Vendor Amount** 

**Total Vendor Amount** 

4.130.00

**Vendor Number Vendor Name Total Vendor Amount** 

TACEDU TEXAS ASSOCIATION OF COUNTIES 370.00

**Payment Type Payment Number Payment Date Payment Amount** 

01/12/2024 Check 70.00 **Payable Number** Description **Payable Date Due Date** Discount Amount Payable Amount

242549/242549 2024 MEMBERSHIP DUES MICHAEL BELL 01/01/2024 01/23/2024 0.00 70.00

Check 01/12/2024 150.00

**Payable Number** Description **Payable Date Due Date** Discount Amount Payable Amount 2024 PROBATE ACADEMY TERESA RODRIGUEZ 344883 01/03/2024 01/23/2024 0.00 150.00

Check 01/12/2024 150.00

**Payable Date Payable Number** Description **Due Date** Discount Amount Payable Amount 2024 PROBATE ACADEMY LAURIE MASUCA 01/03/2024

344884

**TEXNOT** 

01/23/2024

01/23/2024

0.00

150.00

45.85

0.00

**Vendor Number Vendor Name Total Vendor Amount** 

**TDCAA TEXAS DISTRICT & COUNTY ATTORNEYS** 160.00

**Payment Type Payment Number Payment Date Payment Amount** 160.00 Check

01/12/2024 **Payable Number** Description **Payable Date Due Date** Discount Amount Payable Amount

238043 **DUES AND SUBSCRIPTIONS** 01/02/2024 01/23/2024 0.00 160.00

**Vendor Name Total Vendor Amount** Vendor Number TEXAS JUSTICE COURT TRAINING CENTER **SWTSU** 235.00

**Payment Type Payment Number Payment Date Payment Amount** 

01/12/2024 235.00 Check **Payable Number** Description Payable Date **Due Date** Discount Amount Payable Amount

5046 **TRAINING** 01/02/2024 01/23/2024 0.00 185.00 5159 CIVIL COURT TRAINING JENNIFER WATTS 01/08/2024 01/08/2024 0.00 50.00

Vendor Number **Vendor Name Total Vendor Amount** TEXAS STATE NOTARY BUREAU

**Payment Number Payment Date Payment Type Payment Amount** 

Check 01/12/2024 45.85 **Payable Number** Description **Payable Date Due Date** Discount Amount Payable Amount

R. CUELLAR NOTARY 01/03/2021 01/23/2024 45.85 126713770 0.00

**Vendor Number Vendor Name Total Vendor Amount TRARIS** TRANSUNION RISK AND ALTERNATIVE DATA SOLUTION: 150.00

**Payment Type Payment Number Payment Date Payment Amount** 

01/12/2024 Check 150.00 **Payable Number** Description **Payable Date Due Date** Discount Amount Payable Amount

234599-202312-1 **DUES AND SUBSCRIPTIONS** 01/01/2024 01/23/2024 0.00 150.00

**Vendor Number Vendor Name Total Vendor Amount** 292 80

TUFF MATE INC. **TUFMAT Payment Date Payment Type Payment Number Payment Amount** 

Check 01/12/2024 292.80 **Payable Number** Description **Payable Date Due Date** Discount Amount Payable Amount

194886 **OPERATION MATERIALS** 12/27/2023 01/23/2024 0.00 292.80

**Vendor Number Vendor Name Total Vendor Amount** 

**TEXTOL TXTAG** 233.92

**Payment Type Payment Number Payment Date Payment Amount** 

Check 01/12/2024 233.92 Payable Date **Payable Number** Description **Due Date** Discount Amount Payable Amount **UNIT RD ADMIN - OPERATIONS** 11/21/2023 100069454176 01/23/2024 0.00 152.40 **UNIT RD - ADMIN OPERATIONS** 11/24/2023 01/23/2024 100069663708 0.00 79.22

12/18/2023

TOLL

790027311222

1/12/2024 9:47:54 AM Page 16 of 19

2.30

**Vendor Number Vendor Name** 

UNIFIR

**Total Vendor Amount** 

**Total Vendor Amount** 

**UNIFIRST CORPORATION** 275.64 **Payment Number Payment Date Payment Type Payment Amount** 

275.64 01/12/2024 Check Description Discount Amount Payable Amount **Payable Number** Payable Date **Due Date** 

2740121011 Blanket PO FY 23-24 Unifirst 12/22/2023 01/23/2024 0.00 91.88 2740122965 Blanket PO FY 23-24 Unifirst 12/29/2023 01/23/2024 0.00 91.88 2740124317 Blanket PO FY 23-24 Unifirst 01/05/2024 01/23/2024 0.00 91.88

**Vendor Number** Vendor Name

UNITED RENTALS (NORTH AMERICA), INC. **UNRENT** 752.62

**Payment Type Payment Number Payment Date Payment Amount** 

01/12/2024 Check 752.62

**Payable Number** Description **Payable Date Due Date** Discount Amount Payable Amount

228578913-001 Scissor lift and trailer tilt rental 01/02/2024 01/23/2024 0.00 752.62

**Vendor Number Vendor Name Total Vendor Amount VERIZON WIRELESS VERINT** 931.73

**Payment Type Payment Number Payment Date Payment Amount** Check 01/12/2024 931.73

**Payable Number** Description Payable Date **Due Date** Discount Amount Payable Amount

9952001974 Verizon Bill Elections 12/17/2023 01/23/2024 0.00 931.73

**Vendor Number Vendor Name Total Vendor Amount VICBRO** VICTOREA D. BROWN 1,100.00

**Payment Date Payment Type Payment Number Payment Amount** 01/12/2024 Check 1,100.00

**Payable Number** Payable Date **Due Date** Discount Amount Payable Amount Description

47831, 48058, 48994, 49410 CAUSE 47831, 48058, 48994, 49410 12/13/2023 01/23/2024 0.00 1,100.00

**Vendor Number** Vendor Name **Total Vendor Amount** 

WILLIAM CHARLES GRAVES WILGRA 100.00

**Payment Type Payment Number Payment Date Payment Amount** 

01/12/2024 100.00 Check **Payable Number** Description **Payable Date Due Date** Discount Amount Payable Amount

01/03/2024 01032024 TOBACCO MINOR STING WILLIAM GRAVES 01/23/2024 0.00 100.00

**Vendor Number Vendor Name Total Vendor Amount** WORK QUEST, F/K/A TIBH INDUSTRIES, INC **WORQUE** 60.00

**Payment Number Payment Type Payment Date Payment Amount** 

01/12/2024 60.00 Check

**Payable Number** Description **Payable Date Due Date** Discount Amount Payable Amount

163010 Shredding Service 11/30/23 11/30/2023 01/23/2024 0.00 60.00

**Vendor Number Vendor Name Total Vendor Amount XLPART** XL PARTS, LLC 60.21

**Payment Date Payment Type Payment Number Payment Amount** 

01/12/2024 Check 60.21 **Payable Number** Description **Payable Date Due Date** Discount Amount Payable Amount

0416DK5511 **OPERATING HARDWARE** 12/22/2023 01/23/2024 0.00 60.21

1/12/2024 9:47:54 AM Page 17 of 19

## **Payment Summary**

			Payable	Payment		
Bank Code	Type		Count	Count	Discount	Payment
2022 AP BNK	Check		260	155	0.00	679,390.31
		Packet Totals:	260	155	0.00	679,390.31

1/12/2024 9:47:54 AM Page 18 of 19

## **Cash Fund Summary**

**Fund** Name 999 POOLED CASH

-679,390.31
Packet Totals: -679,390.31

Amount

1/12/2024 9:47:54 AM Page 19 of 19

### **Caldwell County Agenda Item**

**AGENDA DATE:** January 23, 2024

**Type of Agenda Item:** Reoccurring Payment

**Subject:** To approve County Payroll payment in the amount of

\$416,403.66 (12/17/2023 - 12/30/2023).

**Costs:** \$416,403.66

**Agenda Speakers:** Judge Haden/Kristianna Ortiz

Backup Materials: Attached

Total # of Pages: 21



## **Detail Register**

**Department Summary** 

Pay Period: 12/17/2023 - 12/30/2023

Packet: PYPKT02893 - Payroll 12172023 thru 12302023

Payroll Set: 01 - Payroll Set 01

Department: 0000 - 911-GIS

			Direct Deposits: Check Amounts:	1,686.25 0.00				
EARNINGS				TAXES				
Pay Code		Units	Pay Amount	Code		Subject To	Employee	<b>Employer</b>
112.5 - HOL PRIMARY		8.00	214.22	Federal W/H		1,836.61	0.00	0.00
165 Stipend w/RET		0.00	34.62	MC		1,945.45	28.21	28.21
FLOAT		8.00	214.22	SS		1,945.45	120.62	120.62
SAL		-39.00	1,071.10	Unemployment		2,146.24	0.00	0.01
Vacation		24.00	642.66			Total:	148.83	148.84
	Total:	1.00	2,176.82					
DEDUCTIONS								
Code	Subject To	<b>Employee</b>	Employer					
400	2,176.82	108.84	117.55					
550	0.00	30.58	0.00					
551	0.00	12.50	0.00					
580	0.00	1.53	0.00					
590	0.00	159.39	430.97					
595	0.00	4.24	0.00					
615	0.00	24.66	0.00					
	Total:	341.74	548.52					
RECAP 0000 - 911-GIS								
Earnings: 2,176.82	Benefits:	0.00	Deductions:	341.74	Taxes:	148.83	Net Pay:	1,686.25

Department: 1000 - Courthouse Security

			Direct Deposits: Check Amounts:	11,434.63 0.00				
EARNINGS				TAXES				
		I I and A and	D A				ne same transmission	
Pay Code		Units	Pay Amount	Code		Subject To	Employee	Employe
112.5 - HOL PRIMARY		56.00	1,493.03	Federal W/H		13,576.20	1,039.03	0.0
165 Stipend w/RET		0.00	16.15	MC		14,332.27	207.83	207.83
Hourly		368.00	9,820.28	SS		14,332.27	888.59	888.5
PEO		104.00	2,754.71	Unemployment		15,079.01	0.00	0.0
S		24.00	651.91			Total:	2,135.45	1,096.4
Uniform		0.00	175.00					
Vacation		8.00	210.28					
	Total:	560.00	15,121.36					
DEDUCTIONS								
Code	Subject To	Employee	Employer					
400	15,121.36	756.07	816.55					
550	0.00	42.35	0.00					
	0.00	120.00	0.00					
551								
580	0.00	6.12	0.00					
590	0.00	563.26	1,971.27					
595	0.00	10.57	0.00					
615	0.00	52.91	0.00					
	Total:	1,551.28	2,787.82					
RECAP 1000 - Courthous	se Security							
Earnings: 15,121.36	Benefits:	0.00	Deductions:	1,551.28	Taxes:	2,135.45	Net Pay:	11,434.6
partment: 1101 - Unit	t Road							
		Total	Direct Deposits:	39,154.93				
		Total	Check Amounts:	1,417.98				
EARNINGS				TAXES				
Pay Code		Units	Pay Amount	Code		Subject To	Employee	Employe
112.5 - HOL PRIMARY		232.00	5,158.15	Federal W/H		47,609.79	3,179.82	0.0
165 Stipend w/RET		0.00	66.92	MC		50,199.30	727.89	727.8
FLOAT		64.00	1,404.09	SS		50,199.30	3,112.34	3,112.3
Hourly		1,497.00	32,701.28	Unemployment		51,595.22	0.00	0.3
PEO		224.00	4,895.92	onemployment		Total:	7,020.05	3,840.5
S		61.84	1,337.10			Total.	7,020.03	3,040.3
SAL		-7.00	2,360.10					
Vacation		175.16	3,866.18					
vacation	Total:	2,247.00	51,789.74					
			3					
DEDUCTIONS								
Code	Subject To	Employee	Employer					
400	51,789.74	2,589.51	2,796.61					
550	0.00	194.52	0.00					
580	0.00	16.83	0.00					
590	0.00	1,084.09	9,708.01					
595	0.00	41.51	0.00					
615	0.00 <b>Total:</b>	270.32 4,196.78	0.00 12,504.62					
BECAR 1101 Units P		,						
<b>RECAP 1101 - Unit Road</b> Earnings: 51,789.74		0.00	Deductions:	4,196.78	Taxes:	7,020.05	Net Pay:	40,572.9

Page 112 of **35** 1/3/2024 4:43:55 PM

Packet: PYPKT02893 - Payroll 12172023 thru 12302023 Payroll Set: 01 - Payroll Set 01

Department: 1102 - Vehicle Maintenance

			Direct Deposits: Check Amounts:	1,346.79 3,057.79				
EARNINGS				TAXES				
Pay Code		Units	Pay Amount	Code		Subject To	Employee	Employe
112.5 - HOL PRIMARY		24.00	549.29	Federal W/H		5,179.34	355.99	0.0
BEREAVEMENT		4.00	98.62	MC		5,453.99	79.09	79.0
FLOAT		16.00	367.03	SS		5,453.99	338.15	338.1
Hourly		150.00	3,390.04	Unemployment		5,462.68	0.00	0.0
PEO		24.00	549.29	, , , , , , , , , , , , , , , , , , , ,		Total:	773.23	417.2
S		2.00	45.57					
Vacation		20.00	493.08					
	Total:	240.00	5,492.92					
DEDUCTIONS								
Code	Subject To	Employee	Employer					
400	5,492.92	274.65	296.61					
550	0.00	30.24	0.00					
580	0.00	1.53	0.00					
590	0.00	0.00	1,144.62					
615	0.00	8.69	0.00					
	Total:	315.11	1,441.23					
RECAP 1102 - Vehicle Mai	ntenance							
Earnings: 5,492.92	Benefits:	0.00	Deductions:	315.11	Taxes:	773.23	Net Pay:	4,404.5
			Direct Deposits: Check Amounts:	1,394.61 1,535.82				
EARNINGS				TAXES				
Pay Code		Units	Pay Amount	Code		Subject To	Employee	Employ
112.5 - HOL PRIMARY		16.00	360.96	Federal W/H		3,373.45	168.09	0.0
FLOAT		8.00	190.16	MC		3,553.93	51.53	51.5
Hourly		92.00	2,031.99	SS		3,553.93	220.34	220.3
PEO		16.00	360.96	Unemployment		3,594.51	0.00	0.0
Vacation		28.00	665.56			Total:	439.96	271.8
	Total:	160.00	3,609.63					
DEDUCTIONS								
Code	Subject To	Employee	Employer					
400	3,609.63	180.48	194.92					
550	0.00	15.12	0.00					
580	0.00	3.06	0.00					
590	0.00	0.00	381.54					
595	0.00	4.02	0.00					
615	0.00	36.56	0.00					
	Total:	239.24	576.46					
RECAP 1103 - Fleet Maint	enance							
Earnings: 3,609.63	Benefits:	0.00	Deductions:	239.24	Taxes:	439.96	Net Pay:	2,930.4

Department: 2120 - County Treasurer

			Direct Deposits: Check Amounts:	4,578.90 0.00				
EARNINGS				TAXES				
Pay Code		Units	Pay Amount	Code		Subject To	Employee	Employ
112.5 - HOL PRIMARY		16.00	357.18	Federal W/H		5,387.78	364.28	0.0
165 Stipend w/RET		0.00	66.92	MC		5,751.92	83.40	83.
FLOAT		16.00	357.18	SS		5,751.92	356.61	356.
Hourly		88.00	1,907.04	Unemployment		6,067.47	0.00	0.
PEO		24.00	535.76	Offernployment		Total:	804.29	440.
S		8.00	207.30			Total:	004.23	440.
SAL		1.00	2,443.91					
Vacation		8.00	207.30					
vacation	Total:	161.00	6,082.59					
	iotai.	101.00	0,082.39					
DEDUCTIONS								
Code	Subject To	Employee	Employer					
400	6,082.59	304.14	328.46					
520	0.00	60.00	0.00					
550	0.00	15.12	0.00					
551	0.00	86.46	0.00					
580	0.00	4.59	0.00					
590	0.00	159.39	1,194.05					
595	0.00	6.35	0.00					
615	0.00	63.35	0.00					
	Total:	699.40	1,522.51					
RECAP 2120 - County Tre						575, 977575	000 000	
Earnings: 6,082.59	Benefits:	0.00	Deductions:	699.40	Taxes:	804.29	Net Pay:	4,578.
partment: 2130 - Cour	nty Auditor	Total I	Direct Deposits:	6,810.28				
			Check Amounts:	0.00				
EARNINGS				TAXES				
Pay Code		Units	Pay Amount	Code		Subject To	Employee	
112.5 - HOL PRIMARY								Employ
		32.00				8.287.73	803.02	
		32.00 0.00	1,011.06	Federal W/H		8,287.73 8,755.99	803.02 126.97	0.
165 Stipend w/RET		0.00	1,011.06 83.07	Federal W/H MC		8,755.99	126.97	0. 126.
165 Stipend w/RET Hourly		0.00 84.00	1,011.06 83.07 2,104.71	Federal W/H MC SS		8,755.99 8,755.99	126.97 542.87	0. 126. 542.
165 Stipend w/RET		0.00 84.00 34.00	1,011.06 83.07 2,104.71 0.00	Federal W/H MC		8,755.99 8,755.99 9,350.02	126.97 542.87 0.00	0. 126. 542. 0.
165 Stipend w/RET Hourly LWOP PEO		0.00 84.00 34.00 20.00	1,011.06 83.07 2,104.71 0.00 498.92	Federal W/H MC SS		8,755.99 8,755.99	126.97 542.87	0. 126. 542. 0.
165 Stipend w/RET Hourly LWOP PEO S		0.00 84.00 34.00 20.00 3.00	1,011.06 83.07 2,104.71 0.00 498.92 73.11	Federal W/H MC SS		8,755.99 8,755.99 9,350.02	126.97 542.87 0.00	0. 126. 542. 0.
165 Stipend w/RET Hourly LWOP PEO S SAL		0.00 84.00 34.00 20.00 3.00 -22.00	1,011.06 83.07 2,104.71 0.00 498.92 73.11 5,157.70	Federal W/H MC SS		8,755.99 8,755.99 9,350.02	126.97 542.87 0.00	0. 126. 542. 0.
165 Stipend w/RET Hourly LWOP PEO S	Total:	0.00 84.00 34.00 20.00 3.00	1,011.06 83.07 2,104.71 0.00 498.92 73.11	Federal W/H MC SS		8,755.99 8,755.99 9,350.02	126.97 542.87 0.00	0. 126. 542. 0.
165 Stipend w/RET Hourly LWOP PEO S SAL Vacation	Total:	0.00 84.00 34.00 20.00 3.00 -22.00 11.00	1,011.06 83.07 2,104.71 0.00 498.92 73.11 5,157.70 436.57	Federal W/H MC SS		8,755.99 8,755.99 9,350.02	126.97 542.87 0.00	0. 126. 542. 0.
165 Stipend w/RET Hourly LWOP PEO S SAL Vacation		0.00 84.00 34.00 20.00 3.00 -22.00 11.00 162.00	1,011.06 83.07 2,104.71 0.00 498.92 73.11 5,157.70 436.57 9,365.14	Federal W/H MC SS		8,755.99 8,755.99 9,350.02	126.97 542.87 0.00	0. 126. 542. 0.
165 Stipend w/RET Hourly LWOP PEO S SAL Vacation  DEDUCTIONS Code	Subject To	0.00 84.00 34.00 20.00 3.00 -22.00 11.00 162.00	1,011.06 83.07 2,104.71 0.00 498.92 73.11 5,157.70 436.57 9,365.14	Federal W/H MC SS		8,755.99 8,755.99 9,350.02	126.97 542.87 0.00	0. 126. 542. 0.
165 Stipend w/RET Hourly LWOP PEO S SAL Vacation  DEDUCTIONS Code 400	<b>Subject To</b> 9,365.14	0.00 84.00 34.00 20.00 3.00 -22.00 11.00 162.00 Employee 468.26	1,011.06 83.07 2,104.71 0.00 498.92 73.11 5,157.70 436.57 9,365.14 Employer 505.72	Federal W/H MC SS		8,755.99 8,755.99 9,350.02	126.97 542.87 0.00	0. 126. 542. 0.
165 Stipend w/RET Hourly LWOP PEO S SAL Vacation  DEDUCTIONS Code 400 550	<b>Subject To</b> 9,365.14 0.00	0.00 84.00 34.00 20.00 3.00 -22.00 11.00 162.00 Employee 468.26 15.12	1,011.06 83.07 2,104.71 0.00 498.92 73.11 5,157.70 436.57 9,365.14 Employer 505.72 0.00	Federal W/H MC SS		8,755.99 8,755.99 9,350.02	126.97 542.87 0.00	0. 126. 542. 0.
165 Stipend w/RET Hourly LWOP PEO S SAL Vacation  DEDUCTIONS Code 400 550 551	Subject To 9,365.14 0.00 0.00	0.00 84.00 34.00 20.00 3.00 -22.00 11.00 162.00 Employee 468.26 15.12 20.00	1,011.06 83.07 2,104.71 0.00 498.92 73.11 5,157.70 436.57 9,365.14 Employer 505.72 0.00 0.00	Federal W/H MC SS		8,755.99 8,755.99 9,350.02	126.97 542.87 0.00	0. 126. 542. 0.
165 Stipend w/RET Hourly LWOP PEO S SAL Vacation  DEDUCTIONS Code 400 550 551 580	Subject To 9,365.14 0.00 0.00 0.00	0.00 84.00 34.00 20.00 3.00 -22.00 11.00 162.00 Employee 468.26 15.12 20.00 4.59	1,011.06 83.07 2,104.71 0.00 498.92 73.11 5,157.70 436.57 9,365.14 Employer 505.72 0.00 0.00	Federal W/H MC SS		8,755.99 8,755.99 9,350.02	126.97 542.87 0.00	0. 126. 542. 0.
165 Stipend w/RET Hourly LWOP PEO S SAL Vacation  DEDUCTIONS Code 400 550 551 580 590	Subject To 9,365.14 0.00 0.00 0.00 0.00	0.00 84.00 34.00 20.00 3.00 -22.00 11.00 162.00 Employee 468.26 15.12 20.00 4.59 520.83	1,011.06 83.07 2,104.71 0.00 498.92 73.11 5,157.70 436.57 9,365.14 Employer 505.72 0.00 0.00 0.00 1,250.56	Federal W/H MC SS		8,755.99 8,755.99 9,350.02	126.97 542.87 0.00	0. 126. 542. 0.
165 Stipend w/RET Hourly LWOP PEO S SAL Vacation  DEDUCTIONS Code 400 550 551 580 590 595	Subject To 9,365.14 0.00 0.00 0.00 0.00 0.00	0.00 84.00 34.00 20.00 3.00 -22.00 11.00 162.00  Employee 468.26 15.12 20.00 4.59 520.83 8.26	1,011.06 83.07 2,104.71 0.00 498.92 73.11 5,157.70 436.57 9,365.14  Employer 505.72 0.00 0.00 0.00 1,250.56 0.00	Federal W/H MC SS		8,755.99 8,755.99 9,350.02	126.97 542.87 0.00	0. 126. 542. 0.
165 Stipend w/RET Hourly LWOP PEO S SAL Vacation  DEDUCTIONS Code 400 550 551 580 590	Subject To 9,365.14 0.00 0.00 0.00 0.00	0.00 84.00 34.00 20.00 3.00 -22.00 11.00 162.00 Employee 468.26 15.12 20.00 4.59 520.83	1,011.06 83.07 2,104.71 0.00 498.92 73.11 5,157.70 436.57 9,365.14  Employer 505.72 0.00 0.00 1,250.56 0.00 0.00	Federal W/H MC SS		8,755.99 8,755.99 9,350.02	126.97 542.87 0.00	0. 126. 542. 0.
165 Stipend w/RET Hourly LWOP PEO S SAL Vacation  DEDUCTIONS Code 400 550 551 580 590 595	Subject To 9,365.14 0.00 0.00 0.00 0.00 0.00	0.00 84.00 34.00 20.00 3.00 -22.00 11.00 162.00  Employee 468.26 15.12 20.00 4.59 520.83 8.26	1,011.06 83.07 2,104.71 0.00 498.92 73.11 5,157.70 436.57 9,365.14  Employer 505.72 0.00 0.00 0.00 1,250.56 0.00	Federal W/H MC SS		8,755.99 8,755.99 9,350.02	126.97 542.87 0.00	0. 126. 542. 0.
165 Stipend w/RET Hourly LWOP PEO S SAL Vacation  DEDUCTIONS Code 400 550 551 580 590 595	Subject To 9,365.14 0.00 0.00 0.00 0.00 0.00 0.00 Total:	0.00 84.00 34.00 20.00 3.00 -22.00 11.00 162.00  Employee 468.26 15.12 20.00 4.59 520.83 8.26 44.94	1,011.06 83.07 2,104.71 0.00 498.92 73.11 5,157.70 436.57 9,365.14  Employer 505.72 0.00 0.00 1,250.56 0.00 0.00	Federal W/H MC SS		8,755.99 8,755.99 9,350.02	126.97 542.87 0.00	Employ 0.0 126.0 542.0 0.0 669.0

Page 114 of **37** 1/3/2024 4:43:55 PM

Payroll Set: 01 - Payroll Set 01

### Department: 2140 - Tax Assessor-Collector

			Direct Deposits: Check Amounts:	9,149.21 0.00				
EARNINGS				TAXES				
Pay Code		Units	Pay Amount	Code		Subject To	Employee	Employe
112.5 - HOL PRIMARY		48.00	924.73	Federal W/H		10,726.84	701.53	0.0
165 Stipend w/RET		0.00	50.77	MC		11,432.22	165.77	165.7
Hourly		327.50	6,277.90	SS		11,432.22	708.80	708.8
LWOP		1.84	0.00	Unemployment		9,199.62	0.00	0.0
PEO		54.50	1,050.23	, ,		Total:	1,576.10	874.6
S		37.08	758.58				2977 <b>*</b> 2277 (170 - 170	
SAL		1.00	2,443.20					
Vacation		11.08	202.27					
	Total:	481.00	11,707.68					
DEDUCTIONS								
Code	Subject To	Employee	Employer					
400	11,707.68	585.38	632.21					
520	0.00	120.00	0.00					
550	0.00	45.36	0.00					
580	0.00	1.53	0.00					
590	0.00	159.39	2,720.21					
595	0.00	10.57	0.00					
	0.00	60.14	0.00					
615	Total:	982.37	3,352.42					
RECAP 2140 - Tax Assess	sor-Collector							
Earnings: 11,707.68	Benefits:	0.00	Deductions:	982.37	Taxes:	1,576.10	Net Pay:	9,149.
artment: 2150 - Cou	nty Clerk	Total I	Direct Deposits:	11.334.25				
artment: 2150 - Cou	nty Clerk		Direct Deposits: Check Amounts:	11,334.25 0.00				
artment: 2150 - Cou	nty Clerk							
	nty Clerk			0.00		Subject To	Employee	Employ
EARNINGS	nty Clerk	Total (	Check Amounts:	0.00 TAXES		Subject To 13,045.25	Employee 631.02	-
EARNINGS Pay Code	nty Clerk	Total (	Check Amounts:	0.00 TAXES Code				0.
EARNINGS Pay Code 112.5 - HOL PRIMARY	nty Clerk	Units 64.00	Pay Amount 1,186.84	0.00  TAXES  Code  Federal W/H		13,045.25	631.02	0. 200.
EARNINGS Pay Code 112.5 - HOL PRIMARY Hourly	nty Clerk	Units 64.00 403.75	Pay Amount 1,186.84 7,417.96	0.00  TAXES  Code  Federal W/H  MC		13,045.25 13,820.89	631.02 200.41	0. 200. 856.
EARNINGS Pay Code 112.5 - HOL PRIMARY Hourly PEO	nty Clerk	Units 64.00 403.75 128.00	Pay Amount 1,186.84 7,417.96 2,373.66 296.77 2,444.63	0.00  TAXES  Code  Federal W/H  MC  SS		13,045.25 13,820.89 13,820.89	631.02 200.41 856.89	0. 200. 856. 0.
EARNINGS Pay Code 112.5 - HOL PRIMARY Hourly PEO S	nty Clerk	Units 64.00 403.75 128.00 16.00 1.00 28.25	Pay Amount 1,186.84 7,417.96 2,373.66 296.77 2,444.63 593.09	0.00  TAXES  Code  Federal W/H  MC  SS		13,045.25 13,820.89 13,820.89 11,798.50	631.02 200.41 856.89 0.00	0. 200. 856. 0.
EARNINGS Pay Code 112.5 - HOL PRIMARY Hourly PEO S SAL	nty Clerk	Units 64.00 403.75 128.00 16.00 1.00	Pay Amount 1,186.84 7,417.96 2,373.66 296.77 2,444.63	0.00  TAXES  Code  Federal W/H  MC  SS		13,045.25 13,820.89 13,820.89 11,798.50	631.02 200.41 856.89 0.00	0. 200. 856. 0.
EARNINGS Pay Code 112.5 - HOL PRIMARY Hourly PEO S SAL	Total:	Units 64.00 403.75 128.00 16.00 1.00 28.25 641.00	Pay Amount 1,186.84 7,417.96 2,373.66 296.77 2,444.63 593.09 14,312.95	0.00  TAXES  Code  Federal W/H  MC  SS		13,045.25 13,820.89 13,820.89 11,798.50	631.02 200.41 856.89 0.00	0. 200. 856. 0.
EARNINGS Pay Code 112.5 - HOL PRIMARY Hourly PEO S SAL Vacation	Total: Subject To	Units 64.00 403.75 128.00 16.00 1.00 28.25 641.00	Pay Amount 1,186.84 7,417.96 2,373.66 296.77 2,444.63 593.09 14,312.95  Employer	0.00  TAXES  Code  Federal W/H  MC  SS		13,045.25 13,820.89 13,820.89 11,798.50	631.02 200.41 856.89 0.00	0. 200. 856. 0.
EARNINGS Pay Code 112.5 - HOL PRIMARY Hourly PEO S SAL Vacation  DEDUCTIONS	Total:	Units 64.00 403.75 128.00 16.00 1.00 28.25 641.00 Employee 715.64	Pay Amount 1,186.84 7,417.96 2,373.66 296.77 2,444.63 593.09 14,312.95	0.00  TAXES  Code  Federal W/H  MC  SS		13,045.25 13,820.89 13,820.89 11,798.50	631.02 200.41 856.89 0.00	0. 200. 856. 0.
EARNINGS Pay Code 112.5 - HOL PRIMARY Hourly PEO S SAL Vacation  DEDUCTIONS Code	Total: Subject To	Units 64.00 403.75 128.00 16.00 1.00 28.25 641.00	Pay Amount 1,186.84 7,417.96 2,373.66 296.77 2,444.63 593.09 14,312.95  Employer	0.00  TAXES  Code  Federal W/H  MC  SS		13,045.25 13,820.89 13,820.89 11,798.50	631.02 200.41 856.89 0.00	0. 200. 856. 0.
EARNINGS Pay Code 112.5 - HOL PRIMARY Hourly PEO S SAL Vacation  DEDUCTIONS Code 400	Total: Subject To 14,312.95	Units 64.00 403.75 128.00 16.00 1.00 28.25 641.00 Employee 715.64	Pay Amount 1,186.84 7,417.96 2,373.66 296.77 2,444.63 593.09 14,312.95  Employer 772.92	0.00  TAXES  Code  Federal W/H  MC  SS		13,045.25 13,820.89 13,820.89 11,798.50	631.02 200.41 856.89 0.00	0. 200. 856. 0.
EARNINGS Pay Code 112.5 - HOL PRIMARY Hourly PEO S SAL Vacation  DEDUCTIONS Code 400 520	Total:  Subject To 14,312.95 0.00	Units 64.00 403.75 128.00 16.00 1.00 28.25 641.00 Employee 715.64 60.00	Pay Amount 1,186.84 7,417.96 2,373.66 296.77 2,444.63 593.09 14,312.95  Employer 772.92 0.00	0.00  TAXES  Code  Federal W/H  MC  SS		13,045.25 13,820.89 13,820.89 11,798.50	631.02 200.41 856.89 0.00	0. 200. 856. 0.
EARNINGS Pay Code 112.5 - HOL PRIMARY Hourly PEO S SAL Vacation  DEDUCTIONS Code 400 520 550	Total:  Subject To 14,312.95 0.00 0.00	Units 64.00 403.75 128.00 16.00 1.00 28.25 641.00  Employee 715.64 60.00 84.94	Pay Amount 1,186.84 7,417.96 2,373.66 296.77 2,444.63 593.09 14,312.95  Employer 772.92 0.00 0.00	0.00  TAXES  Code  Federal W/H  MC  SS		13,045.25 13,820.89 13,820.89 11,798.50	631.02 200.41 856.89 0.00	0. 200. 856. 0.
EARNINGS Pay Code 112.5 - HOL PRIMARY Hourly PEO S SAL Vacation  DEDUCTIONS Code 400 520 550 551	Total:  Subject To 14,312.95 0.00 0.00 0.00	Units 64.00 403.75 128.00 16.00 1.00 28.25 641.00  Employee 715.64 60.00 84.94 133.05	Pay Amount 1,186.84 7,417.96 2,373.66 296.77 2,444.63 593.09 14,312.95  Employer 772.92 0.00 0.00 0.00	0.00  TAXES  Code  Federal W/H  MC  SS		13,045.25 13,820.89 13,820.89 11,798.50	631.02 200.41 856.89 0.00	0. 200. 856. 0.
EARNINGS Pay Code 112.5 - HOL PRIMARY Hourly PEO S SAL Vacation  DEDUCTIONS Code 400 520 550 551 580 590	Total:  Subject To 14,312.95 0.00 0.00 0.00 0.00	Units 64.00 403.75 128.00 16.00 1.00 28.25 641.00  Employee 715.64 60.00 84.94 133.05 9.18	Pay Amount 1,186.84 7,417.96 2,373.66 296.77 2,444.63 593.09 14,312.95  Employer 772.92 0.00 0.00 0.00 0.00 0.00	0.00  TAXES  Code  Federal W/H  MC  SS		13,045.25 13,820.89 13,820.89 11,798.50	631.02 200.41 856.89 0.00	0. 200. 856. 0.
EARNINGS Pay Code 112.5 - HOL PRIMARY Hourly PEO S SAL Vacation  DEDUCTIONS Code 400 520 550 551 580 590 595	Total:  Subject To 14,312.95 0.00 0.00 0.00 0.00 0.00	Units 64.00 403.75 128.00 16.00 1.00 28.25 641.00  Employee 715.64 60.00 84.94 133.05 9.18 159.39	Pay Amount 1,186.84 7,417.96 2,373.66 296.77 2,444.63 593.09 14,312.95  Employer 772.92 0.00 0.00 0.00 0.00 3,101.75	0.00  TAXES  Code  Federal W/H  MC  SS		13,045.25 13,820.89 13,820.89 11,798.50	631.02 200.41 856.89 0.00	0. 200. 856. 0.
EARNINGS Pay Code 112.5 - HOL PRIMARY Hourly PEO S SAL Vacation  DEDUCTIONS Code 400 520 550 551 580 590 595 610	Total:  Subject To 14,312.95 0.00 0.00 0.00 0.00 0.00 0.00	Units 64.00 403.75 128.00 16.00 1.00 28.25 641.00  Employee 715.64 60.00 84.94 133.05 9.18 159.39 19.01	Pay Amount  1,186.84 7,417.96 2,373.66 296.77 2,444.63 593.09 14,312.95  Employer 772.92 0.00 0.00 0.00 0.00 3,101.75 0.00	0.00  TAXES  Code  Federal W/H  MC  SS		13,045.25 13,820.89 13,820.89 11,798.50	631.02 200.41 856.89 0.00	0. 200. 856. 0.
EARNINGS Pay Code 112.5 - HOL PRIMARY Hourly PEO S SAL Vacation  DEDUCTIONS Code 400 520 550 551 580 590 595	Total:  Subject To 14,312.95 0.00 0.00 0.00 0.00 0.00 0.00 0.00 0	Units 64.00 403.75 128.00 16.00 1.00 28.25 641.00  Employee 715.64 60.00 84.94 133.05 9.18 159.39 19.01 13.50	Pay Amount 1,186.84 7,417.96 2,373.66 296.77 2,444.63 593.09 14,312.95  Employer 772.92 0.00 0.00 0.00 0.00 0.00 3,101.75 0.00 0.00	0.00  TAXES  Code  Federal W/H  MC  SS		13,045.25 13,820.89 13,820.89 11,798.50	631.02 200.41 856.89 0.00	Employ 0.0 200.0 856.0 0.0 1,057.0
EARNINGS Pay Code 112.5 - HOL PRIMARY Hourly PEO S SAL Vacation  DEDUCTIONS Code 400 520 550 551 580 590 595 610	Total:  Subject To 14,312.95 0.00 0.00 0.00 0.00 0.00 0.00 0.00 Total:	Units 64.00 403.75 128.00 16.00 1.00 28.25 641.00  Employee 715.64 60.00 84.94 133.05 9.18 159.39 19.01 13.50 95.67	Pay Amount 1,186.84 7,417.96 2,373.66 296.77 2,444.63 593.09 14,312.95  Employer 772.92 0.00 0.00 0.00 0.00 3,101.75 0.00 0.00 0.00 0.00	0.00  TAXES  Code  Federal W/H  MC  SS		13,045.25 13,820.89 13,820.89 11,798.50	631.02 200.41 856.89 0.00	0. 200. 856. 0.

### Department: 3000 - County Clerk

			Direct Deposits:	1,148.72				
		Total (	Check Amounts:	0.00				
EARNINGS				TAXES				
Pay Code		Units	Pay Amount	Code		Subject To	Employee	Employe
112.5 - HOL PRIMARY		8.00	142.80	Federal W/H		1,341.48	84.67	0.0
FLOAT		8.00	142.80	MC		1,412.88	20.49	20.4
Hourly		32.00	571.20	SS		1,412.88	87.60	87.6
PEO		16.00	285.60	Unemployment		1,412.88	0.00	0.0
S		7.00	124.95			Total:	192.76	108.1
Vacation		9.00	160.65					
	Total:	80.00	1,428.00					
DEDUCTIONS								
Code	Subject To	Employee	Employer					
400	1,428.00	71.40	77.11					
550	0.00	15.12	0.00					
	0.00	0.00	381.54					
590								
	Total:	86.52	458.65					
RECAP 3000 - County Cle Earnings: 1,428.00	erk Benefits:	0.00	Deductions:	86.52	Taxes:	192.76	Net Pay:	1,148.7
Larnings. 1,428.00	benefits.	0.00	Deductions:	80.52	Taxes:	192.76	Net Pay:	1,146.7
artment: 3200 - Dist	rict Attorney							
		Total [	Direct Deposits:	30,181.26				
		Total (	Check Amounts:	31.97				
EARNINGS				TAXES				
Pay Code		Units	Pay Amount	Code		Subject To	Employee	Employe
112.5 - HOL PRIMARY		112.00	3,468.80	Federal W/H		37,315.71	4,081.68	0.0
165 Stipend w/RET		0.00	50.77	MC		39,367.44	570.83	570.8
ADA Supplement		0.00	1,121.67	SS		39,367.44	2,440.79	2,440.7
ADA/ETF Stipend		0.00	4,008.71	Unemployment		34,582.71	0.00	0.2
DA Staff Supplement		0.00	994.19			Total:	7,093.30	3,011.8
Hourly		343.50	7,856.99					
PEO		112.00	2,526.19					
S		16.50	325.75					
SAL		-89.00	18,294.14					
Vacation		72.00	2,215.99					
	Total:	567.00	40,863.20					
DEDUCTIONS								
Code	Subject To	Employee	Employer					
400	39,834.39	1,991.73	2,151.06					
	0.00	60.00	0.00					
520								
550	0.00	121.30	0.00					
551	0.00	346.12	0.00					
580	0.00	9.18	0.00					
590	0.00	882.04	5,503.99					
595	0.00	23.12	0.00					
615	0.00	123.18	0.00					
	Total:	3,556.67	7,655.05					
	TOtal:	3,330.07	7,033.03					
RECAP 3200 - District At		3,330.07	7,055.05					

Page 116 of **39** 1/3/2024 4:43:55 PM

Packet: PYPKT02893 - Payroll 12172023 thru 12302023

Payroll Set: 01 - Payroll Set 01

### Department: 3201 - Environmental Task Force

			Direct Deposits: Check Amounts:	6,908.50 0.00				
EARNINGS				TAXES				
Pay Code		Units	Pay Amount	Code		Subject To	Employee	Employe
112.5 - HOL PRIMARY		32.00	846.94	Federal W/H		8,362.01	774.24	0.0
165 Stipend w/RET		0.00	85.39	MC		8,819.48	127.88	127.8
ADA/ETF Stipend		0.00	519.66	SS				
		232.00				8,819.48	546.80	546.8
Hourly PEO			6,198.95	Unemployment		8,552.12	0.00	0.0
		56.00	1,423.51			Total:	1,448.92	674.7
Uniform	Total:	0.00 320.00	75.00 9,149.45					
	Total.	320.00	9,149.43					
DEDUCTIONS								
Code	Subject To	Employee	Employer					
400	9,149.45	457.47	494.07					
550	0.00	77.67	0.00					
551	0.00	50.00	0.00					
580	0.00	4.59	0.00					
590	0.00	159.39	1,194.05					
595	0.00	6.35	0.00					
615	0.00	36.56	0.00					
013	Total:	792.03	1,688.12					
RECAP 3201 - Environm	ental Task Force							
Earnings: 9,149.45		0.00	Deductions:	792.03	Taxes:	1,448.92	Net Pay:	6,908.5
artment: 3220 - Dist	rict Clerk							
			Direct Deposits: Check Amounts:	9,587.60 0.00				
EARNINGS				TAXES				
Pay Code		Units	Pay Amount	Code		Subject To	Employee	Employ
112.5 - HOL PRIMARY		48.00	932.36	Federal W/H		11,592.86	1,066.16	0.0
Hourly		266.00	5,146.79	MC		12,215.56	177.13	
acara managa M				11.10				1//
LWOP				SS				
LWOP PEO		6.00	0.00	SS Unemployment		12,215.56	757.38	757.3
PEO		6.00 140.00	0.00 2,719.67	SS Unemployment		12,215.56 8,519.12	757.38 0.00	757.3 0.0
		6.00	0.00 2,719.67 319.85			12,215.56	757.38	757.3 0.0
PEO S		6.00 140.00 16.00	0.00 2,719.67			12,215.56 8,519.12	757.38 0.00	757.3 0.0
PEO S SAL Vacation		6.00 140.00 16.00 1.00 4.00	0.00 2,719.67 319.85 2,444.80 86.53			12,215.56 8,519.12	757.38 0.00	757.3 0.0
PEO S SAL	Total:	6.00 140.00 16.00 1.00	0.00 2,719.67 319.85 2,444.80			12,215.56 8,519.12	757.38 0.00	757.3 0.0
PEO S SAL Vacation VAC-PAYOUT	Total:	6.00 140.00 16.00 1.00 4.00 43.92	0.00 2,719.67 319.85 2,444.80 86.53 804.18			12,215.56 8,519.12	757.38 0.00	757.3 0.0
PEO S SAL Vacation VAC-PAYOUT		6.00 140.00 16.00 1.00 4.00 43.92 524.92	0.00 2,719.67 319.85 2,444.80 86.53 804.18 12,454.18			12,215.56 8,519.12	757.38 0.00	757.3 0.0
PEO S SAL Vacation VAC-PAYOUT DEDUCTIONS Code	Subject To	6.00 140.00 16.00 1.00 4.00 43.92 524.92	0.00 2,719.67 319.85 2,444.80 86.53 804.18 12,454.18			12,215.56 8,519.12	757.38 0.00	757.3 0.0
PEO S SAL Vacation VAC-PAYOUT  DEDUCTIONS Code 400	<b>Subject To</b> 12,454.18	6.00 140.00 16.00 1.00 4.00 43.92 524.92 Employee 622.70	0.00 2,719.67 319.85 2,444.80 86.53 804.18 12,454.18 <b>Employer</b> 672.52			12,215.56 8,519.12	757.38 0.00	757.3 0.0
PEO S SAL Vacation VAC-PAYOUT  DEDUCTIONS Code 400 550	Subject To 12,454.18 0.00	6.00 140.00 16.00 1.00 4.00 43.92 524.92 Employee 622.70 43.86	0.00 2,719.67 319.85 2,444.80 86.53 804.18 12,454.18 Employer 672.52 0.00			12,215.56 8,519.12	757.38 0.00	757.3 0.0
PEO S SAL Vacation VAC-PAYOUT  DEDUCTIONS Code 400 550 551	Subject To 12,454.18 0.00 0.00	6.00 140.00 16.00 1.00 4.00 43.92 524.92 Employee 622.70 43.86 103.84	0.00 2,719.67 319.85 2,444.80 86.53 804.18 12,454.18  Employer 672.52 0.00 0.00			12,215.56 8,519.12	757.38 0.00	757.3 0.0
PEO S SAL Vacation VAC-PAYOUT  DEDUCTIONS Code 400 550 551 580	Subject To 12,454.18 0.00 0.00 0.00	6.00 140.00 16.00 1.00 4.00 43.92 524.92 <b>Employee</b> 622.70 43.86 103.84 4.59	0.00 2,719.67 319.85 2,444.80 86.53 804.18 12,454.18  Employer 672.52 0.00 0.00 0.00			12,215.56 8,519.12	757.38 0.00	757.3 0.0
PEO S SAL Vacation VAC-PAYOUT  DEDUCTIONS Code 400 550 551 580 590	Subject To 12,454.18 0.00 0.00 0.00 0.00	6.00 140.00 16.00 1.00 4.00 43.92 524.92 Employee 622.70 43.86 103.84 4.59 0.00	0.00 2,719.67 319.85 2,444.80 86.53 804.18 12,454.18  Employer 672.52 0.00 0.00 0.00 1,907.70			12,215.56 8,519.12	757.38 0.00	757.3 0.0
PEO S SAL Vacation VAC-PAYOUT  DEDUCTIONS Code 400 550 551 580 590 595	Subject To 12,454.18 0.00 0.00 0.00 0.00 0.00	6.00 140.00 16.00 1.00 4.00 43.92 524.92 Employee 622.70 43.86 103.84 4.59 0.00 10.55	0.00 2,719.67 319.85 2,444.80 86.53 804.18 12,454.18  Employer 672.52 0.00 0.00 0.00 1,907.70 0.00			12,215.56 8,519.12	757.38 0.00	757.3 0.0
PEO S SAL Vacation VAC-PAYOUT  DEDUCTIONS Code 400 550 551 580 590	Subject To 12,454.18 0.00 0.00 0.00 0.00	6.00 140.00 16.00 1.00 4.00 43.92 524.92 Employee 622.70 43.86 103.84 4.59 0.00	0.00 2,719.67 319.85 2,444.80 86.53 804.18 12,454.18  Employer 672.52 0.00 0.00 0.00 1,907.70			12,215.56 8,519.12	757.38 0.00	757.3 0.0
PEO S SAL Vacation VAC-PAYOUT  DEDUCTIONS Code 400 550 551 580 590 595	Subject To 12,454.18 0.00 0.00 0.00 0.00 0.00	6.00 140.00 16.00 1.00 4.00 43.92 524.92 Employee 622.70 43.86 103.84 4.59 0.00 10.55	0.00 2,719.67 319.85 2,444.80 86.53 804.18 12,454.18  Employer 672.52 0.00 0.00 0.00 1,907.70 0.00			12,215.56 8,519.12	757.38 0.00	757.3 0.0
PEO S SAL Vacation VAC-PAYOUT  DEDUCTIONS Code 400 550 551 580 590 595	Subject To 12,454.18 0.00 0.00 0.00 0.00 0.00 0.00 Total:	6.00 140.00 16.00 1.00 4.00 43.92 524.92 Employee 622.70 43.86 103.84 4.59 0.00 10.55 80.37	0.00 2,719.67 319.85 2,444.80 86.53 804.18 12,454.18  Employer 672.52 0.00 0.00 0.00 1,907.70 0.00 0.00			12,215.56 8,519.12	757.38 0.00	177.1 757.3 0.0 934.5

Department: 3230 - District Judge

			Direct Deposits: Check Amounts:	6,887.60 0.00				
EARNINGS				TAXES				
Pay Code		Units	Pay Amount	Code		Subject To	Employee	Employer
112.5 - HOL PRIMARY		16.00	578.46	Federal W/H		8,058.46	510.91	0.00
FLOAT		8.00	198.08			8,606.93	124.79	124.79
Hourly		47.00	1,163.70	MC SS		8,606.93	533.63	533.63
PEO		8.00	1,163.70			7,308.18	0.00	0.04
S		5.00	123.80	Unemployment		7,508.18 <b>Total</b> :	1,169.33	658.46
SAL		-36.00	4,896.67			Total.	1,109.33	036.40
Vacation		40.00	1,810.75					
Vacation	Total:	88.00	8,969.54					
	Total.	88.00	0,505.54					
DEDUCTIONS								
Code	Subject To	Employee	Employer					
400	8,969.54	448.47	484.36					
520	0.00	100.00	0.00					
550	0.00	30.58	0.00					
551	0.00	76.92	0.00					
580	0.00	1.53	0.00					
590	0.00	159.39	812.51					
595	0.00	4.24	0.00					
615	0.00	91.48	0.00					
	Total:	912.61	1,296.87					
RECAP 3230 - District Jud	døe.							
Earnings: 8,969.54	Benefits:	0.00	Deductions:	912.61	Taxes:	1,169.33	Net Pay:	6,887.60
artment: 3240 - Cour	nty Court Law							
			Direct Deposits:	8,924.87				
		Total	Check Amounts:	0.00				
EARNINGS				TAXES				
Pay Code		Units	Pay Amount	Code		Subject To	Employee	Employe
112.5 - HOL PRIMARY		16.00	579.83	Federal W/H		11,067.30	1,244.64	0.0
165 Stipend w/RET		0.00	34.62	MC		11,676.01	169.29	169.29
Jud Stip		1.00	3,230.77	SS		11,676.01	723.91	723.9
SAL	733 2	-13.00	8,329.05	Unemployment		5,767.70	0.00	0.0
	Total:	4.00	12,174.27			Total:	2,137.84	893.2
DEDUCTIONS								
Code	Subject To	Employee	Employer					
400	12,174.27	608.71	657.41					
550	0.00	45.70	0.00					
551	0.00	56.15	0.00					
580	0.00	4.59	0.00					
590	0.00	318.78	1,243.48					
595	0.00	16.72	0.00					
615	0.00	60.91	0.00					
013	Total:	1,111.56	1,900.89					
		-,-11.00	_,_ 30.03					
RECAP 3240 - County Co	urt Law							
Earnings: 12,174.27	Benefits:	0.00	Deductions:	1,111.56	Taxes:	2,137.84	Net Pay:	8,924.87

Page 118 of **41** 1/3/2024 4:43:55 PM

Packet: PYPKT02893 - Payroll 12172023 thru 12302023 Payroll Set: 01 - Payroll Set 01

Department: 3251 - JP Prect. 1

			Direct Deposits: Check Amounts:	3,581.96 0.00				
		Total	check Amounts.					
EARNINGS		1000		TAXES				100
Pay Code		Units	Pay Amount	Code		Subject To	Employee	Employ
112.5 - HOL PRIMARY		16.00	288.84	Federal W/H		4,365.01	353.18	0.0
Hourly		136.00	2,445.91	MC		4,618.87	66.97	66.
S		8.00	153.65	SS		4,618.87	286.37	286
SAL		1.00	2,188.77	Unemployment		2,888.40	0.00	0.
	Total:	161.00	5,077.17			Total:	706.52	353.
DEDUCTIONS								
Code	Subject To	Employee	Employer					
400	5,077.17	253.86	274.16					
550	0.00	31.15	0.00					
551	0.00	188.45	0.00					
560	0.00	75.00	0.00					
580	0.00	1.53	0.00					
590	0.00	159.39	1,194.05					
595	0.00	6.24	0.00					
	0.00	73.07	0.00					
615	Total:	788.69	1,468.21					
	Total:	788.09	1,400.21					
<b>RECAP 3251 - JP Prect. 1</b> Earnings: 5,077.17	Benefits:	0.00	Deductions:	788.69	Taxes:	706.52	Net Pay:	3,581.
artment: 3252 - JP Pre	- C Z	Total I	Direct Deposits:	4,031.15				
			Check Amounts:	0.00				
EARNINGS				TAXES				
Pay Code		Units	Pay Amount	Code		Subject To	Employee	Employ
112.5 - HOL PRIMARY		16.00	301.89	Federal W/H		4,841.24	401.73	0.0
Hourly		96.00	1,811.33	MC		5,101.63	73.97	73.9
PEO		48.00	905.67	SS		5,101.63	316.30	316.
SAL		1.00	2,188.77	Unemployment		2,988.31	0.00	0.
	Total:	161.00	5,207.66			Total:	792.00	390.
DEDUCTIONS								
Code	Subject To	Employee	Employer					
	Subject To 5,207.66	Employee 260.39	Employer 281.21					
Code 400		260.39	San					
<b>Code</b> 400 550	5,207.66 0.00	260.39 61.16	281.21 0.00					
<b>Code</b> 400 550 580	5,207.66 0.00 0.00	260.39 61.16 4.59	281.21 0.00 0.00					
<b>Code</b> 400 550 580 590	5,207.66 0.00 0.00 0.00	260.39 61.16 4.59 0.00	281.21 0.00 0.00 1,144.62					
<b>Code</b> 400 550 580 590	5,207.66 0.00 0.00 0.00 0.00	260.39 61.16 4.59 0.00 2.11	281.21 0.00 0.00 1,144.62 0.00					
<b>Code</b> 400 550 580 590 610	5,207.66 0.00 0.00 0.00 0.00 0.00	260.39 61.16 4.59 0.00 2.11 13.50	281.21 0.00 0.00 1,144.62 0.00 0.00					
<b>Code</b> 400 550 580 590	5,207.66 0.00 0.00 0.00 0.00 0.00 0.00	260.39 61.16 4.59 0.00 2.11 13.50 42.76	281.21 0.00 0.00 1,144.62 0.00 0.00					
<b>Code</b> 400 550 580 590 610	5,207.66 0.00 0.00 0.00 0.00 0.00	260.39 61.16 4.59 0.00 2.11 13.50	281.21 0.00 0.00 1,144.62 0.00 0.00					
<b>Code</b> 400 550 580 590 610	5,207.66 0.00 0.00 0.00 0.00 0.00 0.00	260.39 61.16 4.59 0.00 2.11 13.50 42.76	281.21 0.00 0.00 1,144.62 0.00 0.00	384.51	Taxes:	792.00	Net Pay:	4,031.

Packet: PYPKT02893 - Payroll 12172023 thru 12302023

Payroll Set: 01 - Payroll Set 01

Department: 3253 - JP Prect. 3

112.5 - HOL PRIMARY				Direct Deposits:	3,819.84				
Pay Code			Total (	Check Amounts:	0.00				
1112.5-10.1 PRIMARY	EARNINGS				TAXES				
165 Stipend w/RET	Pay Code		Units	Pay Amount	Code		Subject To	Employee	Employe
Hourly   104,00	112.5 - HOL PRIMARY		16.00	301.89	Federal W/H		4,709.77	506.52	0.0
PEO	165 Stipend w/RET		0.00	34.62	MC		4,971.89	72.09	72.0
Total	Hourly		104.00	1,962.28	SS		4,971.89	308.26	308.2
Total   161.00   5,242.28	PEO		40.00	754.72	Unemployment		2,988.65	0.00	0.0
Code	SAL		1.00	2,188.77			Total:	886.87	380.3
Code         Subject To         Employee         Employer           400         5,242,28         262,12         283,08           550         0,00         30,24         0.00           580         0,00         30,06         0.00           595         0,00         72,30         0.00           615         0,00         72,30         0.00           Total:         535,57         1,477,13           Taxes:         886,87         Net Pay:         3,819		Total:	161.00	5,242.28					
400 5,242.28 262.12 283.08 550 0.00 30.24 0.00 550 0.00 30.24 0.00 550 0.00 30.6 0.00 550 0.00 30.6 0.00 550 0.00 159.39 1,194.05 555 0.00 8.46 0.00 615 0.00 72.30 72.30 72.3	DEDUCTIONS								
400 5,242.28 262.12 283.08 550 0.00 30.24 0.00 550 0.00 30.24 0.00 550 0.00 30.6 0.00 550 0.00 30.6 0.00 550 0.00 159.39 1,194.05 555 0.00 8.46 0.00 615 0.00 72.30 72.30 72.3	Code	Subject To	Employee	Employer					
Second   S				Secret Secret					
580									
590 0.00 159.39 1,194.05 595 0.00 8.46 0.00 615 0.00 7total: 535.57 1,477.13  RECAP 3253-JP Prect. 3  Earnings: 5,242.28 Benefits: 0.00 Deductions: 535.57 Taxes: 886.87 Net Pay: 3,819.  artment: 3254 - JP Prect. 4  Total Direct Deposits: 2,796.11 Total Check Amounts: 0.00  EARNINGS  Pay Code Units Pay Amount Code Subject To Employee Employe 112.5 - HOL PRIMARY 8.00 152.40 Federal W/H 3,293.90 228.41 0.01 165 Stipend w/RET 0.00 34.62 MC 3,481.27 50.48 50. 1610 1 20.00 228.60 Total: 1,508.86 0.00 0.00  PEO 12.00 228.60 Unemployment 1,508.86 0.00 0.00 PEO 12.00 3,747.37 187.37 202.35 SAL Total: 81.00 3,747.37  DEDUCTIONS  Code Subject To Employee Employer 1,508.86 0.00 0.00 590 0.00 45.70 0.00 590 0.00 45.70 0.00 590 0.00 6.35 0.00 590 0.00 6.35 0.00 590 0.00 6.46.60 0.00 590 0.00 6.4									
Second									
## RECAP 3253 - JP Prect. 3  ## RECAP 3253 - JP Prect. 3  ## Earnings: 5,242.28 Benefits: 0.00 Deductions: 535.57 Taxes: 886.87 Net Pay: 3,819.  ## Arment: 3254 - JP Prect. 4  ## Total Direct Deposits: 2,796.11    Total Check Amounts: 0.00   Taxes: 886.87   Taxes: 886.87   Taxes: 886.87   Taxes: 3,819.  ## Arment: 3254 - JP Prect. 4  ## Total Direct Deposits: 2,796.11    Total Check Amounts: 0.00   Taxes: 886.87   Taxes: 886.8									
Total: 535.57   1,477.13									
Earnings: \$,242.28 Benefits: 0.00 Deductions: \$35.57 Taxes: 886.87 Net Pay: 3,819.48  artment: \$254 - JP Prect. 4  Total Direct Deposits: 2,796.11 Total Check Amounts: 0.00  EARNINGS Pay Code Units Pay Amount Code Subject To Employee Employer 112.5- HOL PRIMARY 0.00 34.62 MC 3,481.27 50.48 50. FLOAT 8.00 152.40 Federal W/H 3,293.90 228.41 0.01 165 Stipend W/RET 0.00 34.62 MC 3,481.27 50.48 50. FLOAT 8.00 152.40 SS 3,481.27 215.84 215.84 Hourly 52.00 990.58 Unemployment 1,508.86 0.00 0.00 PEO 12.00 2,188.77 Total: 81.00 3,747.37  DEDUCTIONS  Code Subject To Employee Employer 400 3,747.37 187.37 202.35 550 0.00 45.70 0.00 580 0.00 45.70 0.00 580 0.00 3.06 0.00 590 0.00 6.35 0.000 590 0.00 6.35 0.000 615 0.000 54.66 0.000 Total: 456.53 1,014.86  RECAP 3254-JP Prect. 4	013								
Earnings:         5,242.28         Benefits:         0.00         Deductions:         535.57         Taxes:         886.87         Net Pay:         3,819.           artment:         3254 - JP Prect. 4           Total Direct Deposits:         2,796.11         Code         Subject To         Employee         Employee         Employee         Employee         Employer         Employer </td <td>RECAP 3253 - JP Prect. 3</td> <td></td> <td></td> <td></td> <td></td> <td></td> <td></td> <td></td> <td></td>	RECAP 3253 - JP Prect. 3								
Total Direct Deposits: 2,796.11 Total Check Amounts: 0.00  EARNINGS Pay Code Units Pay Amount Code Subject To Employee Employer 112.5 - HOL PRIMARY 8.00 152.40 Federal W/H 3,293.90 228.41 0.01 165 Stipend w/RET 0.00 34.62 MC 3,481.27 50.48 50. FLOAT 8.00 152.40 SS 3,481.27 215.48 215.33 Hourly 52.00 990.58 Unemployment 1,508.86 0.00 0.00 PEO 12.00 228.60 Total: 494.73 266. SAL 1.00 2,188.77 Total: 81.00 3,747.37  DEDUCTIONS  Code Subject To Employee Employer 400 3,747.37 187.37 202.35 550 0.00 45.70 0.00 580 0.00 159.39 812.51 595 0.00 6.35 0.00 615 0.00 54.66 0.00 Total: 456.53 1,014.86  RECAP 3254-JP Prect. 4		Benefits:	0.00	Deductions:	535.57	Taxes:	886.87	Net Pay:	3.819.8
Pay Code         Units         Pay Amount         Code         Subject To         Employee         Employe           112.5 - HOL PRIMARY         8.00         152.40         Federal W/H         3,293.90         228.41         0.01           165 Stipend w/RET         0.00         34.62         MC         3,481.27         50.48         50.           FLOAT         8.00         152.40         SS         3,481.27         215.84         215.           Hourly         52.00         990.58         Unemployment         1,508.86         0.00         0.0           PEO         12.00         228.60         Total:         494.73         266.           SAL         1.00         2,188.77         Total:         494.73         266.           DEDUCTIONS           Code         Subject To         Employee         Employer           400         3,747.37         187.37         202.35           550         0.00         45.70         0.00           580         0.00         3.06         0.00           590         0.00         6.35         0.00           615         0.00         54.66         0.00           615         <			Total	Check Amounts:	0.00				
112.5 - HOL PRIMARY 8.00 152.40 Federal W/H 3,293.90 228.41 0.0 165 Stipend w/RET 0.00 34.62 MC 3,481.27 50.48 50.5 FLOAT 8.00 152.40 SS 3,481.27 215.84 215.5 Hourly 52.00 990.58 Unemployment 1,508.86 0.00 0.00 PEO 12.00 228.60 Total: 494.73 266.5 SAL 1.00 2,188.77 Total: 81.00 3,747.37  DEDUCTIONS  Code Subject To Employee Employer 400 3,747.37 187.37 202.35 550 0.00 45.70 0.00 580 0.00 3.06 0.00 590 0.00 159.39 812.51 595 0.00 6.35 0.00 615 0.00 54.66 0.00 Total: 456.53 1,014.86 8ECAP 3254-JP Prect. 4	EARNINGS				TAXES				
165 Stipend w/RET 0.00 34.62 MC 3,481.27 50.48 50. FLOAT 8.00 152.40 SS 3,481.27 215.84 215.44	Pay Code		Units	Pay Amount	Code		Subject To	Employee	Employ
FLOAT 8.00 152.40 SS 3,481.27 215.84 215.1 Hourly 52.00 990.58 Unemployment 1,508.86 0.00 0.00 PEO 12.00 228.60 Total: 494.73 266.  SAL 1.00 2,188.77  Total: 81.00 3,747.37   DEDUCTIONS  Code Subject To Employee Employer 400 3,747.37 187.37 202.35 550 0.00 45.70 0.00 580 0.00 3.06 0.00 590 0.00 159.39 812.51 595 0.00 6.35 0.00 615 0.00 54.66 0.00 Total: 456.53 1,014.86  RECAP 3254-JP Prect. 4				152.40	Federal W/H		3,293.90	228.41	0.0
Hourly 52.00 990.58 Unemployment 1,508.86 0.00 0.00 PEO 12.00 228.60 Total: 494.73 266.  SAL 1.00 2,188.77 Total: 81.00 3,747.37   DEDUCTIONS  Code Subject To Employee Employer 400 3,747.37 187.37 202.35 550 0.00 45.70 0.00 580 0.00 3.06 0.00 590 0.00 159.39 812.51 595 0.00 6.35 0.00 615 0.00 54.66 0.00 Total: 456.53 1,014.86  RECAP 3254-JP Prect. 4					MC		3,481.27	50.48	50.4
PEO 12.00 228.60 Total: 494.73 266.  SAL 1.00 2,188.77  Total: 81.00 3,747.37   DEDUCTIONS  Code Subject To Employee Employer  400 3,747.37 187.37 202.35  550 0.00 45.70 0.00  580 0.00 3.06 0.00  590 0.00 159.39 812.51  595 0.00 6.35 0.00  615 0.00 54.66 0.00  Total: 456.53 1,014.86  RECAP 3254 - JP Prect. 4					SS			215.84	215.8
SAL 1.00 2,188.77 Total: 81.00 3,747.37  DEDUCTIONS  Code Subject To Employee Employer 400 3,747.37 187.37 202.35 550 0.00 45.70 0.00 580 0.00 3.06 0.00 590 0.00 159.39 812.51 595 0.00 6.35 0.00 615 0.00 54.66 0.00 Total: 456.53 1,014.86  RECAP 3254 - JP Prect. 4					Unemployment				0.0
Total:         81.00         3,747.37           DEDUCTIONS           Code         Subject To         Employee         Employer           400         3,747.37         187.37         202.35           550         0.00         45.70         0.00           580         0.00         3.06         0.00           590         0.00         159.39         812.51           595         0.00         6.35         0.00           615         0.00         54.66         0.00           615         0.00         54.66         0.00           Total:         456.53         1,014.86    RECAP 3254-JP Prect. 4							Total:	494.73	266.3
DEDUCTIONS           Code         Subject To         Employee         Employer           400         3,747.37         187.37         202.35           550         0.00         45.70         0.00           580         0.00         3.06         0.00           590         0.00         159.39         812.51           595         0.00         6.35         0.00           615         0.00         54.66         0.00           615         0.00         54.66         0.00           Total: 456.53         1,014.86   RECAP 3254-JP Prect. 4	SAL								
Code         Subject To         Employee         Employer           400         3,747.37         187.37         202.35           550         0.00         45.70         0.00           580         0.00         3.06         0.00           590         0.00         159.39         812.51           595         0.00         6.35         0.00           615         0.00         54.66         0.00           Total:         456.53         1,014.86   RECAP 3254-JP Prect. 4		Total:	81.00	3,747.37					
400 3,747.37 187.37 202.35 550 0.00 45.70 0.00 580 0.00 3.06 0.00 590 0.00 159.39 812.51 595 0.00 6.35 0.00 615 0.00 54.66 0.00 Total: 456.53 1,014.86	DEDUCTIONS								
550 0.00 45.70 0.00 580 0.00 3.06 0.00 590 0.00 159.39 812.51 595 0.00 6.35 0.00 615 0.00 54.66 0.00 Total: 456.53 1,014.86	Code	Control of the Contro	Employee	Employer					
580 0.00 3.06 0.00 590 0.00 159.39 812.51 595 0.00 6.35 0.00 615 0.00 54.66 0.00 Total: 456.53 1,014.86	400	3,747.37	187.37	202.35					
590 0.00 159.39 812.51 595 0.00 6.35 0.00 615 0.00 54.66 0.00 Total: 456.53 1,014.86	550	0.00	45.70	0.00					
595 0.00 6.35 0.00 615 0.00 54.66 0.00 Total: 456.53 1,014.86 RECAP 3254 - JP Prect. 4	580	0.00	3.06	0.00					
615 0.00 54.66 0.00  Total: 456.53 1,014.86  RECAP 3254 - JP Prect. 4	590	0.00	159.39	812.51					
Total: 456.53 1,014.86  RECAP 3254 - JP Prect. 4	330	0.00							
Total: 456.53 1,014.86  RECAP 3254 - JP Prect. 4				0.00					
	595	0.00	6.35						
Earnings: 3,747.37 Benefits: 0.00 Deductions: 456.53 Taxes: 494.73 Net Pay: 2,796.	595	0.00 0.00	6.35 54.66	0.00					
	595 615	0.00 0.00	6.35 54.66	0.00					

1/3/2024 4:43:55 PM Page 120 of **43** 

Payroll Set: 01 - Payroll Set 01

Department: 4300 - County Sheriff

				Direct Deposits: Check Amounts:	76,594.84 0.00				
			Total	check Amounts.	0.00				
EARNINGS					TAXES				
Pay Code			Units	Pay Amount	Code		Subject To	Employee	Employer
112.5 - HOL P	RIMARY		320.00	8,343.98	Federal W/H		92,685.86	8,561.47	0.00
165			0.00	16.15	MC		97,672.29	1,416.25	1,416.25
165 Stipend w	/RET		0.00	468.49	SS		97,672.29	6,055.70	6,055.70
CCP-OT			12.00	450.60	Unemployment		95,711.66	0.00	0.53
FH - LAW			24.00	544.46			Total:	16,033.42	7,472.48
FLOAT			16.00	499.41					
Hourly			2,597.00	65,441.45					
OT			154.50	5,492.54					
S			107.00	2,676.77					
SAL			-56.00	12,624.01					
Uniform			0.00	900.00					
Vacation			92.00	2,287.30					
		Total:	3,266.50	99,745.16					
DEDUCTIONS									
Code		Subject To	Employee	Employer					
400		99,729.01	4,986.43	5,385.35					
550		0.00	470.64	0.00					
551		0.00	271.19	0.00					
580		0.00	30.60	0.00					
590		0.00	796.95	14,745.67					
595		0.00	62.87	0.00					
610		0.00	27.00	0.00					
615		0.00	471.22	0.00					
		Total:	7,116.90	20,131.02					
RECAP 4300	- County She	riff							
Earnings:	99,745.16	Benefits:	0.00	Deductions:	7,116.90	Taxes:	16,033.42	Net Pay:	76,594.84

Department: 4310 - County Jail

			Direct Deposits: Check Amounts:	79,561.72 0.00				
EARNINGS				TAXES				
Pay Code		Units	Pay Amount	Code		Subject To	Employee	Employe
112.5 - HOL PRIMARY		352.00	8,599.29	Federal W/H		95,557.21	8.134.51	0.0
165 Stipend w/RET		0.00	249.21	MC		100,753.38	1,460.90	1,460.9
FH - LAW		19.00	493.52	SS		100,753.38	6,246.72	6,246.7
FLOAT		32.00	816.64	Unemployment		103,471.01	0.00	0.6
Hourly		3,002.50	71,402.41			Total:	15,842.13	7,708.2
ОТ		240.00	8,366.24					
S		165.75	4,153.76					
SAL		-64.50	5,642.10					
Uniform		0.00	847.69					
Vacation		132.25	3,352.44					
	Total:	3,879.00	103,923.30					
DEDUCTIONS								
Code	Subject To	Employee	Employer					
400	103,923.30	5,196.17	5,611.86					
530	0.00	115.38	0.00					
550	0.00	452.29	0.00					
551	0.00	375.75	0.00					
580	0.00	24.48	0.00					
590	0.00	1,477.17	16,045.66					
595	0.00	89.63	0.00					
610	0.00	13.50	0.00					
	0.00	775.08	0.00					
615	Total:	8,519.45	21,657.52					
RECAP 4310 - County Jail		0,023.10	22,007.02					
Earnings: 103,923.30	Benefits:	0.00	Deductions:	8,519.45	Taxes:	15,842.13	Net Pay:	79,561.
artment: 4321 - Cons	stables-Pct. 1							
		Total I	Direct Deposits:	3,965.44				
		Total (	Check Amounts:	0.00				
EARNINGS				TAXES				
Pay Code		Units	Pay Amount	Code		Subject To	Employee	Employ
165 Stipend w/RET		0.00	34.62	Federal W/H		4,385.65	67.05	0.
Hourly		187.00	2,995.54	MC		4,616.48	66.93	66.
SAL		1.00	1,561.32	SS		4,616.48	286.23	286.
Uniform	Total:	0.00 188.00	25.00 4,616.48	Unemployment		3,172.64	0.00 420.21	0.0 353.
	Total:	100.00	4,616.48			Total:	420.21	333
DEDUCTIONS								
Code	Subject To	Employee	Employer					
400	4,616.48	230.83	249.30					
	Total:	230.83	249.30					
RECAP 4321 - Constables								
Earnings: 4,616.48	Benefits:	0.00	Deductions:	230.83	Taxes:	420.21	Net Pay:	3,965.

Page 122 of **45** 1/3/2024 4:43:55 PM

Packet: PYPKT02893 - Payroll 12172023 thru 12302023

Payroll Set: 01 - Payroll Set 01

Department: 4322 - Constables-Pct. 2

				Direct Deposits: Check Amounts:	2,840.19 0.00				
EARNINGS					TAXES				
Pay Code			Units	Pay Amount	Code		Subject To	Employee	Employe
165 Stipend w	/RET		0.00	34.62	Federal W/H		3,549.40	423.27	0.0
Hourly			134.00	2,123.66	MC		3,737.88	54.19	54.1
SAL			1.00	1,561.32	SS		3,737.88	231.75	231.7
Uniform			0.00	50.00	Unemployment		2,148.66	0.00	0.0
		Total:	135.00	3,769.60			Total:	709.21	285.9
DEDUCTIONS									
Code		Subject To	Employee	Employer					
400		3,769.60	188.48	203.56					
550		0.00	13.62	0.00					
590		0.00	0.00	381.54					
615		0.00	18.10	0.00					
010		Total:	220.20	585.10					
RECAP 4322	- Constables-	Pct. 2							
Earnings:	3,769.60	Benefits:	0.00	Deductions:	220.20	Taxes:	709.21	Net Pay:	2,840.1
artment: 4	323 - Const	tables-Pct. 3							
			Total [	Direct Deposits:	4,582.30				
			Total (	Check Amounts:	0.00				
EARNINGS					TAXES				
Pay Code			Units	Pay Amount	Code		Subject To	Employee	Employe
112.5 - HOL PF	RIMARY		16.00	310.49	Federal W/H		5,321.15	306.27	0.0
165 Stipend w	//RET		0.00	50.77	MC		5,614.65	81.40	81.4
Hourly			181.50	3,524.84	SS		5,614.65	348.12	348.1
S			20.00	372.38	Unemployment		2,292.32	0.00	0.0
SAL			1.00	1,561.32			Total:	735.79	429.5
Uniform			0.00	50.00					
		Total:	218.50	5,869.80					
				-,					
DEDUCTIONS				-,					
DEDUCTIONS Code		Subject To	Employee	Employer					
		<b>Subject To</b> 5,869.80	Employee 293.50						
Code				Employer					
Code 400		5,869.80	293.50	Employer 316.96					
<b>Code</b> 400 550		5,869.80 0.00	293.50 30.58	<b>Employer</b> 316.96 0.00					
Code 400 550 580 590		5,869.80 0.00 0.00	293.50 30.58 3.06	Employer 316.96 0.00 0.00					
Code 400 550 580 590 595		5,869.80 0.00 0.00 0.00 0.00	293.50 30.58 3.06 159.39 10.26	Employer 316.96 0.00 0.00 812.51					
Code 400 550 580 590		5,869.80 0.00 0.00 0.00	293.50 30.58 3.06 159.39	Employer 316.96 0.00 0.00 812.51 0.00					
Code 400 550 580 590 595		5,869.80 0.00 0.00 0.00 0.00 0.00 Total:	293.50 30.58 3.06 159.39 10.26 54.92	Employer 316.96 0.00 0.00 812.51 0.00 0.00					

Department: 4324 - Constables-Pct. 4

			Direct Deposits: Check Amounts:	3,996.62 0.00				
		Total	check Amounts.	0.00				
EARNINGS				TAXES				
Pay Code		Units	Pay Amount	Code		Subject To	Employee	Employe
112.5 - HOL PRIMARY		16.00	321.89	Federal W/H		4,716.06	333.66	0.0
FLOAT		16.00	321.89	MC		5,022.72	72.84	72.8
Hourly		156.00	2,990.75	SS		5,022.72	311.41	311.4
SAL		1.00	1,561.32	Unemployment		3,710.41	0.00	0.0
Vacation		8.00	137.27			Total:	717.91	384.2
	Total:	197.00	5,333.12					
DEDUCTIONS								
Code	Subject To	Employee	Employer					
400	5,333.12	266.66	287.98					
520	0.00	40.00	0.00					
550	0.00	51.90	0.00					
551	0.00	50.00	0.00					
580	0.00	1.53	0.00					
590	0.00	159.39	812.51					
595	0.00	6.35	0.00					
615	0.00	42.76	0.00					
013	Total:	618.59	1,100.49					
RECAP 4324 - Constable	s-Pct. 4							
Earnings: 5,333.12		0.00	Deductions:	618.59	Taxes:	717.91	Net Pay:	3,996.
artment: 4330 - Driv	er's License							
		Total I	Direct Deposits:	236.57				
		Total	Check Amounts:	0.00				
EARNINGS				TAXES				
Pay Code		Units	Pay Amount	Code		Subject To	Employee	Employ
Hourly		20.25	305.17	Federal W/H		289.91	30.00	0.0
	Total:	20.25	305.17	MC		305.17	4.42	4.
				SS		305.17	18.92	18.9
DEDUCTIONS				Unemployment		305.17	0.00	0.0
Code	Subject To	Employee	Employer			Total:	53.34	23.3
400	305.17	15.26	16.48					
	Total:	15.26	16.48					
RECAP 4330 - Driver's Li	cense							
Earnings: 305.17	Benefits:	0.00	Deductions:	15.26	Taxes:	53.34	Net Pay:	236.5

Page 124 of **47** 1/3/2024 4:43:55 PM

Department: 5401 - Juvenile Probation

156 Stipend WRET	artment: 5401 - Juven	nile Probation	1						
Pay Code									
Pay Code	FARNINGS				BENEFITS				
112.5 - HOL PRIMARY 7.00			Units	Pay Amount				Units	Pay Amour
156 Stipend w/RET					43 Sept 50 Sept-Constant	)			675.6
FLOAT					JI COMIT LAMINED		Total		
Hourly							TOLAI:	20.00	6/3.0
PCOMP TAKEN					TAVEC				
PEO							[2]		
SAL 30.00 5,788.45 SC 22,242.15 322.52 322 SAL 30.00 5,788.45 SC 22,242.15 1,379.02 1,379 Vacation Total: 552.00 24,022.28 Unemployment 24,022.28 0.00 0 Total: 552.00 24,022.28 Unemployment 24,022.28 0.00 0  DEDUCTIONS  Code Subject To Employee Employer 400 24,022.28 1,201.12 1,297.21 520 0.00 267.31 0.00 0 5551 0.00 192.30 0.00 0 5552 0.00 192.30 0.00 0 5550 0.00 192.30 0.00 0 5560 0.00 127.78 0.00 0 5590 0.00 127.78 0.00 0 5595 0.00 127.78 0.00 0 5595 0.00 127.78 0.00 0 5595 0.00 127.78 0.00 0 5615 0.00 127.78 0.00 0 5615 0.00 132.78 0.00 0 5616 0.00 132.78 0.00 0 5617 0.00 132.78 0.00 0 5618 0.00 132.78 0.00 0 5619 0.00 132.78 0.00 0 5610 0.00 132.78 0.00 0 5610 0.00 132.78 0.00 0 5610 0.00 132.78 0.00 0 5610 0.00 132.78 0.00 0 5610 0.00 132.78 0.00 0 5610 0.00 132.78 0.00 0 5610 0.00 132.78 0.00 0 5610 0.00 132.78 0.00 0 5610 0.00 131.52 0 5610 0.00 131.52 0 5610 0.00 131.52 0 5610 0.00 131.52 0 5610 0.00 131.52 0 5610 0.00 131.52 0 5610 0.00 131.52 0 5610 0.00 131.52 0 5610 0.00 131.52 0 5610 0.00 131.52 0 5610 0.00 131.52 0 5610 0.00 131.54 0 5610 0.00 131.54 0 5610 0.00 13.84 0.00 0 5610 0.00 13.84 0.00 0 5610 0.00 13.84 0.00 0 5610 0.00 13.84 0.00 0 5610 0.00 13.84 0.00 0 5610 0.00 13.84 0.00 0 5610 0.00 13.84 0.00 0 5610 0.00 13.84 0.00 0 5610 0.00 13.84 0.00 0 5610 0.00 13.84 0.00 0 5610 0.00 13.84 0.00 0 5610 0.00 13.84 0.00 0 5610 0.00 13.84 0.00 0 5610 0.00 13.84 0.00 0 5610 0.00 13.84 0.00 0 5610 0.00 13.84 0.00 0 5610 0.00 13.84 0.00 0 5610 0.00 0.00 13.84 0.00 0 5610 0.00 0.00 0.00 0.00 0.00 0.00 0.00 0									
SAL         30.00         5,788.45         SS         22,242.15         1,379.02         1,379           Vacation         45.00         24,022.28         Unemployment         24,022.28         0.00         0           Total:         562.00         24,022.28         Unemployment         24,022.28         0.00         1,701           DEDUCTIONS           Code         Subject To         Employee         Employer         Employer         Code         Subject To         Employer         Code         Subject To         Employee         Employer         Em									0.0
Page	S		15.50				22,242.15		322.5
Total   562.00   24,022.28   Total   3,525.37   1,701	SAL		-30.00	5,788.45	SS		22,242.15	111 10 10 10 10 10 10 10 10 10 10 10 10	1,379.0
DEDUCTIONS   Code	Vacation		49.50	1,723.15	Unemployment		24,022.28	0.00	0.
Code		Total:	562.00	24,022.28			Total:	3,525.37	1,701.
100	DEDUCTIONS								
100	Code	Subject To	Employee	Employer					
Second   S	400	137-000 Int. 1 <del>-</del> 001 In. 10-10-10							
SST									
1923   0.00									
Second   S									
90									
955 0.00 4.24 0.00 615 0.00 127.78 0.00 Total: 3,256.21 4,554.33  RECAP 5401 - Juvenile Probation Earnings: 24,022.28 Benefits: 675.67 Deductions: 3,256.21 Taxes: 3,525.37 Net Pay: 17,240  artment: 6520 - Building Maintenance  Total Direct Deposits: 7 0.00  EARNINGS TAXE  Pay Amount Code Subject To Employee Employer Stock	580								
RECAP   S401 - Juvenile Probation   Total   3,256.21   4,554.33	590	0.00		3,257.12					
Total: 3,256.21	595	0.00	4.24	0.00					
RECAP   5401 - Juvenile Probation   Earnings: 24,022.28   Benefits: 675.67   Deductions: 3,256.21   Taxes: 3,525.37   Net Pay: 17,240	615	0.00	127.78	0.00					
Total Direct Deposits:   9,088.61   Total Direct Deposits:   9,088.61   Total Check Amounts:   0,000		Total:	3,256.21	4,554.33					
Total Direct Deposits: 9,088.61 Total Check Amounts: 0.00  EARNINGS TAXES Pay Code Units Pay Amount Code Subject To Employee Emplor Saludion Saludi	RECAP 5401 - Juvenile Pro	obation							
Total Direct Deposits: 70,000   Total Check Amounts: 0.000   Total Check Amounts: 0.000   Total Check Amounts: 0.000   Total Check Amounts: 0.000   Total:	Earnings: 24,022.28	Benefits:	675.67	Deductions:	3,256.21	Taxes:	3,525.37	Net Pay:	17,240.7
Pay Code         Units         Pay Amount         Code         Subject To         Employee         Employee           112.5 - HOL PRIMARY         48.00         972.87         Federal W/H         10,675.93         702.36         0           165 Stipend w/RET         0.00         131.52         MC         11,247.14         163.09         163           HOUTION         38.400         7,475.76         Unemployment         9,916.33         0.00         0           PEO         32.00         602.67         Total:         1,562.77         860           SAL         -7.00         1,803.92         Vacation         Total:         481.00         11,424.08           DEDUCTIONS           Code         Subject To         Employee         Employer           400         11,424.08         571.21         616.90           550         0.00         63.58         0.00           551         0.00         30.75         0.00           580         0.00         10.71         0.00           590         0.00         0.00         2,670.78           595         0.00         10.57         0.00           610         0.00         72.0									
Pay Code         Units         Pay Amount         Code         Subject To         Employee         Employee           112.5 - HOL PRIMARY         48.00         972.87         Federal W/H         10,675.93         702.36         0           165 Stipend w/RET         0.00         131.52         MC         11,247.14         163.09         163           HOUTY         384.00         7,475.76         Unemployment         9,916.33         0.00         0           PEO         32.00         602.67         Total:         1,562.77         860           SAL         -7.00         1,803.92         7         7         7         7         7         7         860         7         7         860         8         8         8         8         8         8         8         8         9 </th <th>EARNINGS</th> <th></th> <th></th> <th></th> <th>TAXES</th> <th></th> <th></th> <th></th> <th></th>	EARNINGS				TAXES				
112.5 - HOL PRIMARY 48.00 972.87 Federal W/H 10,675.93 702.36 0 165 Stipend w/RET 0.00 131.52 MC 11,247.14 163.09 163 FLOAT 8.00 142.80 SS 11,247.14 697.32 697 Hourly 384.00 7,475.76 Unemployment 9,916.33 0.00 0 PEO 32.00 602.67 Total: 1,562.77 860 SAL 7.00 1,803.92 Vacation 8.00 151.74  Total: 481.00 11,424.08  DEDUCTIONS  Code Subject To Employee Employer 400 11,424.08 571.21 616.90 550 0.00 63.58 0.00 551 0.00 63.58 0.00 551 0.00 10.71 0.00 580 0.00 10.71 0.00 590 0.00 0.00 2,670.78 595 0.00 10.57 0.00 610 0.00 13.84 0.00 615 0.00 72.04 0.00 615 0.00 72.04 0.00 Total: 772.70 3,287.68  RECAP 6520 - Building Maintenance			Units	Pay Amount	Code		Subject To	Employee	Employ
165 Stipend w/RET				10.50 page 10.00 page			er en Demonsoner	D	0.0
FLOAT 8.00 142.80 SS 11,247.14 697.32 697 Hourly 384.00 7,475.76 Unemployment 9,916.33 0.00 0 PEO 32.00 602.67 Total: 1,562.77 860 SAL 7.00 1,803.92 Vacation 8.00 151.74  Total: 481.00 11,424.08  DEDUCTIONS  Code Subject To Employee Employer 400 11,424.08 571.21 616.90 550 0.00 63.58 0.00 551 0.00 30.75 0.00 580 0.00 10.71 0.00 590 0.00 0.00 2,670.78 595 0.00 10.57 0.00 610 0.00 13.84 0.00 615 0.00 72.04 0.00 Total: 772.70 3,287.68  RECAP 6520 - Building Maintenance									
Hourly 384.00 7,475.76 Unemployment 9,916.33 0.00 0 PEO 32.00 602.67 S 8.00 142.80 SAL -7.00 1,803.92 Vacation 8.00 151.74  Total: 481.00 11,424.08  DEDUCTIONS Code Subject To Employee Employer 400 11,424.08 571.21 616.90 550 0.00 63.58 0.00 551 0.00 30.75 0.00 580 0.00 10.71 0.00 590 0.00 0.00 2,670.78 595 0.00 10.57 0.00 610 0.00 13.84 0.00 615 0.00 72.04 0.00 Total: 772.70 3,287.68  RECAP 6520 - Building Maintenance									
PEO 32.00 602.67 Total: 1,562.77 860 SAL 8.00 142.80 SAL 7.00 1,803.92 Vacation 8.00 151.74  Total: 481.00 11,424.08  DEDUCTIONS  Code Subject To Employee Employer 400 11,424.08 571.21 616.90 550 0.00 63.58 0.00 551 0.00 30.75 0.00 580 0.00 10.71 0.00 590 0.00 0.00 2,670.78 595 0.00 10.57 0.00 610 0.00 13.84 0.00 615 0.00 72.04 0.00 616 0.00 72.04 0.00 Total: 772.70 3,287.68  RECAP 6520 - Building Maintenance									
S					unemployment				0.0
SAL         -7.00         1,803.92           Vacation         8.00         151.74           Total: 481.00         11,424.08           DEDUCTIONS           Code         Subject To         Employee         Employer           400         11,424.08         571.21         616.90           550         0.00         63.58         0.00           551         0.00         30.75         0.00           580         0.00         10.71         0.00           590         0.00         0.00         2,670.78           595         0.00         10.57         0.00           610         0.00         13.84         0.00           615         0.00         72.04         0.00           Total: 772.70         3,287.68           RECAP 6520 - Building Maintenance							Total:	1,562.//	860.4
Vacation         8.00         151.74           Total:         481.00         11,424.08           DEDUCTIONS           Code         Subject To         Employee         Employer           400         11,424.08         571.21         616.90           550         0.00         63.58         0.00           551         0.00         30.75         0.00           580         0.00         10.71         0.00           590         0.00         0.00         2,670.78           595         0.00         10.57         0.00           610         0.00         13.84         0.00           615         0.00         72.04         0.00           Total:         772.70         3,287.68    RECAP 6520 - Building Maintenance									
Total:         481.00         11,424.08           DEDUCTIONS           Code         Subject To         Employee         Employer           400         11,424.08         571.21         616.90           550         0.00         63.58         0.00           551         0.00         30.75         0.00           580         0.00         10.71         0.00           590         0.00         0.00         2,670.78           595         0.00         10.57         0.00           610         0.00         13.84         0.00           615         0.00         72.04         0.00           615         0.00         772.70         3,287.68           RECAP 6520 - Building Maintenance									
Code         Subject To         Employee         Employer           400         11,424.08         571.21         616.90           550         0.00         63.58         0.00           551         0.00         30.75         0.00           580         0.00         10.71         0.00           590         0.00         0.00         2,670.78           595         0.00         10.57         0.00           610         0.00         13.84         0.00           615         0.00         72.04         0.00           Total: 772.70         3,287.68   RECAP 6520 - Building Maintenance	Vacation	Total:							
Code         Subject To         Employee         Employer           400         11,424.08         571.21         616.90           550         0.00         63.58         0.00           551         0.00         30.75         0.00           580         0.00         10.71         0.00           590         0.00         0.00         2,670.78           595         0.00         10.57         0.00           610         0.00         13.84         0.00           615         0.00         72.04         0.00           Total:         772.70         3,287.68   RECAP 6520 - Building Maintenance									
400 11,424.08 571.21 616.90 550 0.00 63.58 0.00 551 0.00 30.75 0.00 580 0.00 10.71 0.00 590 0.00 0.00 2,670.78 595 0.00 10.57 0.00 610 0.00 13.84 0.00 615 0.00 72.04 0.00 Total: 772.70 3,287.68  RECAP 6520 - Building Maintenance		C., L: T-	Caralar	Emmlares					
550 0.00 63.58 0.00 551 0.00 30.75 0.00 580 0.00 10.71 0.00 590 0.00 0.00 2,670.78 595 0.00 10.57 0.00 610 0.00 13.84 0.00 615 0.00 72.04 0.00 Total: 772.70 3,287.68			0.000 0.000 0.000 0.000 0.000						
551 0.00 30.75 0.00 580 0.00 10.71 0.00 590 0.00 0.00 2,670.78 595 0.00 10.57 0.00 610 0.00 13.84 0.00 615 0.00 72.04 0.00 Total: 772.70 3,287.68									
580 0.00 10.71 0.00 590 0.00 0.00 2,670.78 595 0.00 10.57 0.00 610 0.00 13.84 0.00 615 0.00 72.04 0.00 Total: 772.70 3,287.68									
590 0.00 0.00 2,670.78 595 0.00 10.57 0.00 610 0.00 13.84 0.00 615 0.00 72.04 0.00 Total: 772.70 3,287.68  RECAP 6520 - Building Maintenance	551	0.00	30.75						
595 0.00 10.57 0.00 610 0.00 13.84 0.00 615 0.00 72.04 0.00 Total: 772.70 3,287.68	580	0.00	10.71	0.00					
595 0.00 10.57 0.00 610 0.00 13.84 0.00 615 0.00 72.04 0.00 Total: 772.70 3,287.68	590	0.00	0.00	2,670.78					
610 0.00 13.84 0.00 615 0.00 72.04 0.00 Total: 772.70 3,287.68 RECAP 6520 - Building Maintenance		0.00		0.00					
615 0.00 72.04 0.00  Total: 772.70 3,287.68  RECAP 6520 - Building Maintenance									
Total: 772.70 3,287.68  RECAP 6520 - Building Maintenance									
	013								
	RECAP 6520 - Building M	aintenance							
	The Control of the Co		0.00	Deductions:	772.70	Taxes:	1,562.77	Net Pay:	9,088.

Department: 6550 - Elections

			Direct Deposits: Check Amounts:	4,191.07				
		lotal	Lneck Amounts:	144.07				
EARNINGS				TAXES				
Pay Code		Units	Pay Amount	Code		Subject To	Employee	Employ
112.5 - HOL PRIMARY		24.00	525.79	Federal W/H		5,096.77	351.48	0.0
165 Stipend w/RET		0.00	34.62	MC		5,361.40	77.74	77.
FLOAT		8.00	146.04	SS		5,361.40	332.41	332.4
Hourly		136.50	2,360.22	Unemployment		5,403.21	0.00	0.0
S		12.50	224.84			Total:	761.63	410.3
SAL		-7.00	2,157.06					
	Total:	174.00	5,448.57					
DEDUCTIONS								
Code	Subject To	Employee	Employer					
400	5,292.57	264.63	285.79					
550	0.00	45.36	0.00					
590	0.00	0.00	1,144.62					
595	0.00	6.33	0.00					
615	0.00	35.48	0.00					
013	Total:	351.80	1,430.41					
RECAP 6550 - Elections								
Earnings: 5,448.57	Benefits:	0.00	Deductions:	351.80	Taxes:	761.63	Net Pay:	4,335.
		Total	Check Amounts:	0.00				
EARNINGS				TAXES				
Pay Code		Units	Pay Amount	Code		Subject To	Employee	Employ
112.5 - HOL PRIMARY		24.00 0.00	585.58	Federal W/H		16,316.39	1,191.33	0.0
165 Stipend w/RET		64.00	228.66 1,267.70	MC		17,344.09	251.49	251.4
Hourly PEO		8.00	158.46	SS		17,344.09 5,874.52	1,075.32 0.00	1,075.1 0.0
SAL		-9.00	16,313.67	Unemployment		5,874.52 <b>Total</b> :	2,518.14	1,326.
SAL	Total:	87.00	18,554.07			Total:	2,516.14	1,320.0
DEDUCTIONS								
Code	Subject To	Employee	Employer					
400	18,554.07	927.70	1,001.92					
520	0.00	100.00	0.00					
550	0.00	42.36	0.00					
	0.00	180.84	0.00					
551	0.00	4.59	0.00					
580								
590	0.00	882.27	3,214.77					
595	0.00	14.37	0.00					
615	0.00 <b>Total</b> :	90.14 2,242.27	0.00 4,216.69					
(2222 2222 2		2,242.21	4,210.03					
RECAP 6560 - Commission Earnings: 18,554.07	ners Court  Benefits:	0.00	Deductions:	2 242 27	Tayos	2,518.14	Net Pay:	13,793.
Earnings: 18,554.07	benefits:	0.00	Deductions:	2,242.27	Taxes:	2,318.14	net Pay:	13,793.0

Page 126 of **49** 1/3/2024 4:43:55 PM

### Department: 6570 - Veteran Service Officer

			Direct Deposits: Check Amounts:	1,423.47 0.00				
EARNINGS				TAXES				
Pay Code		Units	Pay Amount	Code		Subject To	Employee	Employe
112.5 - HOL PRIMARY		8.00	165.38	Federal W/H		1,600.02	47.69	0.0
165 Stipend w/RET		0.00	34.62	MC		1,684.44	24.42	24.4
FLOAT		4.00	82.69	SS		1,684.44	104.44	104.4
SAL		-11.00	1,405.77	Unemployment		1,688.46	0.00	0.0
	Total:	1.00	1,688.46			Total:	176.55	128.8
DEDUCTIONS								
Code	Subject To	Employee	Employer					
400	1,688.46	84.42	91.18					
590	0.00	0.00	381.54					
595	0.00	4.02	0.00					
333	Total:	88.44	472.72					
RECAP 6570 - Vetera	1 Service Officer							
Earnings: 1,688.	46 Benefits:	0.00	Deductions:	88.44	Taxes:	176.55	Net Pay:	1,423.4
artment: 6580 - H	uman Resource	Total [	Direct Deposits:	2,821.60 0.00				
	uman Resource	Total [	3/	0.00				
EARNINGS	uman Resource	Total (	Check Amounts:	0.00 TAXES		Subject To	Employee	Employ
EARNINGS Pay Code	uman Resource	Total ( Total ( Units	Check Amounts:	0.00 TAXES Code		Subject To	Employee	
EARNINGS Pay Code 112.5 - HOL PRIMARY	uman Resource	Total ( Total (  Units 16.00	Pay Amount 394.85	0.00  TAXES  Code  Federal W/H		3,765.42	638.93	0.0
EARNINGS Pay Code 112.5 - HOL PRIMARY 165 Stipend w/RET	uman Resource	Total ( Total ( Units 16.00 0.00	Pay Amount 394.85 50.77	0.00  TAXES  Code  Federal W/H  MC		3,765.42 3,965.38	638.93 57.50	0.0 57.5
EARNINGS Pay Code 112.5 - HOL PRIMARY 165 Stipend w/RET Hourly	uman Resource	Total ( Total ( Units 16.00 0.00 56.00	Pay Amount 394.85 50.77 1,247.88	0.00  TAXES  Code  Federal W/H  MC  SS		3,765.42 3,965.38 3,965.38	638.93 57.50 245.86	Employe 0.0 57.5 245.8
EARNINGS Pay Code 112.5 - HOL PRIMARY 165 Stipend w/RET Hourly SAL	uman Resource	Total ( Total ( Units 16.00 0.00 56.00 -11.00	Pay Amount 394.85 50.77 1,247.88 1,840.89	0.00  TAXES  Code  Federal W/H  MC		3,765.42 3,965.38 3,965.38 3,985.59	638.93 57.50 245.86 0.00	0.0 57.5 245.8 0.0
EARNINGS Pay Code 112.5 - HOL PRIMARY 165 Stipend w/RET Hourly	uman Resource	Total ( Total ( Units 16.00 0.00 56.00	Pay Amount 394.85 50.77 1,247.88	0.00  TAXES  Code  Federal W/H  MC  SS		3,765.42 3,965.38 3,965.38	638.93 57.50 245.86	0.0 57.5
EARNINGS Pay Code 112.5 - HOL PRIMARY 165 Stipend w/RET Hourly SAL		Total I Total 0 Units 16.00 0.00 56.00 -11.00 20.00	Pay Amount 394.85 50.77 1,247.88 1,840.89 464.82	0.00  TAXES  Code  Federal W/H  MC  SS		3,765.42 3,965.38 3,965.38 3,985.59	638.93 57.50 245.86 0.00	0.0 57.5 245.8 0.0
EARNINGS Pay Code 112.5 - HOL PRIMARY 165 Stipend w/RET Hourly SAL Vacation		Total I Total 0 Units 16.00 0.00 56.00 -11.00 20.00	Pay Amount 394.85 50.77 1,247.88 1,840.89 464.82	0.00  TAXES  Code  Federal W/H  MC  SS		3,765.42 3,965.38 3,965.38 3,985.59	638.93 57.50 245.86 0.00	0.0 57.5 245.8 0.0
EARNINGS Pay Code 112.5 - HOL PRIMARY 165 Stipend w/RET Hourly SAL Vacation  DEDUCTIONS	Total:	Total I Total 0 Units 16.00 0.00 56.00 -11.00 20.00 81.00	Pay Amount 394.85 50.77 1,247.88 1,840.89 464.82 3,999.21	0.00  TAXES  Code  Federal W/H  MC  SS		3,765.42 3,965.38 3,965.38 3,985.59	638.93 57.50 245.86 0.00	0.0 57.5 245.8 0.0
EARNINGS Pay Code 112.5 - HOL PRIMARY 165 Stipend w/RET Hourly SAL Vacation  DEDUCTIONS Code	Total: Subject To	Total I Total 0 Units 16.00 0.00 56.00 -11.00 20.00 81.00	Pay Amount 394.85 50.77 1,247.88 1,840.89 464.82 3,999.21  Employer	0.00  TAXES  Code  Federal W/H  MC  SS		3,765.42 3,965.38 3,965.38 3,985.59	638.93 57.50 245.86 0.00	0.0 57.5 245.8 0.0
EARNINGS Pay Code 112.5 - HOL PRIMARY 165 Stipend w/RET Hourly SAL Vacation  DEDUCTIONS Code 400	Total: Subject To 3,999.21	Units 16.00 0.00 56.00 -11.00 20.00 81.00	Pay Amount 394.85 50.77 1,247.88 1,840.89 464.82 3,999.21  Employer 215.96	0.00  TAXES  Code  Federal W/H  MC  SS		3,765.42 3,965.38 3,965.38 3,985.59	638.93 57.50 245.86 0.00	0.0 57.5 245.8 0.0
EARNINGS Pay Code 112.5 - HOL PRIMARY 165 Stipend w/RET Hourly SAL Vacation  DEDUCTIONS Code 400 550	Total:  Subject To 3,999.21 0.00	Units 16.00 0.00 56.00 -11.00 20.00 81.00  Employee 199.96 13.62	Pay Amount 394.85 50.77 1,247.88 1,840.89 464.82 3,999.21  Employer 215.96 0.00	0.00  TAXES  Code  Federal W/H  MC  SS		3,765.42 3,965.38 3,965.38 3,985.59	638.93 57.50 245.86 0.00	0.0 57.5 245.8 0.0
EARNINGS Pay Code 112.5 - HOL PRIMARY 165 Stipend w/RET Hourly SAL Vacation  DEDUCTIONS Code 400 550 580	Total:  Subject To 3,999.21 0.00 0.00	Total I Total ( Units 16.00 0.00 56.00 -11.00 20.00 81.00 Employee 199.96 13.62 1.53	Pay Amount 394.85 50.77 1,247.88 1,840.89 464.82 3,999.21  Employer 215.96 0.00 0.00	0.00  TAXES  Code  Federal W/H  MC  SS		3,765.42 3,965.38 3,965.38 3,985.59	638.93 57.50 245.86 0.00	0.0 57.5 245.8 0.0
EARNINGS Pay Code 112.5 - HOL PRIMARY 165 Stipend w/RET Hourly SAL Vacation  DEDUCTIONS Code 400 550 580 590	Total:  Subject To 3,999.21 0.00 0.00 0.00	Total I Total ( Units 16.00 0.00 56.00 -11.00 20.00 81.00 Employee 199.96 13.62 1.53 0.00	Pay Amount 394.85 50.77 1,247.88 1,840.89 464.82 3,999.21  Employer 215.96 0.00 0.00 381.54	0.00  TAXES  Code  Federal W/H  MC  SS		3,765.42 3,965.38 3,965.38 3,985.59	638.93 57.50 245.86 0.00	0.0 57.5 245.8 0.0

0.00

Deductions:

235.32

942.29

Taxes:

Net Pay:

Page 127 of **50** 

2,821.60

Earnings: 3,999.21 Benefits:

### Department: 6590 - Purchasing Department

			Direct Deposits: Check Amounts:	4,518.19 0.00				
EARNINGS				TAXES				
Pay Code		Units	Pay Amount	Code		Subject To	Employee	Employe
112.5 - HOL PRIMARY		24.00	582.35	Federal W/H		5,370.07	415.48	0.0
165 Stipend w/RET		0.00	66.92	MC		5,664.59	82.14	82.1
Hourly		118.00	2,438.57	SS		5,664.59	351.20	351.2
PEO		16.00	332.77	Unemployment		5,875.25	0.00	0.0
S		2.00	36.40	And the second s		Total:	848.82	433.3
SAL		-11.00	2,121.39					
Vacation		12.00	311.97					
	Total:	161.00	5,890.37					
DEDUCTIONS								
Code	Subject To	Employee	Employer					
400	5,890.37	294.52	318.08					
550	0.00	15.12	0.00					
580	0.00	3.06	0.00					
590	0.00	159.39	812.51					
595	0.00	6.33	0.00					
615	0.00	44.94	0.00					
613	Total:	523.36	1,130.59					
RECAP 6590 - Purchasing	g Department							
Earnings: 5,890.37	Benefits:	0.00	Deductions:	523.36	Taxes:	848.82	Net Pay:	4,518.
		Total	Check Amounts:	0.00				
EARNINGS				TAXES				
Pay Code		Units	Pay Amount	Code		Subject To	Employee	Employ
112.5 - HOL PRIMARY		16.00	461.54	Federal W/H		4,209.24	276.19	0.
165 Stipend w/RET		0.00	50.77	MC		4,442.55	64.42	64.
FLOAT		16.00	461.54	SS		4,442.55	275.44	275.
Hourly		40.00	961.54	Unemployment		4,651.05	0.00	0.
PEO		8.00	192.31			Total:	616.05	339.
S		15.00	360.58					
SAL		-15.00	2,153.85					
Vacation	Total:	1.00 81.00	24.04 4,666.17					
DEDUCTIONS								
DEDUCTIONS	C. L	Faral	Faranta and					
Code	Subject To	Employee	Employer 251.07					
400	4,666.17	233.31	251.97					
550	0.00	15.12	0.00					
580	0.00	1.53	0.00					
590	0.00	159.39	812.51					
595	0.00	6.35	0.00					
615	0.00	42.76	0.00					
	Total:	458.46	1,064.48					
RECAP 6630 - Grants De	• 1000	2.22		450.46	T	616.05	Net De	2.504
Earnings: 4,666.17	Benefits:	0.00	Deductions:	458.46	Taxes:	616.05	Net Pay:	3,591.

Page 128 of **51** 1/3/2024 4:43:55 PM

### Department: 6650 - Emerg Mgnt/Homeland Sec

			Direct Deposits: Check Amounts:	7,543.26 0.00				
EARNINGS				TAXES				
Pay Code		Units	Pay Amount	Code		Subject To	Employee	Employe
112.5 - HOL PRIMARY		16.00	467.50	Federal W/H		10,000.64	1,651.94	0.0
FLOAT		16.00	467.50	MC		10,528.72	152.66	152.6
Hourly		64.00	1,569.70	SS		10,528.72	652.78	652.7
SAL		-23.00	1,899.03	Unemployment		10,530.83	0.00	0.0
Vacation		8.00	271.29	, and a second and the second of the second		Total:	2,457.38	805.5
VAC-PAYOUT		240.00	5,886.39					
	Total:	321.00	10,561.41					
DEDUCTIONS								
Code	Subject To	Employee	Employer					
400	10,561.41	528.08	570.32					
550	0.00	30.58	0.00					
590	0.00	0.00	381.54					
595	0.00	2.11	0.00					
333	Total:	560.77	951.86					
RECAP 6650 - Emerg Mgn	t/Homeland Se	с						
Earnings: 10,561.41	Benefits:	0.00	Deductions:	560.77	Taxes:	2,457.38	Net Pay:	7,543.
EARNINGS				TAXES				
Pay Code		Units	Pay Amount	Code		Subject To	Employee	Employ
112.5 - HOL PRIMARY		24.00	604.34	Federal W/H		5,741.37	328.27	0.0
165 Stipend w/RET		0.00	34.62	MC		6,046.52	87.68	87.
FLOAT		8.00	166.39	SS		6,046.52	374.89	374.
Hourly		116.00	2,189.20	Unemployment		6,057.32	0.00	0.0
PEO		16.00	304.85	onemployment		Total:	790.84	462.
SAL		-7.00	2,695.43				, , , , , ,	,02
Uniform		0.00	25.00					
Vacation		4.00	83.19					
	Total:	161.00	6,103.02					
DEDUCTIONS								
Code	Subject To	Employee	Employer					
400	6,103.02	305.15	329.57					
550	0.00	45.70	0.00					
580	0.00	1.53	0.00					
	0.00	0.00	763.08					
			0.00					
590	0.00	2.11	0.00					
590 595	0.00	2.11 8.69						
590	0.00 0.00 <b>Total:</b>	8.69 363.18	0.00 0.00 1,092.65					
590 595	0.00 Total:	8.69	0.00					

Packet: PYPKT02893 - Payroll 12172023 thru 12302023 Payroll Set: 01 - Payroll Set 01

Department: 8700 - County Agent

			Total [	Direct Deposits:	4,519.67				
	Total Check Amounts: 0.00								
EARNINGS					TAXES				
Pay Code			Units	Pay Amount	Code		Subject To	Employee	Employer
112.5 - HOL PI	RIMARY		32.00	550.30	Federal W/H		5,323.12	383.15	0.00
FLOAT			8.00	184.54	MC		5,494.27	79.67	79.67
Hourly			72.00	1,419.89	SS		5,494.27	340.63	340.63
SAL			-29.00	3,348.23	Unemployment		5,502.96	0.00	0.04
		Total:	83.00	5,502.96			Total:	803.45	420.34
DEDUCTIONS									
Code		Subject To	Employee	Employer					
400		3,423.14	171.15	184.85					
590		0.00	0.00	763.08					
615		0.00	8.69	0.00					
		Total:	179.84	947.93					
RECAP 8700	- County Age	nt							
Earnings:	5,502.96	Benefits:	0.00	Deductions:	179.84	Taxes:	803.45	Net Pay:	4,519.67

Page 130 of **53** 1/3/2024 4:43:55 PM





143

**Employer** 

7,645.28

32,690.25

40,338.38

0.00

2.85



Packet: PYPKT02893 - Payroll 12172023 thru 12302023

Payroll Set: 01 - Payroll Set 01

**EARNINGS** 

Pay Period: 12/17/2023 - 12/30/2023

**Employee** 

42,161.80

7,645.28

32,690.25

82,497.33

0.00

Males Paid:

Females Paid: 124 **Total Employees:** 267

**Total Direct Deposits: Total Check Amounts:** 

410,216.03 6,187.63

> TAXES Code

> > Federal W/H

Unemployment

MC

SS

BENEFITS		
Pay Code	Units	Pay Amount
JP COMP EARNED	20.00	675.67
Total:	20.00	675.67

Subject To

499,348.66

527,261.74

527,261.74

485,129.87

Total:

165 Stipend w/RET       0.00       2,192         ADA Supplement       0.00       1,121         ADA/ETF Stipend       0.00       4,528	.15 .50
165 Stipend w/RET       0.00       2,192         ADA Supplement       0.00       1,121         ADA/ETF Stipend       0.00       4,528	.50
ADA Supplement         0.00         1,121           ADA/ETF Stipend         0.00         4,528	
ADA/ETF Stipend 0.00 4,528	.67
BEREAVEMENT 4.00 98	.37
	.62
CCP-OT 12.00 450	.60
DA Staff Supplement 0.00 994	.19
FH - LAW 43.00 1,037	.98
FLOAT 284.00 6,814	.69
Hourly 11,993.50 273,720	.70
JP COMP TAKEN 17.00 579	.58
Jud Stip 1.00 3,230	.77
LWOP 41.84 0	.00
OT 394.50 13,858	.78
PEO 1,182.50 25,905	.91
S 550.17 12,807	.15
SAL -474.50 124,679	.46
Uniform 0.00 2,147	.69
Vacation 773.24 20,398	.12
VAC-PAYOUT 283.92 6,690	.57
<b>Total:</b> 16,898.17 545,395	10

<b>DEDUCTIONS</b>	

Code	Subject To	Employee	Employer
400	542,114.40	27,105.77	29,274.12
520	0.00	807.31	0.00
530	0.00	115.38	0.00
550	0.00	2,266.30	0.00
551	0.00	2,718.22	0.00
552	0.00	192.30	0.00
560	0.00	75.00	0.00
580	0.00	175.95	0.00
590	0.00	9,437.07	84,672.46
595	0.00	416.32	0.00
610	0.00	81.34	0.00
615	0.00	3,103.23	0.00
	Total:	46,494.19	113,946.58

RECAP	01 - Pay	roll Set 01
-------	----------	-------------

Earnings:	545,395.18	Benefits:	675.67	Deductions:	46,494.19	Taxes:	82,497.33	Net Pay:	416,403.66

### **Caldwell County Agenda Item**

**AGENDA DATE:** January 23, 2024

**Type of Agenda Item:** Reoccurring Payment

**Subject:** To approve County Payroll Tax payment in the amount of

\$122,832.86 (12/17/2023 - 12/30/2023).

**Costs:** \$122,832.86

**Agenda Speakers:** Judge Haden/Kristianna Ortiz

Backup Materials: Attached

Total # of Pages:







Packet: PYPKT02893 - Payroll 12172023 thru 12302023

Payroll Set: 01 - Payroll Set 01

Pay Period: 12/17/2023 - 12/30/2023

Males Paid: 143

Females Paid: 124 267

Total Direct Deposits: 410,216.03 Total Employees: **Total Check Amounts:** 6,187.63

		Total	Heck Amounts.	0,167.03			rotar Emplo	1003. 207
EARNINGS				BENEFIT	S			
Pay Code		Units	Pay Amount	Pay Code	е		Units	Pay Amount
112.5 - HOL PRIMARY	1	1,792.00	44,121.68		JP COMP EARNED		20.00	675.67
165		0.00	16.15			Total:	20.00	675.67
165 Stipend w/RET		0.00	2,192.50					
ADA Supplement		0.00	1,121.67	TAXES				
ADA/ETF Stipend		0.00	4,528.37	Code		Subject To	Employee	Employer
BEREAVEMENT		4.00	98.62		Federal W/H	499,348.66	42,161.80	0.00
CCP-OT		12.00	450.60		MC	527,261.74	7,645.28	7,645.28
DA Staff Supplement		0.00	994.19		SS	527,261.74	32,690.25	32,690.25
FH - LAW		43.00	1,037.98		Unemployment	485,129.87	0.00	2.85
FLOAT		284.00	6,814.69			Total:	82,497.33	40,338.38
Hourly	1	1,993.50	273,720.70					
JP COMP TAKEN		17.00	579.58					
Jud Stip		1.00	3,230.77					
LWOP		41.84	0.00					
OT		394.50	13,858.78					
PEO		1,182.50	25,905.91		+ 11	I LIIAI.	120	
S		550.17	12,807.15		LIVIH	r-54711	01.80	
SAL		-474.50	124,679.46		1 1/1/1	f-\$42.11	UT I	
Uniform		0.00	2,147.69			-\$15,2	00 1	
Vacation		773.24	20,398.12		$\Lambda \Lambda \Lambda$	-\$15./	90 50	)
VAC-PAYOUT		283.92	6,690.57		1010	, 112,2	10.54	
Т	otal: 1	6,898.17	545,395.18		<i>-</i> -	٠, , , ,	- 2 - 0	
					55	-\$65,2	80.50	
DEDUCTIONS						1 45,0	100.00	
Code	Subject To	Employee	Employer					
400	542,114.40	27,105.77	29,274.12		1		20 01	_
520	0.00	807.31	0.00		4	5/22/8	3L. XV	)
530	0.00	115.38	0.00		4	12210	0-10	
550	0.00	2,266.30	0.00					
551	0.00	2,718.22	0.00					
552	0.00	192.30	0.00					
560	0.00	75.00	0.00					
580	0.00	175.95	0.00					
590	0.00	9,437.07	84,672.46					
595	0.00	416.32	0.00					
610	0.00	81.34	0.00					
615	0.00	3,103.23	0.00					
	Total:	46,494.19	113,946.58					
RECAP 01 - Payroll Set	01							
NECAP UI - Payroll Set	OI.							

46,494.19

Deductions:

675.67

Benefits:

82,497.33

Taxes:

Net Pay:

416,403.66

Earnings: 545,395.18

### **Caldwell County Agenda Item**

**AGENDA DATE:** January 23, 2024

**Type of Agenda Item:** Departmental Report

**Subject:** To accept the Caldwell County Constable PCT #3 2023 Racial

Profiling Report.

Costs: None

Agenda Speakers: Judge Haden

Backup Materials: Attached

Total # of Pages: 18

Agency Name:	CALDWELL COUNTY CONSTABLE PRECINCT	3	
Reporting Date:	1/3/2024		
TCOLE Agency Nu	ımber:		
Chief Administrato	or: Chief Deputy Steven Kenney		
Agency Contact: (	Chief Deputy Steven Kenney		
Phone: (512) 23	34-0608		
Email: steve.ker	nney@co.caldwell.tx.us		
Mailing Address:	9675 Hwy 142, Maxwell, TX 78566		
This Agency filed a	a full report		
CALDWEL CONSTABLE		itten policy on racial profiling. Our policy	:
l) clearly defir	nes acts constituting racial profiling;		
		CALDWELL COUNTY	
2) strictly prol	hibits peace officers employed by the	CONSTABLE PRECINCT 3	from engaging
in racial pr	rofiling;		
	s a process by which an individual may file a d DWELL COUNTY CONSTABLE PRECINCT 3 if the in CALDWELL COUNTY CONSTABLE PRECINCT 3	complaint with the ndividual believes that a peace officer en has engaged in racial profiling with	
to the indiv		<del></del>	
4) provides pu	ublic education relating to the agency's compl	aint process;	
CALI	CALDWEL	st a peace officer employed by the ter an investigation, is shown to have en L COUNTY CONSTABLE	gaged in
raciai profii	ling in violation of the	PRECINCT 3	
6) requires co	ollection of information relating to motor vehic	le stops in which a citation is issued and	l
to arrests r	made as a result of those stops, including info	rmation relating to:	
a. the	e race or ethnicity of the individual detained;		
	ether a search was conducted and, if so, whe	ether the individual detained consented t	0

<ul> <li>c. whether the peace officer knew the race or ethnicity of the individual detained before detaining that individual;</li> </ul>
detailing that individual,
d. whether the peace officer used physical force that resulted in bodily injury during the stop;
e. the location of the stop;
f. the reason for the stop.
7) requires the chief administrator of the agency, regardless of whether the administrator is elected,
employed, or appointed, to submit an annual report of the information collected under Subdivision
(6) to:
a. the Commission on Law Enforcement; and
<ul> <li>b. the governing body of each county or municipality served by the agency, if the agency is an agency of a county, municipality, or other political subdivision of the state.</li> </ul>
The CALDWELL COUNTY CONSTABLE PRECINCT 3  has satisfied the statutory data audit requirements as prescribed in Article 2, 133(c), Code of Criminal Procedure during the reporting period.
Article 2, 135(c), code of chilinal Procedure during the reporting period.
Executed by: Chief Deputy Steven Kenney
Who are the same of the same o
Date: 1/3/2024

### CALDWELL COUNTY CONSTABLE PRECINCT 3 1/1/2023 - 12/31/2023

Total stops: <u>1,361</u> <u>100.00%</u>

Street address or approximate location of the stop

 City street:
 19
 1.40%

 US highway:
 53
 3.89%

 State highway:
 1,086
 79.79%

 County road:
 184
 13.52%

Private property or other: 19 1.40%

Was race or ethnicity known prior to stop?

Yes: <u>17</u> <u>1.25%</u> No: <u>1,344</u> <u>98.75%</u>

Race or ethnicity

Alaska Native/American Indian: <u>3</u> <u>0.22%</u>

Asian/Pacific Islander: <u>24</u> <u>1.76%</u>

Black: 100 7.35% White: 592 43.50%

Hispanic/Latino: 642 47.17%

Gender

Female:

Total <u>490</u> <u>36.00%</u>

 Alaska Native/American Indian
 1
 0.20%
 Asian/Pacific Islander
 8
 1.63%

 Black
 38
 7.76%
 White
 228
 46.53%
 Hispanic/Latino
 215
 43.88%

Male:

Total <u>871</u> <u>64.00%</u>

 Alaska Native/American Indian
 2
 0.23%
 Asian/Pacific Islander
 16
 1.84%

 Black
 62
 7.12%
 White
 364
 41.79%
 Hispanic/Latino
 427
 49.02%

# CALDWELL COUNTY CONSTABLE PRECINCT 3 1/1/2023 - 12/31/2023

Reason fo	or stop?								
Violation of I	aw:								
Total	<u>25</u>	<u>1.84%</u>							
	Alaska Nati	ve/American Indian	<u>0</u>	<u>C</u>	0.00%	Asian/P	acific Islander	<u>0</u>	0.00%
	Black <u>0</u>	0.00%	White	<u>12</u>		<u>48.00%</u>	Hispanic/Latino	<u>13</u>	<u>52.00%</u>
Preexisting k	nowledge:								
Total	<u>.5</u>	<u>0.37%</u>							
		ve/American Indian	<u>0</u>		0.00%		acific Islander	<u>0</u>	0.00%
	Black <u>1</u>	<u>4.00%</u>	White	<u>3</u>		<u>12.00%</u>	Hispanic/Latino	<u>1</u>	<u>4.00%</u>
Moving traffi									
Total	<u>1,153</u>	<u>84.72%</u>	_	_					• • • • • • • • • • • • • • • • • • • •
		ve/American Indian	<u>2</u>		<u>0.17%</u>		acific Islander	<u>24</u>	<u>2.08%</u>
Malatala Incess	Black <u>86</u>	<u>7.46%</u>	White	<u>508</u>		<u>44.06%</u>	Hispanic/Latino	<u>533</u>	<u>46.23%</u>
Vehicle traffi		12.000/							
Total	178	13.08%	1		n E60/	Acian/D	acific Islander	0	0.000/-
	Black 13	ve/American Indian <u>7.30%</u>	<u>1</u> White	<u>69</u>	0.56%	38.76%	Hispanic/Latino	<u>0</u> _95	<u>0.00%</u> <u>53.37%</u>
	DIACK 15	<u>7.50 / 0</u>	VVIIICE	<u>05</u>		<u> 30.70 70</u>	r iispariic/ Latirio	<u>95</u>	<u> </u>
Was a se	arch conc	lucted?							
Yes:									
Total	<u>7</u>	0.51%							
	Alaska Nati	ve/American Indian	<u>0</u>	<u>C</u>	0.00%	Asian/P	acific Islander	<u>0</u>	0.00%
	Black <u>1</u>	<u>14.29%</u>	White	2		<u>28.57%</u>	Hispanic/Latino	<u>4</u>	<u>57.14%</u>
No:									
Total	1,354	<u>99.49%</u>							
	Alaska Nati	ve/American Indian	<u>3</u>	<u>C</u>	0.22%	Asian/P	acific Islander	<u>24</u>	<u>1.77%</u>
	Black 99	<u>7.31%</u>	White	<u>590</u>		<u>43.57%</u>	Hispanic/Latino	<u>638</u>	<u>47.12%</u>
Reason fo	or Search	?							
Consent:									
Total	<u>2</u>	<u>0.15%</u>							
	Alaska Nati	ve/American Indian	<u>0</u>	<u>C</u>	0.00%	Asian/P	acific Islander	<u>0</u>	0.00%
	Black <u>0</u>	0.00%	White	<u>1</u>		<u>50.00%</u>	Hispanic/Latino	<u>1</u>	<u>50.00%</u>
Contraband:									
Total	<u>1</u>	<u>0.07%</u>							
	Alaska Nati	ve/American Indian	<u>0</u>	<u>C</u>	0.00%	Asian/P	acific Islander	<u>0</u>	0.00%
	Black <u>0</u>	<u>0.00%</u>	White	<u>1</u>		<u>100.00%</u>	Hispanic/Latino	<u>0</u>	0.00%

### CALDWELL COUNTY CONSTABLE PRECINCT 3 1/1/2023 - 12/31/2023

Probable cau	se:			
Total	<u>0.00%</u>			
	Alaska Native/American Indian	<u>0.00%</u>	Asian/Pacific Islander <u>0</u>	<u>0.00%</u>
	Black <u>0</u> <u>0.00%</u>	White <u>0</u>	<u>0.00%</u> Hispanic/Latino <u>0</u>	0.00%
Inventory:				
Total	<u>1</u>			
	Alaska Native/American Indian	<u>0</u>	Asian/Pacific Islander <u>0</u>	
	Black <u>0</u>	White <u>0</u>	Hispanic/Latino <u>1</u>	
Incident to a				
Total	<u>3</u> <u>0.07%</u>			
	Alaska Native/American Indian	<u>0</u> <u>0.00%</u>	Asian/Pacific Islander <u>0</u>	<u>0.00%</u>
	Black <u>1</u> <u>0.00%</u>	White <u>0</u>	0.00% Hispanic/Latino <u>2</u>	<u>100.00%</u>
Was Conf	raband discovered?			
Yes:			Did the finding result in arrest (total should equa	al
Total	<u>2</u> <u>0.15%</u>		previous column)?	
	Alaska Native/American Indian	<u>0</u> <u>0.00%</u>	Yes <u>0</u> <u>0.00%</u> No <u>0</u>	0.00%
	Asian/Pacific Islander <u>0</u>	0.00%	Yes <u>0</u> <u>0.00%</u> No <u>0</u>	0.00%
	Black <u>1</u> <u>50.00%</u>		Yes <u>0</u> <u>0.00%</u> No <u>1</u>	100.00%
	White <u>1</u> <u>50.00%</u>		Yes <u>0</u> <u>0.00%</u> No <u>1</u>	<u>100.00%</u>
	Hispanic/Latino <u>0</u>	<u>0.00%</u>	Yes <u>0</u> <u>0.00%</u> No <u>0</u>	<u>0.00%</u>
No:				
Total	<u>5</u> <u>0.37%</u>			
	Alaska Native/American Indian	0 0.00%	Asian/Pacific Islander <u>0</u>	<u>0.00%</u>
	Black <u>0</u> <u>0.00%</u>	White <u>1</u>	20.00% Hispanic/Latino <u>4</u>	<u>80.00%</u>
Description				
Description	on of contraband			
Drugs:				
Total	<u>1</u> <u>0.07%</u>			
	Alaska Native/American Indian	<u>0</u> <u>0.00%</u>	Asian/Pacific Islander <u>0</u>	<u>0.00%</u>
	Black <u>1</u> <u>100.00%</u>	<u>6</u> White <u>0</u>	0.00% Hispanic/Latino <u>0</u>	0.00%
Currency:				

Total <u>0</u>

0.00%

# Racial Profiling Report | Full Report CALDWELL COUNTY CONSTABLE PRECINCT 3

### 1/1/2023 - 12/31/2023

	Alaska	Native/Amer	ican Indian	<u>0</u>		0.00%	Asian/	Pacific Islander	<u>0</u>	0.00%
	Black	<u>0</u>	0.00%	White	0		<u>0.00%</u>	Hispanic/Latino	<u>0</u>	0.00%
Weapons:										
Total	0	0.0	<u>)0%</u>							
	Alaska	Native/Amer	ican Indian	<u>0</u>		0.00%	Asian/	Pacific Islander	<u>0</u>	<u>0.00%</u>
	Black	<u>0</u>	0.00%	White	0		0.00%	Hispanic/Latino	<u>0</u>	<u>0.00%</u>
Alcohol:										
Total	<u>1</u>	0.0	<u>)7%</u>							
	Alaska	Native/Amer	ican Indian	<u>0</u>		0.00%	Asian/	Pacific Islander	<u>0</u>	<u>0.00%</u>
	Black	<u>0</u>	0.00%	White	<u>1</u>		100.00%	Hispanic/Latino	<u>0</u>	<u>0.00%</u>
Stolen proper	rty:									
Total	0	<u>0.0</u>	<u>)0%</u>							
	Alaska	Native/Amer	ican Indian	<u>0</u>		<u>0.00%</u>	Asian/	Pacific Islander	<u>0</u>	<u>0.00%</u>
	Black	<u>0</u>	0.00%	White	0		<u>0.00%</u>	Hispanic/Latino	<u>0</u>	0.00%
Other:										
Total	0	<u>0.0</u>	<u>)0%</u>							
	Alaska	Native/Amer	ican Indian	<u>0</u>		0.00%	Asian/	Pacific Islander	<u>0</u>	<u>0.00%</u>
	Black	<u>0</u>	<u>0.00%</u>	White	<u>0</u>		0.00%	Hispanic/Latino	<u>0</u>	0.00%
Result of	the st	ор								
Verbal warnir	ng:									
Total	132	<u>9.7</u>	<u>70%</u>							
	Alaska	Native/Amer	ican Indian	<u>1</u>		<u>0.76%</u>	Asian/	Pacific Islander	<u>1</u>	<u>0.76%</u>
	Black	<u>14</u>	<u>10.61%</u>	White	67		<u>50.76%</u>	Hispanic/Latino	<u>49</u>	<u>37.12%</u>
Written warn	ing:									
Total	<u>355</u>	<u>26.</u>	<u>08%</u>							
	Alaska	Native/Amer	ican Indian	<u>0</u>		0.00%	Asian/	Pacific Islander	<u>5</u>	<u>1.41%</u>
	Black	<u>25</u>	<u>7.04%</u>	White	198	<u> </u>	<u>55.77%</u>	Hispanic/Latino	<u>127</u>	<u>35.77%</u>
Citation:										
Total	<u>867</u>	<u>63</u>	<u>.70%</u>							
	Alaska	Native/Amer	ican Indian	<u>2</u>		<u>0.23%</u>	Asian/	Pacific Islander	<u>18</u>	<u>2.08%</u>
	Black	<u>61</u>	<u>7.04%</u>	White	325	<u> </u>	<u>37.49%</u>	Hispanic/Latino	<u>461</u>	<u>53.17%</u>

# Racial Profiling Report | Full Report CALDWELL COUNTY CONSTABLE PRECINCT 3 1/1/2023 - 12/31/2023

Written warn	ing and arr	est:							
Total	4	0.29%							
	Alaska Na	ative/American Indian	<u>0</u>		0.00%	Asian/	/Pacific Islander	<u>0</u>	<u>0.00%</u>
	Black 0	0.00%	White	_1		<u>25.00%</u>	Hispanic/Latino	<u>3</u>	<u>75.00%</u>
Citation and a	arrest:								
Total	<u>3</u>	<u>0.22%</u>							
	Alaska Na	ative/American Indian	<u>0</u>		0.00%	Asian/	Pacific Islander	<u>0</u>	<u>0.00%</u>
	Black 0	0.00%	White	_1		<u>33.33%</u>	Hispanic/Latino	<u>2</u>	<u>66.67%</u>
Arrest:									
Total	<u>0</u>	<u>0.00%</u>							
		tive/American Indian	<u>0</u>		<u>0.00%</u>	Asian/	/Pacific Islander	<u>0</u>	<u>0.00%</u>
	Black 0	0.00%	White	0		0.00%	Hispanic/Latino	<u>0</u>	<u>0.00%</u>
Arrest bas	sed on								
Violation of P	enal Code:								
Total	<u>0</u>	<u>0.00%</u>							
	Alaska Na	ative/American Indian	<u>0</u>		0.00%	Asian/	/Pacific Islander	<u>0</u>	<u>0.00%</u>
	Black 0	0.00%	White	0		0.00%	Hispanic/Latino	<u>0</u>	0.00%
Violation of T	raffic Law:								
Total	<u>0</u>	<u>0.00%</u>							
	Alaska Na	ntive/American Indian	<u>0</u>		0.00%		/Pacific Islander	<u>0</u>	0.00%
	Black 0	· <u></u>	White	0		<u>0.00%</u>	Hispanic/Latino	<u>0</u>	<u>0.00%</u>
Violation of C	•								
Total	<u>0</u>	<u>0.00%</u>							
		ative/American Indian	<u>0</u>		0.00%		/Pacific Islander	0	0.00%
	Black <u>0</u>	0.00%	White	0		0.00%	Hispanic/Latino	<u>0</u>	<u>0.00%</u>
Outstanding '		0.510/							
Total	<u>7</u>	<u>0.51%</u>	0		0.000/	A *	(De ciC e Televideo	0	0.000/
		ative/American Indian	0	_	0.00%		/Pacific Islander	<u>0</u>	<u>0.00%</u>
	Black 0	<u>0.00%</u>	White	<u>2</u>		<u>28.57%</u>	Hispanic/Latino	<u>5</u>	<u>71.43%</u>

<u>47.17%</u>

### Racial Profiling Report | Full Report

### CALDWELL COUNTY CONSTABLE PRECINCT 3 1/1/2023 - 12/31/2023

Was physical force resulting in bodily injury used during stop?

7.35%

Yes:											
	Total	0	0.00%	<u>)</u>							
		Alaska	Native/American	Indian	<u>0</u>		0.00%	Asian,	/Pacific Islander	<u>0</u>	<u>0.00%</u>
		Black	<u>0</u>	0.00%	White	0		0.00%	Hispanic/Latino	<u>0</u>	0.00%
No:											
	Total	1,361	100.00	<u>)%</u>							
		Alaska	Native/American	Indian	3		0.22%	Asian	/Pacific Islander	24	1.76%

White

### Number of complaints of racial profiling?

100

Black

Total 0 <u>0.00%</u>		
Resulted in disciplinary action	0	<u>0.00%</u>
Did not result in disciplinary action	n 0	0.00%

Submitted electronically to the

43.50%

Hispanic/Latino

642



The Texas Commission on Law Enforcement

### CALDWELL COUNTY CONSTABLE PRECINCT 3 1/1/2023 - 12/31/2023

### **Comparative Analysis**

### Motor Vehicle Stops vs. Gender Ethnic Population of Service Area

**CALDWELL COUNTY CONSTABLE PRECINCT 3** 

Racial Profile Data Provided by Kologik COPsync Mobile	# of Stops	% of Stops
Male	871	64.00%
Female	490	36.00%
Alaska Native/American Indian	3	0.22%
Asian/Pacific Islander	24	1.76%
Black	100	7.35%
White	592	43.50%
Hispanic/Latino	642	47.17%

Agency Service Area Demographics Provided by Agency Official (Not Kologik)	Total Number	% of Population
Male	23,817	50.9%
Female	22,974	49.1%
Alaska Native/American Indian		1.8%
Asian/Pacific Islander		1.0%
Black		6.4%
White		33.5%
Hispanic/Latino		55.5%
Other/Not Reported Above		1.8%

DATA SOURCE USED FOR AGENCY SERVICE AREA DEMOGRAPHICS:

The County Information Program, Texas Association of Counties and US Census Quick Facts

#### ADDITIONAL INFORMATION THAT MAY INFLUENCE AND/OR IMPACT DATA REPORTED:

This form is produced in accordance with the Texas Code of Criminal Procedure Article 2.134 as required by the Texas Occupation Code Section 1701.164 and the Texas Commission on Law Enforcement. The Agency Service Area Demographics data was derived from available public data sources such as the US Census Bureau and other statistical services available to the reporting agency.



# Racial Profiling Report | Full

Agency Name: CALDWELL CO. CONST. PCT. 3

Reporting Date: 01/03/2024 TCOLE Agency Number:

Chief Administrator: MICHAEL J. BELL

Agency Contact Information:

Phone: (512) 357-6729

Email: michael.bell@co.caldwell.tx.us

Mailing Address:

P.O. BOX 145

MAXWELL, TX 78656

This Agency filed a full report

<u>CALDWELL CO. CONST. PCT. 3</u> has adopted a detailed written policy on racial profiling. Our policy:

- 1) clearly defines acts constituting racial profiling;
- 2) strictly prohibits peace officers employed by the <u>CALDWELL CO. CONST. PCT. 3</u> from engaging in racial profiling;
- 3) implements a process by which an individual may file a complaint with the <u>CALDWELL CO. CONST. PCT.</u> 3 if the individual believes that a peace officer employed by the <u>CALDWELL CO. CONST. PCT.</u> 3 has engaged in racial profiling with respect to the individual;
- 4) provides public education relating to the agency's complaint process;
- 5) requires appropriate corrective action to be taken against a peace officer employed by the <u>CALDWELL CO.</u> <u>CONST. PCT. 3</u> who, after an investigation, is shown to have engaged in racial profiling in violation of the <u>CALDWELL CO. CONST. PCT. 3</u> policy;
- 6) requires collection of information relating to motor vehicle stops in which a warning or citation is issued and to arrests made as a result of those stops, including information relating to:
  - a. the race or ethnicity of the individual detained;
  - b. whether a search was conducted and, if so, whether the individual detained consented to the search;
  - c. whether the peace officer knew the race or ethnicity of the individual detained before detaining that individual:
  - d. whether the peace officer used physical force that resulted in bodily injury during the stop;
  - e. the location of the stop;
  - f. the reason for the stop.
- 7) requires the chief administrator of the agency, regardless of whether the administrator is elected, employed, or appointed, to submit an annual report of the information collected under Subdivision (6) to:
  - a. the Commission on Law Enforcement; and
  - b. the governing body of each county or municipality served by the agency, if the agency is an agency of a county, municipality, or other political subdivision of the state.

The CALDWELL CO. CONST. PCT. 3 has satisfied the statutory data audit requirements as prescribed in Article

1 of 9 **67** 

2.133(c), Code of Criminal Procedure during the reporting period.

Executed by: STEVEN E. KENNEY Chief Deputy

Date: 01/03/2024

2 of 9 68

### Total stops: 1361

Street a	ddress or approximate location of th	ne stop
City	street	19
US h	ighway	53
Coun	ity road	184
State	highway	1086
Priva	te property or other	19
Was rac	ce or ethnicity known prior to stop?	
Yes		17
No		1344
Race / E	Ethnicity	
Alask	ca Native / American Indian	3
Asiar	n / Pacific Islander	24
Black	•	100
White	9	592
Hispa	anic / Latino	642
Gender		
Fema	le	490
	Alaska Native / American Indian	1
	Asian / Pacific Islander	8
	Black	38
	White	228
	Hispanic / Latino	215
Male		871
	Alaska Native / American Indian	2
	Asian / Pacific Islander	16
	Black	62
	White	364
	Hispanic / Latino	427
Reason	for stop?	
Viola	tion of law	25
	Alaska Native / American Indian	0
	Asian / Pacific Islander	0
	Black	0
	White	12

	Hispanic / Latino	13
Pre	existing knowledge	5
	Alaska Native / American Indian	0
	Asian / Pacific Islander	0
	Black	1
	White	3
	Hispanic / Latino	1
Mov	ring traffic violation	1153
	Alaska Native / American Indian	2
	Asian / Pacific Islander	24
	Black	86
	White	508
	Hispanic / Latino	533
Veh	icle traffic violation	178
	Alaska Native / American Indian	1
	Asian / Pacific Islander	0
	Black	13
	White	69
	Hispanic / Latino	95
Was a	search conducted?	
Yes		7
	Alaska Native / American Indian	0
	Asian / Pacific Islander	0
	Black	1
	White	2
	Hispanic / Latino	4
No	mopanio, Laune	1354
	Alaska Native / American Indian	3
	Asian / Pacific Islander	24
	Black	99
	White	590
	Hispanic / Latino	638
Reaso	n for Search?	
Con	sent	2
	Alaska Native / American Indian	0
	Asian / Pacific Islander	0
	Black	0
	White	1

4 of 9 **70** 

	Hispanic / Latino	1				
Contraband		1				
	Alaska Native / American Indian	0				
	Asian / Pacific Islander	0				
	Black	0				
	White	1				
	Hispanic / Latino	0				
Probable		0				
	Alaska Native / American Indian	0				
	Asian / Pacific Islander	0				
	Black	0				
	White	0				
	Hispanic / Latino	0				
Inventory		1				
	Alaska Native / American Indian	0				
	Asian / Pacific Islander	0				
	Black	0				
	White	0				
	Hispanic / Latino	1				
Incident to arrest		3				
	Alaska Native / American Indian	0				
	Asian / Pacific Islander	0				
	Black	1				
	White	0				
	Hispanic / Latino	2				
Was C	ontraband discovered?					
Yes		2	Did th	e findin	g result in	arrest?
			(total s	should e	qual previo	us column)
	Alaska Native / American Indian	0	Yes	0	No	0
	Asian / Pacific Islander	0	Yes	0	No	0
	Black	1	Yes	0	No	1
	White	1	Yes	0	No	1
	Hispanic / Latino	0	Yes	0	No	0
No		5				
	Alaska Native / American Indian	0				
	Asian / Pacific Islander	0				
	Black	0				
	White	1				
	Hispanic / Latino	4				

5 of 9 **71** 

#### **Description of contraband** 1 **Drugs** 0 Alaska Native / American Indian Asian / Pacific Islander 0 Black 1 0 White 0 Hispanic / Latino 0 Weapons Alaska Native / American Indian 0 Asian / Pacific Islander 0 Black 0 0 White 0 Hispanic / Latino 0 Currency Alaska Native / American Indian 0 Asian / Pacific Islander 0 Black 0 White 0 0 Hispanic / Latino Alcohol 1 Alaska Native / American Indian 0 Asian / Pacific Islander 0 0 Black White 1 **Hispanic / Latino** 0 Stolen property 0 Alaska Native / American Indian 0 Asian / Pacific Islander 0 0 Black White 0 **Hispanic / Latino** 0 Other 0 Alaska Native / American Indian 0 Asian / Pacific Islander 0 Black 0 White 0 0 Hispanic / Latino Result of the stop

Verbal warning

132

	Alaska Native / American Indian	1
	Asian / Pacific Islander	1
	Black	14
	White	57
	Hispanic / Latino	49
Writt	ten warning	355
	Alaska Native / American Indian	0
	Asian / Pacific Islander	5
	Black	25
	White	198
	Hispanic / Latino	127
Citat	ion	867
	Alaska Native / American Indian	2
	Asian / Pacific Islander	18
	Black	61
	White	325
	Hispanic / Latino	461
Writt	ten warning and arrest	4
	Alaska Native / American Indian	0
	Asian / Pacific Islander	0
	Black	0
	White	1
	Hispanic / Latino	3
Citat	ion and arrest	3
	Alaska Native / American Indian	0
	Asian / Pacific Islander	0
	Black	0
	White	1
	Hispanic / Latino	2
Arres	st	0
	Alaska Native / American Indian	0
	Asian / Pacific Islander	0
	Black	0
	White	0
	Hispanic / Latino	0
Arrest k	pased on	
Viola	tion of Penal Code	0
	Alaska Native / American Indian	0
	Asian / Pacific Islander	0

7 of 9 **73** 

	Black	0
	White	0
	Hispanic / Latino	0
Violat	ion of Traffic Law	0
	Alaska Native / American Indian	0
	Asian / Pacific Islander	0
	Black	0
	White	0
	Hispanic / Latino	0
Violat	ion of City Ordinance	0
	Alaska Native / American Indian	0
	Asian / Pacific Islander	0
	Black	0
	White	0
	Hispanic / Latino	0
Outst	anding Warrant	7
	Alaska Native / American Indian	0
	Asian / Pacific Islander	0
	Black	0
	White	2
	Hispanic / Latino	5
as phy	sical force resulting in bodily injury	used d
Yes		0
	Alaska Native / American Indian	0
	Asian / Pacific Islander	0
	Black	0
	White	0

uring stop? Wa

162		U
	Alaska Native / American Indian	0
	Asian / Pacific Islander	0
	Black	0
	White	0
	Hispanic / Latino	0
	Resulting in Bodily Injury To:	
	Suspect	0
	Officer	0
	Both	0
No		1361
	Alaska Native / American Indian	3
	Asian / Pacific Islander	24
	Black	100
	White	592
	Hispanic / Latino	642

8 of 9 74

#### Number of complaints of racial profiling

Total	0
Resulted in disciplinary action	0
Did not result in disciplinary action	0

#### **Comparative Analysis**

Use TCOLE's auto generated analysis	
Use Department's submitted analysis	X

#### **Optional Narrative**

N/A

Submitted electronically to the



The Texas Commission on Law Enforcement

9 of 9 **75** 

**AGENDA DATE:** January 23, 2024

**Type of Agenda Item:** Contract/ILA

**Subject:** To ratify election services contracts with local political parties

to conduct their primary elections.

**Costs:** \$0.00

**Agenda Speakers:** Devante Coe

Backup Materials: Attached

# ELECTION SERVICES CONTRACT BETWEEN CALDWELL COUNTY AND A LOCAL POLITICAL PARTY FOR PRIMARY ELECTION SERVICES

THIS CONTRACT is made and entered into by and between the Caldwell County Democratic Party, acting by and through the Chair of its County Executive Committee, Alfredo Muñoz, hereinafter referred to as the "Party," and Caldwell County, by and through its County Election Administrator, hereinafter referred to as the "Contracting Officer," under the authority of Section 31.092(b), Texas Election Code and relating to the conduct and supervision of the Party's Primary Election on MARCH 5, 2024, (hereinafter referred to as the "election" or "primary election"), and the Party's Runoff Primary Election, if necessary, on MAY 28, 2024, (hereinafter referred to as the "runoff election").

THIS CONTRACT is entered into for and in consideration of the mutual covenants and promises hereinafter set out, and for the purpose of ensuring that the Contracting Officer and the Party understand the tasks each is to perform in connection with the election and the runoff election:

- 1. Duties and Services of the Contracting Officer. The Contracting Officer shall be responsible for performing the following duties and furnishing the following services and in connection with the election and runoff election. Pursuant to Chapter 173 of the Texas Election Code, election services, equipment, and materials ordered from a Texas-certified voting system vendor shall be reported to the Office of the Secretary of State ("SOS") by the vendor and the SOS shall pay the vendor directly. Election services, equipment, and materials described in this contract provided by the contracting officer shall be reported to the SOS via the SOS-prescribed primary finance system by the contracting officer and the SOS shall pay the contracting officer directly. Any statutory duties required of the contracting officer shall be a cost borne by the county. Costs not payable with state appropriated primary funds, including candidate filing fees, shall be paid from non-state funded sources.
- 1.1 Promptly after being advised by the Party of the designated polling places, contact the owners or custodians of the designated polling places and arrange for their use in the election and runoff election. The Party agrees to the concurrent use of said polling places and central count station with any other political party contracting with the Contracting Officer for the primary election.
- 1.2 Conduct one or more election schools, and notify the election judges of the date(s), time(s), and place(s) of such schools. (This does not imply that election judges or clerks will be paid for attending such schools. See 1 T.A.C. §§ 81.120(a) & 81.121(c).
- 1.3 Program, or arrange to have programmed, the ballot.
- Post on the county's internet website and arrange to have published the legal notice of the first test of the electronic tabulating equipment as proved in Section 127.096 Texas Election Code, and/or the legal notice of the logic and accuracy test of the direct recording electronic ("DRE") voting machines as provided in Section 129.023(b), Texas Election Code, as applicable, and conduct all required tests of the electronic tabulating equipment under Sections 127.096-127.098, Texas Election Code, the voting system that uses DRE voting machines under 129.021-129.023, Texas Election Code, or the voting system that used other electronic voting systems in accordance with advisories issued by the Texas Secretary of State (hereinafter referred to as "SOS"), respectively.
- 1.5 In accordance with section 172.1112, Texas Election Code, post a notice of the election (and of any runoff election) and a notice of any consolidated precincts, if applicable, on the county's Internet website. If the party does not maintain a website, the notice must be posted on the bulletin board used for posting notices of meetings of commissioner's court. The notice must contain the information set forth in Section 4.004, Texas Election Code and be posted within the time frame set forth in Section 4.003(b), Texas election Code.

Election Services Contract Primary Election Services

- 1.6 Procure and distribute all necessary election supplies, including without limitations, ballots, election kits, office supplies such as paperclips, pens, etc., ballot boxes, and voting booths.
- 1.7 Procure all necessary voting machines and equipment, prepare them for use at the early voting locations and at the election day polling places, and transport them (arrange to have them transported) to and from the early voting locations and at the election day polling places.
- Arrange for the use of a central counting/central accumulation station and for the central counting station manager and tabulating personnel and equipment needed at the counting/accumulation station and assist in the preparation of programs and the test materials for the tabulation of ballots to be used with electronic voting equipment.
- 1.9 Obtain voter registration lists from the voter registrar to be used during early voting and on election day.
- 1.10 As requested by the Party, assist in the general overall supervision of the election and the runoff election and provide advisory services in connection with the decisions to be made and the actions to be taken by the officers of the Party who are responsible for holding the election and the runoff elections.
- 1.11 Prepare the unofficial tabulation of precinct results on election night in accordance with Section 172.113, Texas Election Code.
- 1.12 Submit Election Night Returns ("ENR") electronically to the Texas Secretary of State (hereinafter to as "SOS") in the form requested by the SOS in accordance with Chapter 68, Texas Election Code.
- 1.13 Prepare and submit to the SOS an electronic report of the number of votes, including early voting votes, received in each county election precinct by each candidate for the offices of President and Vice-President of the United States (if applicable), statewide offices, the offices of U.S. Representative, state senator, or state representative, district offices, county or precinct offices in accordance with Sections 67.017 and 172.124, Texas Election Code.
- 2 Duties and Services of the Party. The Party shall be responsible for performing the following duties in connection with the election and the runoff election:
- 2.1 In accordance with Sections 42.002(a)(3), 42.009 and 43.003, Texas Election Code, and in conjunction and agreement with any other party contracting with the Contracting Officer for the primary election, determine whether there will be a consolidation of county voting precincts for the election and the runoff election, designate the polling place for each voting precinct for the election and runoff election, and advise the Contracting Officer of any such consolidations and the names and addresses of the polling places and the contact persons for them. The Party agrees to submit to the Contracting Officer said mutual list of polling places for each voting precinct. The Party will draft the notice of election for the primary election and subsequent runoff election, if any.
- 2.2 Appoint a presiding and an alternate judge for each election day polling place, a presiding and an alternate judge for the central counting station, and a presiding judge for the early voting ballot board and promptly provide the names and contact information to the Contracting Officer. (It is the responsibility of the presiding judges to appoint the appropriate number of election clerks.) The Party also agrees to provide to the Contracting Officer a list of central counting station workers that has been consented to by any other political party contracting with the Contracting Officer for election services in the primary election.
- Appoint in accordance with Sections 127.002, 127.003, and 127.004, Texas Election Code, the counting station manager, tabulation supervisor, and assistants to the tabulation supervisor that usually perform these functions in the county for elections ordered by the governor, the county judge or commissioner's court.
- 2.4 Notify the election judges of the election and the runoff election in accordance with Section 4.007, Texas Election Code.

- As soon as possible after the final candidate filing deadline (or in the case of a runoff election, after the canvass of the election) to allow sufficient time to prepare the ballot and to conduct any necessary logic and accuracy testing so that ballots going overseas may be mailed no later than 45 days before the election dates for the election and the runoff election, certify in writing to the Contracting Officer (i) the candidates' names (as they are to appear on the ballot) and offices, and (ii) any referenda under Section 172.087, Texas Election Code (in English, Spanish, and any other required languages) that are to appear on the ballot.
- 2.6 Supervise the overall conduct of the election in the county, including the tabulation of results as set forth in Section 31.092(d), Texas Election Code.

#### 3. Compensation, Billing, and Payment.

- 3.1 For the performance of duties and services and the providing of equipment and supplies under Paragraph 1 above, the Party shall pay the Contracting Officer for the actual expenses he/she incurs in accordance with Section 31.100, Texas Election Code and the leasing fees allowed under Section 123.033 (e) and (f), Texas Election Code, including without limitation, the costs and expenses of election supplies; newspaper publication of the test notice only; use of voting machines and equipment; wages and salaries of the precinct election judges, alternate judges, and election clerks, members of the early voting ballot board, and central counting station personnel; programming the ballot; logic and accuracy testing, and voting machines and equipment transportation. Provided, that nothing shall be construed as permitting the Contracting Officer to be paid for costs or expenses for which reimbursement is not allowed under section 31.100 or other sections of the Texas Election Code or under the SOS administrative rules or advisories relating to primary funds.
- 3.2 For the performance of duties and services and the providing of equipment and supplies under Paragraph 1 above, the Party shall pay the Contracting Officer a fee of 10% of the total amount of the Contract (but not less than \$75) in accordance with Section 31.100(d), Texas Election Code.
- 3.3 Notwithstanding anything to the contrary in this Contract, the Contracting Officer may require that money be paid in advance to conduct the election and the runoff election from the Party, which must be paid into a separate county fund in accordance with Section 31.100(a), Texas Election Code, from which the Contracting Officer may make expenditures for the election and runoff election.
- Notwithstanding anything to the contrary in this Contract, the Contracting Officer will receive direct payment of actual expenses incurred by the Contracting officer in connection with the election or runoff election and in accordance with this contract from the SOS in accordance with rules and procedures established by the SOS and Section 173.0832, Texas Election Code.
- A cost estimate for the services, equipment, and supplies provided by the Contracting Officer for the election and the runoff election is attached to and made a part of this Contract as Exhibit A. The cost estimate should express costs in the categories set forth in the Party's Primary Cost Estimate and the Party's Primary Runoff Cost Estimate. The Party and the Contracting Officer acknowledge that the cost of the election and the runoff election is paid for from the county primary fund described in Section 173.031, Texas Election Code, with the county paying for the cost of early voting in accordance with Section 173.003, Texas Election Code. The Contracting Officer and the Party also acknowledge their responsibility to comply with the administrative rules issued by the SOS relative to primary financing, 1 T.A.C. §§ 81.101-81.157
- As soon as reasonably possible after the election or the runoff election, the Contracting Officer will submit an itemized invoice to the Party (i) for the actual expenses incurred as described in Paragraph 3.1 above and (ii) for the Contracting Officer's fee as described in Paragraph 3.2 above. The invoice shall reflect any advance monies paid under Paragraph 3.3 and any direct payments made under Paragraph 3.4. The Contracting Officer will use his best efforts to submit the invoice within 30 days after the election or within 10 days after the runoff election.
- 4. Early Voting. In accordance with Section 83.002(2), Texas Election Code, the Contracting Officer is the

early voting clerk for the election and the runoff election, both with respect to early voting in person and voting by mail. The county shall not be entitled to reimbursement for the cost of early voting, except for the cost of the ballots and the ballot programming for use of the voting system, as set forth in the administrative rules promulgated by the SOS.

- 5. Voting System. The voting systems to be used in the election and runoff election are ES&S Poll Book, Express Vote, DS200, DS450, Election Ware PC, Hash PC.
- Acknowledgement of Shared Polling Places. The Party acknowledges that the Contracting Officer, in accordance with Section 31.092(e), Texas Election Code, may enter into a similar Primary Election Services Contract with any other political party in the same county that nominates its candidates for office by primary election. In such event, the Party agrees to share common polling places and equipment with the other political party provided the expenses of the common polling places and shared equipment are equally divided between the political parties and there are separate check-in/qualification tables for each Party to run its own separate Primary. The Party acknowledges that if there is not enough county-owned election equipment to satisfy the requests of both political parties, the County will allocate the equipment to the political parties requesting it, in accordance with Section 51.035, Texas Election Code.

#### 7. General Provisions.

- 7.1 Nothing contained in this Contract shall authorize or permit a change in the officer with whom or the place at which any document or record relating to the election or to the runoff election is to be filed, the place at which any function is to be carried out, the officers who conduct the official canvass of the election returns, the officer to serve as custodian of the voted ballots or other election records, or any other nontransferable functions specified by Section 31.096, Texas Election Code.
- 7.2 The Contracting Officer is the agent of the Party for purposes of contracting with third parties with respect to the election expenses within the scope of the Contracting Officer's duties, and the Contracting Officer is not liable for failure to pay a claim.
- 7.3 The Contracting Officer shall file copies of this Contract with the County Treasurer (County Judge if there is not a County Treasurer) and the County Auditor.
- 7.4 Only the actual expenses directly attributable to the Contract may be charged to the Party by the Contracting Officer, including administrative fees, Section 31.100, Texas Election Code.
- 7.5 The Party remains liable to pay the Contracting Officer for the actual expenses directly attributable to the Contract, except as provided in Paragraph 4 above, whether or not the Party receives funds from the SOS under Chapter 173, Texas Election Code. Both parties acknowledge that the Party should not request the Contracting Officer to incur expenses in connection with the election and runoff election that are not reimbursable with primary funds under the SOS administrative rules or Texas Statutes and that the Contracting Officer should not incur expenses in connection with the election and runoff election that are not reimbursable with primary funds under the SOS administrative rules or Texas Statutes.

[THE REMAINDER OF THIS PAGE IS LEFT INTENTIONALLY BLANK]

**ICONTRACT CONTINUES ON NEXT PAGE** 

7.6 For purposes of implementing this Contract, the Contracting Officer and the Party designate the following individuals, and whenever the Contract requires submission of information or notice to the Contracting Officer or the Party, submission or notice shall be made to these individuals:

#### For the Contracting Officer:

Name: Devante Coe

Mailing Address: 1403 Blackjack St., Suite A

Lockhart, TX 78644 Phone: (512) 668-4347 Fax: (512) 398-1821

Email: devante.coe@co.caldweli.tx.us

#### For the Party:

Alfredo Muñoz 1201 Plum Street Lockhart, TX 78644 Phone: (512) 461-1101

Fax: n/a

Email: alfredo.munoz52@yahoo.com

7.7 By their signatures below, the Contracting Officer and the Chair of the Party's County Executive Committee warrant and represent that they are authorized to enter into this Contract.

SIGNED AND EXECUTED by the parties as follows:

Date	
Attest:	
Teresa Rodriguez	—
Caldwell County Clerk	
· desta-act	
Date	
	Attest:

# ELECTION SERVICES CONTRACT BETWEEN CALDWELL COUNTY AND A LOCAL POLITICAL PARTY FOR PRIMARY ELECTION SERVICES

THIS CONTRACT is made and entered into by and between the Caldwell County REPUBLICAN Party, acting by and through the Chair of its County Executive Committee, hereinafter referred to as the "Party," and Caldwell County, by and through the County Election Administrator of Caldwell County, Texas, hereinafter referred to as the "Contracting Officer," under the authority of Section 31.092(b), Texas Election Code and relating to the conduct and supervision of the Party's Primary Election on MARCH 5, 2024 (hereinafter referred to as the "election" or "primary election"), and the Party's Runoff Primary Election, if necessary, on MAY 28, 2024, (hereinafter referred to as the "runoff election").

THIS CONTRACT is entered into for and in consideration of the mutual covenants and promises hereinafter set out, and for the purpose of ensuring that the Contracting Officer and the Party understand the tasks each is to perform in connection with the election and the runoff election:

- 1. Duties and Services of the Contracting Officer. The Contracting Officer shall be responsible for performing the following duties and furnishing the following services and in connection with the election and runoff election. Pursuant to Chapter 173 of the Texas Election Code, election services, equipment, and materials ordered from a Texas- certified voting system vendor shall be reported to the Office of the Secretary of State ("SOS") by the vendor and the SOS shall pay the vendor directly. Election services, equipment, and materials described in this contract provided by the contracting officer shall be reported to the SOS via the SOS-prescribed primary finance system by the contracting officer and the SOS shall pay the contracting officer directly. Any statutory duties required of the contracting officer shall be a cost borne by the county. Costs not payable with state appropriated primary funds, including candidate filing fees, shall be paid from non-state funded sources.
- Promptly after being advised by the Party of the designated polling places, contact the owners or custodians of the designated polling places and arrange for their use in the election and runoff elections. The Party agrees to the concurrent use of said polling places and central count station with any other political party contracting with the Contracting Officer for the primary election. The Party reserves the right to modify consolidated polling places for the runoff.
- 1.2 Conduct one or more election schools, and notify <u>all</u> election <u>workers</u> of the date(s), time(s), and place(s) of such schools. (This does not imply that election judges or clerks will be paid for attending such schools. See 1 T.A.C. §§ 81.120(a) & 81.121(c).
- Program, or arrange to have programmed, the ballot. The Contracting Officer agrees to make ballot proofs available to County Chair when received.
- Post on the county's internet website and arrange to have published the legal notice of the first test of the electronic tabulating equipment as proved in Section 127.096 Texas Election Code, and/or the legal notice of the logic and accuracy test of the direct recording electronic ("DRE") voting machines as provided in Section 129.023(b), Texas Election Code, as applicable, and conduct all required tests of the electronic tabulating equipment under Sections 127.096-127.098, Texas Election Code, the voting system that uses DRE voting machines under 129.021-129.023, Texas Election Code, or the voting system that used other electronic voting systems in accordance with advisories issued by the Texas Secretary of State (hereinafter referred to as "SOS"), respectively. As soon as reasonably available, the Contracting Officer shall notify the Party of the date, time, and location of the first test of the Electronic Tabulating equipment.
- In accordance with section 172.1112, Texas Election Code, post a notice of the election (and of any runoff election) and a notice of any consolidated precincts, if applicable, on the county's Internet website. If the party does not maintain a website, the notice must be posted on the bulletin board used for posting notices of meetings of commissioner's court. The notice must contain the information set forth in Section 4.004, Texas Election Code and be posted within the time frame set forth in Section 4.003(b), Texas election Code.

- 1.6 Procure and distribute all necessary election supplies, including without limitations, ballots, election kits, office supplies such as paperclips, pens, etc., ballot boxes, and voting booths. The contracting Officer shall include Notices of Party Conventions along with the election supplies.
- 1.7 Procure all necessary voting machines and equipment, prepare them for use at the early voting locations and at the election day polling places, and transport them (arrange to have them transported) to and from the early voting locations and at the election day polling places.
- 1.8 Arrange for the use of a central counting/central accumulation station and for the central counting station manager and tabulating personnel and equipment needed at the counting/accumulation station and assist in the preparation of programs and the test materials for the tabulation of ballots to be used with electronic voting equipment.
- 1.9 As requested by the Party, assist in the general overall supervision of the election and the runoff election and provide advisory services in connection with the decisions to be made and the actions to be taken by the officers of the Party who are responsible for holding the election and the runoff elections.
- 1.10 Prepare the unofficial tabulation of precinct results on election night in accordance with Section 172.113, Texas Election Code.
- Submit Election Night Returns ("ENR") electronically to the Texas Secretary of State (hereinafter to as "SOS") in the form requested by the SOS in accordance with Chapter 68, Texas Election Code.
- 1.12 Prepare and submit to the SOS an electronic report of the number of votes, including early voting votes, received in each county election precinct by each candidate for the offices of President and Vice-President of the United States (if applicable), statewide offices, the offices of U.S. Representative, state senator, or state representative, district offices, county or precinct offices in accordance with Sections 67.017 and 172.124, Texas Election Code.
- 1.13 Notify the election judges and clerks of the election and the runoff election in accordance with section 4.007, Texas Election Code.
- 1.14 No later than Friday following the Primary Election, the Contracting Officer shall provide the list, in Microsoft Excel format, of voters who voted in the Party's primary election.
- 2. Duties and Services of the Party. The Party shall be responsible for performing the following duties in connection with the election and the runoff election:
- In accordance with Sections 42.002(a)(3), 42.009 and 43.003, Texas Election Code, and in conjunction and agreement with any other party contracting with the Contracting Officer for the primary election, determine whether there will be a consolidation of county voting precincts for the election and the runoff election, designate the polling place for each voting precinct for the election and runoff election, and advise the Contracting Officer of any such consolidations and the names and addresses of the polling places and the contact persons for them. The Party agrees to submit to the Contracting Officer said mutual list of polling places for each voting precinct. The Party will draft the notice of election for the primary election and subsequent runoff election, if any.
- Appoint a presiding judge, alternate judge and clerks for each election day polling place, central counting station, early voting ballot board and promptly provide the names and contact information to the Contracting Officer. The Party also agrees to provide to the Contracting Officer a list of central counting station workers that has been consented to by any other political party contracting with the Contracting Officer for election services in the primary election.
- Appoint in accordance with Sections 127.002, 127.003, and 127.004, Texas Election Code, the counting station manager, tabulation supervisor, and assistants to the tabulation supervisor that usually perform these functions in the county for elections ordered by the governor, the county judge or commissioner's court.
- 2.4 As soon as possible after the final candidate filing deadline (or in the case of a runoff election, after the

canvass of the election) to allow sufficient time to prepare the ballot and to conduct any necessary logic and accuracy testing so that ballots going overseas may be mailed no later than 45 days before the election dates for the election and the runoff election, certify in writing to the Contracting Officer (i) the candidates' names (as they are to appear on the ballot) and offices, and (ii) any referenda under Section 172.087, Texas Election Code (in English, Spanish, and any other required languages) that are to appear on the ballot.

- Supervise the overall conduct of the election in the county, including the tabulation of results as set forth in Section 31.092(d), Texas Election Code.
- 2.6 As permitted by law, the Party Chair or the Party Chair's designee shall be allowed to observe all election activity within the Central Counting Station, Signature Verification Committee, Early Voting Ballot Board and the unofficial tabulation of precinct results on election night and any meetings held after election night a s required by Texas Election Code.

# 3. Compensation, Billing, and Payment.

- 3.1 For the performance of duties and services and the providing of equipment and supplies under Paragraph 1 above, the Party shall pay the Contracting Officer for the actual expenses he/she incurs in accordance with Section 31.100, Texas Election Code and the leasing fees allowed under Section 123.033 (e) and (f), Texas Election Code, including without limitation, the costs and expenses of election supplies; newspaper publication of the test notice only; use of voting machines and equipment; programming the ballot; logic and accuracy testing, and voting machines and equipment transportation. Provided, that nothing shall be construed as permitting the Contracting Officer to be paid for costs or expenses for which reimbursement is not allowed under section 31.100 or other sections of the Texas Election code or under the SOS administrative rules or advisories relating to primary funds.
- For the performance of duties and services and the providing of equipment and supplies under Paragraph 1 above, the Party shall pay the Contracting Officer a fee of 10% of the total amount of the Contract (but not less than \$75) in accordance with Section 31.100(d), Texas Election Code.
- Notwithstanding anything to the contrary in this Contract, the Contracting Officer will receive direct payment of actual expenses incurred by the Contracting officer in connection with the election or runoff election and in accordance with this contract from the SOS in accordance with rules and procedures established by the SOS and Section 173.0832, Texas Election Code.
- Party will pay directly to the election day precinct election and alternate judges and election clerks, members of the early voting ballot board, and the presiding and alternate judges, and clerks of the central counting station the wages and salaries earned by them in connection with the election and runoff election.
- 3.5 A cost estimate for the services, equipment, and supplies provided by the Contracting Officer for the election and the runoff election is attached to and made a part of this Contract as Exhibit A. cost estimate should express costs in the categories set forth in the Party's Primary Cost Estimate and the Party's Primary Runoff Cost Estimate. The Party and the Contracting Officer acknowledge that the cost of the election and the runoff election is paid for from the county primary fund described in Section 173.031, Texas Election Code, with the county paying for the cost of early voting in accordance with Section 173.003, Texas Election Code. The Contracting Officer and the Party also acknowledge their responsibility to comply with the administrative rules issued by the SOS relative to primary financing, 1 T.A.C. §§ 81.101-81.157
- As soon as reasonably possible after the election or the runoff election, the Contracting Officer will submit an itemized invoice to the Party (i) for the actual expenses incurred as described in Paragraph 3.1 above and (ii) for the Contracting Officer's fee as described in Paragraph 3.2 above. The invoice shall reflect any advance monies paid and any direct payments made under Paragraph 3.3. The Contracting Officer will use his best efforts to submit the invoice within 30 days after the election or within 10 days after the runoff election.
- 4. Early Voting. In accordance with Section 83.002(2), Texas Election Code, the Contracting Officer is the early voting clerk for the election and the runoff election, both with respect to early voting in person and voting by mail. The county shall not be entitled to reimbursement for the cost of early voting, except for the cost of the ballots and the ballot programming for use of the voting system, as set forth in the administrative

rules promulgated by the SOS.

- Voting System. The voting systems to be used in the election and runoff election are ES&S Poll Book, Express Vote, DS200, DS450, Election Ware PC, Hash PC.
- 6. Acknowledgement of Shared Polling Places. The Party acknowledges that the Contracting Officer, in accordance with Section 31.092(e), Texas Election Code, may enter into a similar Primary Election Services Contract with any other political party in the same county that nominates its candidates for office by primary election. In such event, the Party agrees to share common polling places and equipment with the other political party provided the expenses of the common polling places and shared equipment are equally divided between the political parties and there are separate check-in/qualification tables for each Party to run its own separate Primary. The Party acknowledges that if there is not enough county-owned election equipment to satisfy the requests of both political parties, the County will allocate the equipment to the political parties requesting it, in accordance with Section 51.035, Texas Election Code.

## 7. General Provisions.

- Nothing contained in this Contract shall authorize or permit a change in the officer with whom or the place at which any document or record relating to the election or to the runoff election is to be filed, the place at which any function is to be carried out, the officers who conduct the official canvass of the election returns, the officer to serve as custodian of the voted ballots or other election records, or any other nontransferable functions specified by Section 31.096, Texas Election Code.
- 7.2 The Contracting Officer is the agent of the Party for purposes of contracting with third parties with respect to the election expenses within the scope of the Contracting Officer's duties, and the Contracting Officer is not liable for failure to pay a claim.
- 7.3 The Contracting Officer shall file copies of this Contract with the County Treasurer (County Judge if there is not a County Treasurer) and the County Auditor.
- Only the actual expenses directly attributable to the Contract may be charged to the Party by the Contracting Officer, including administrative fees, Section 31.100, Texas Election Code.
- The Party remains liable to pay the Contracting Officer for the actual expenses directly attributable to the Contract, except as provided in Paragraph 4 above, whether or not the Party receives funds from the SOS under Chapter 173, Texas Election Code. Both parties acknowledge that the Party should not request the Contracting Officer to incur expenses in connection with the election and runoff election that are not reimbursable with primary funds under the SOS administrative rules or Texas Statutes and that the Contracting Officer should not incur expenses in connection with the election and runoff election that are not reimbursable with primary funds under the SOS administrative rules or Texas Statutes.

# [THE REMAINDER OF THIS PAGE IS LEFT INTENTIONALLY BLANK]

# [CONTRACT CONTINUES ON NEXT PAGE]

7.6 For purposes of implementing this Contract, the Contracting Officer and the Party designate the following individuals, and whenever the Contract requires submission of information or notice to the Contracting Officer or the Party, submission or notice shall be made to these individuals:

# For the Contracting Officer:

Devante Coe 1403 Blackjack St., Suite A Lockhart, TX 78644 Phone: (512) 668-4347

Fax: (512) 398-1821

Email: devante.coe@co.caldwell.tx.us

For the Party:

Luz Riley P.O. Box 7

Lockhart, TX 78644 Phone: (512) 922-6508

Fax: n/a

Email: gop.luzriley@gmail.com

7.7 By their signatures below, the Contracting Officer and the Chair of the Party's County Executive Committee warrant and represent that they are authorized to enter into this Contract.

SIGNED AND EXECUTED by the parties as follows:

Caldwell County Republican Party Chair

Title:

CALDWELL COUNTY, TEXAS:		
Devante Coe Caldwell County Elections Administrator	Date	
APPROVED:	Attest:	
Hoppy Haden Caldwell County Judge	Teresa Rodriguez Caldwell County Clerk	
CALDWELL COUNTY REPUBLICAN PARTY:	1/16/24	
Name: Luz Riley	Date	

For purposes of implementing this Contract, the Contracting Officer and the Party designate the following 7.6 individuals, and whenever the Contract requires submission of information or notice to the Contracting Officer or the Party, submission or notice shall be made to these individuals:

For the Contracting Officer:

Name: Devante Coe

Mailing Address: 1403 Blackjack St., Suite A

Lockhart, TX 78644 Phone: (512) 668-4347 Fax: (512) 398-1821

Email: devante.coe@co.caldwell.tx.us

For the Party:

Alfredo Muñoz 1201 Plum Street Lockhart, TX 78644 Phone: (512) 461-1101

Fax: n/a

Email: alfredo.munoz52@yahoo.com

By their signatures below, the Contracting Officer and the Chair of the Party's County Executive 7,7 Committee warrant and represent that they are authorized to enter into this Contract.

SIGNED AND EXECUTED by the parties as folk	SWC:
CALDWELL COUNTY, TEXAS:	1/17/2024
Devante Coe Caldwell County Elections Administrator	Date
APPROVED:	Attest:
Hoppy Haden Caldwell County Judge	Teresa Rodriguez Caldwell County Clerk
CALDWELL COUNTY DEMOCRATIC PARTY:  Name: Alfredo Muñoz  Title: Caldwell County Democratic Party Chair	1/10/2024 Date

Luz Riley P.O. Box 7

Lockhart, TX 78644 Phone: (512) 922-6508

Fax: n/a

Title: Caldwell County Republican Party Chair

Email: gop.luzriley@gmail.com

7.7 By their signatures below, the Contracting Officer and the Chair of the Party's County Executive Committee warrant and represent that they are authorized to enter into this Contract.

SIGNED AND EXECUTED by the parties as fol	llows:
CALDWELL COUNTY TEXAS:	1/17/7024
Devante Coe	Date
Caldwell County Elections Administrator	
APPROVED:	Attest:
Hoppy Haden	Teresa Rodriguez
Caldwell County Judge	Caldwell County Clerk
CALDWELL COUNTY REPUBLICAN PARTY:	
Ay Ril	1/16/24 Date

ţ

**AGENDA DATE:** January 23, 2024

**Type of Agenda Item:** 381 Agreement

**Subject:** Pursuant to Texas Government Code Section 551.87:

Deliberation regarding economic development negotiations associated with Project Snow. Possible action may follow in

open court.

**Costs:** \$0.00

**Agenda Speakers:** Judge Haden/Chase Goetz

**Backup Materials:** None

**AGENDA DATE:** January 23, 2024

**Type of Agenda Item:** 381 Agreement

**Subject:** Pursuant to Texas Government Code Section 551.87:

Deliberation regarding economic development negotiations associated with Project Celebration. Possible action may

follow in open court.

**Costs:** \$0.00

**Agenda Speakers:** Judge Haden/Chase Goetz

**Backup Materials:** None

**AGENDA DATE:** January 23, 2024

**Type of Agenda Item:** Order

**Subject:** Regarding the burn ban.

**Costs:** \$0.00

**Agenda Speakers:** Judge Haden/Hector Rangel

Backup Materials: Attached



# CALDWELL COUNTY, TEXAS DECLARATION OF LOCAL DISASTER PROHIBITION OF OUTDOOR BURNING

WHEREAS, Section §418.108 of the Local Government Code provides that the County Judge can declare a slate of Local Disaster within the county) and order, may prohibit outdoor burning in the unincorporated area of the county when he finds that circumstances present in all or part of the unincorporated area of the county create a public safety hazard that would be exacerbated by outdoor burning and,

**WHEREAS**, the County Judge does find that circumstances present in all of the unincorporated area of the county create a public safety hazard that could be exacerbated by outdoor burning;

**BE IT THEREFORE ORDERED,** that the following emergency regulations are hereby established for all unincorporated areas of Caldwell County, Texas that are not subject to public ownership or stewardship for the duration of the above mentioned declaration:

#### I. Action Prohibited:

- (a) A person violates this order if he/she burns a combustible material outside of an enclosure, which serves to contain all flame and/or sparks, or orders such burning by others.
- (b) A person violates this order if he /she engages in any activity outdoors which could allow flames or sparks that could result in a fire, unless done in an enclosure designed to protect the spread of fire, or orders such activities by others.

#### 2. Enforcement:

- (a) Upon notification of suspected outdoor burning the tire department assigned shall respond to the scene and take immediate measures to contain or extinguish the fire.
- (b) If requested by a fire official, a duly commissioned peace officer, when available, shall be notified and sent to the scene to investigate the nature of the fire
- (c) If, in the opinion of the officer investigating and the fire official, the goal of this order can be obtained by informing the responsible party about the prohibitions established by this order the officer may at his discretion notify the party about the provisions of this order and request compliance with it, or issue a citation for: **Violation of Burn Ban Order.** 
  - **Therefore it** is in accordance with Local Government Code 352.08 I, a violation of this order is a class C Misdemeanor, punishable by a fine not to exceed \$500.00.
- 3. This Order does not prohibit prescribed fire(s) conducted in compliance with guidelines set forth by federal or state natural resource agencies and conducted by a prescribed burn manager certified under Section 153.048 Natural Resources Code, and meets the standards of Section 153.047, Natural Resources Code, burned under a burn plan approved by such agencies, or outdoor burning activities related to public health and

safety that arc authorized by the Texas Commission on Environmental Quality for:

- (a) Firefighter training
- (b) Public utility, natural gas pipeline or mining operations
- (c) Planting or harvesting of agricultural crops

**IT IS FURTHER ORDERED** that an exemption be hereby granted for a bona fide commercial land clearing business, allowing said business to burn as long as all other provisions of the Order and applicable laws and ordinances are adhered to as set forth herein, and contact is made and the burning approved by the Caldwell County Emergency Management Coordinator at 1403 Blackjack St. Lockhart, TX at phone Number 512-398-1822, and receiving permission, prior to any outdoor burning.

IT IS FURTHER ORDERED that an exemption be hereby granted to those businesses where welding is an essential function of the business, allowing welding operations to proceed as long as the area of welding operations has been cleared of vegetation for a distance of no less than ten (10) feet in all directions, that there be a second capable person acting as a fire spotter with a sufficient water source available to extinguish fires which may be ignited from stray sparks, and only when all other provisions of the Order and applicable laws and ordinances are adhered to as set forth herein.

**BE IT ALSO ORDERED,** that the purpose of this order is the mitigation of the hazard posed by wildfire during the term of the dry, weather by curtailing outdoor burning; which purpose is to be taken into account in any enforcement action based upon this order.

This order will remain in effect for a period of 14 days, and shall expire at the end of said period.

IN WITNESS WHEREOF, I AFFIX MY SIGNATURE this, the 23rd of January 2024.

	Hoppy Haden, County Judge
ATTEST:	
Teresa Rodriguez County Clerk	

**AGENDA DATE:** January 23, 2024

**Type of Agenda Item:** Proclamation

**Subject:** To approve a Proclamation designating February 2024 as

Career and Technical Education Month.

**Costs:** \$0.00

Agenda Speakers: Judge Haden/Rachel Sotelo

Backup Materials: Attached



#### **PROCLAMATION**

### AUTHORIZING RECOGNITION OF FEBRUARY 2024 AS CAREER AND TECHNICAL EDUCATION MONTH®

WHEREAS: February 1-29, 2024, has been designated Career and Technical Education Month® by the Association for Career and Technical Education; and

WHEREAS: career and technical education offers students the opportunity to gain the academic, technical and employability skills necessary for true career readiness

WHEREAS: students in career and technical education programs participate in authentic, meaningful experiences that improve the quality of their education and increase their engagement and achievement; and

WHEREAS: career and technical education provides students with career exploration opportunities earlier in their educational experience, which enables them to make informed and beneficial decisions about their academic coursework and pursue established programs of study and career pathways; and

WHEREAS: leaders from business and industry nationwide report increasing challenges related to addressing the skills gap and connecting qualified professionals with available careers in critical and growing CTE-related fields, including healthcare, energy, advanced manufacturing, cybersecurity, and information technology; and

WHEREAS: career and technical education prepares students for these and other fulfilling careers by offering integrated programs of study that link secondary and postsecondary education and lead to the attainment of industry-recognized credentials; and

WHEREAS: career and technical education programs ensure that employers have access to a qualified and thriving workforce, ensuring America is a strong and competitive economy.

NOW THEREFORE Caldwell County does hereby proclaim February 1-29, 2024 as

"Career and Technical Education Month®"

in Caldwell County and urge all citizens to become familiar with the services and benefits offered by the career and technical education programs in this community and to support and participate in these programs to enhance their individual skills and productivity.

PROCLAIMED this the 23rd day of January, 2024.

	Hoppy Haden Caldwell County Judge	
B.J. Westmoreland Commissioner, Precinct 1		Rusty Horne Commissioner, Precinct 2
Ed Theriot Commissioner, Precinct 3		Dyral Thomas Commissioner, Precinct 4
ATTEST:		

**AGENDA DATE:** January 23, 2024

Type of Agenda Item: Appointment/Reappointment

**Subject:** To appoint Christine Ohlendorf to the Board of Caldwell

County Community Services Foundation.

**Costs:** \$0.00

Agenda Speakers: Judge Haden

**Backup Materials:** None

**AGENDA DATE:** January 23, 2024

**Type of Agenda Item:** Grant

**Subject:** To consider the approval of submitting a grant application for

the Rural Law Enforcement Grant Program established by Senate Bill (SB) 22 to provide financial assistance to the

Sheriff's Office.

**Costs:** \$0.00

**Agenda Speakers:** Judge Haden/Amber Quinley/Sheriff Lane

**Backup Materials:** Attached

#### **Sheriff's Office**

- \$ 66,763.38 Lt. Position \$ 17,728.07 Fringe Benefits
- \$ 78,000.00 Vehicle
- \$ 8,000.00 Radio (hand held & vehicle mounted)
- \$ 1,000.00 Vest
- \$ 6,000.00 Computer (work station & vehicle laptop)
- \$ 177,491.45 New Lt. Position Total
- \$ 8,000.00 Mobile Printers (vehicle printers for tickets, etc.)
- \$ 15,000.00 Less Lethal (4 units- 40 MM plus ammo)
- \$ 34,508.55 Bulletproof Vests (# of units TBD)
- \$ 18,000.00 Control Gloves (Restraint gloves for jail & patrol)
- \$ 12,000.00 Weapons (20 units- Glock 17 MOS)
- \$ 10,000.00 Flock Camera (LPR 2 units)
- \$ 50,000.00 Radios for Transport (5 units- car & handheld)
- \$ 25,000.00 Drone (Matrice M30 with all attachements & warranties)
- \$ 172,508.55 Equipment Total
- \$ 350,000.00 Grand Total for Sheriff's Office Request



Glenn Hegar Texas Comptroller of Public Accounts



**Economic Development** 

#### Rural Law Enforcement GrantsSenate Bill (SB) 22

Senate Bill (SB) 22 was passed in the Texas 88th Regular Legislative Session. SB 22 establishes a grant program that will provide financial assistance to sheriff's departments, constable's offices and district and county attorney's offices in eligible counties to ensure professional law enforcement and legal representation of the people's interests throughout the state.

The new law provides supplemental salaries for different positions in rural areas. Eligible counties can apply for grant funds beginning Jan. 1, 2024, regardless of a particular county's fiscal start-date. Eligible counties may apply electronically using the Comptroller office's website beginning Jan. 1, 2024. In future years, counties and prosecutor's offices will apply according to the start of their fiscal year.

▼ Rules and Statutes

#### Rules

- 34 TAC §16.300: Definitions
- 34 TAC §16.301: Applications
- 34 TAC §16.302: Review by Comptroller
- 34 TAC §16.303: Awards; Grant Agreement
- 34 TAC §16.304: Authorized uses of grant funds; Limitations
- 34 TAC §16.305: Reporting and compliance
- 34 TAC §16.306: Provisions Applicable to Fiscal Year 2024

#### **Statutes**

- Rural Sheriff's Office Salary Assistance Grant Program
- Rural Constable's Office Salary Assistance Grant Program
- Rural Prosecutor's Office Salary Assistance Grant Program

#### **Eligibility**

SB 22 provides financial assistance to rural sheriff's offices and constable's offices in counties with populations of 300,000 or less. It also provides grants to rural prosecutor's offices that serve a

jurisdiction with an overall population of 300,000 or less. A qualified county or prosecutor's office means the office meets these standards provided by the law.

For constable's offices, if the constable is already making above the minimum annual salary of \$45,000, the county is not eligible for grant funding to increase the salary.

If a county already pays the minimum salary levels for the sheriff, deputies and jailers, as detailed in Local Govt. Code Section 130.911 (e)(1), the county may still apply for the grant funds for the uses prescribed in Local Govt. Code Sections 130.911(e)(2)-(4).

The Comptroller's office will use the federal decennial census as the source for the population counts (2020 census data). This will be clearly defined in the proposed rules.

#### **Available Funds**

For sheriff's offices, a qualified county is eligible for the following grant amounts:

- \$250,000 if the county has a population of less than 10,000;
- \$350,000 if the county has a population of 10,000 or more and less than 50,000; or
- \$500,000 if the county has a population of 50,000 or more and 300,000 or less.

For constable's offices, a county with a population of 300,000 or less must provide an annual salary of \$45,000 to a qualified constable. The county must contribute at least 75 percent of the money required to meet the minimum annual salary. The other 25 percent will come from the grant money provided by SB 22.

For prosecutor's offices, the Comptroller's office will use the sum of the population in each county in the multi-county jurisdiction. A jurisdiction with a population of 300,000 or less is eligible for the following amounts for the prosecutor's office:

- \$100,000 if the jurisdiction has a population of less than 10,000;
- \$175,000 if the jurisdiction has a population of 10,000 or more and less than 50,000; or,
- \$275,000 if the jurisdiction has a population of 50,000 or more and 300,000 or less.

#### **Qualified Expenditures**

#### Sheriff's Office

Counties awarded money for sheriff's offices must use the grant funds to:

- provide a minimum annual salary of at least:
  - \$75,000 for a county sheriff;
  - \$45,000 for each deputy who makes motor vehicle stops in the routine performance of their duties;

- \$40,000 for each jailer whose duties include the safekeeping of prisoners and the security
   of a jail operated by the county;
- increase the salary of county sheriffs, deputies who make motor vehicle stops in the routine performance of their duties and jailers whose duties include the safekeeping of prisoners and the security of a jail operated by the county;
- · hire additional deputies or staff for the sheriff 's office; and,
- purchase vehicles, firearms and safety equipment for the sheriff's office.

Before it can authorize the use of the grant money for the other allowable expenses, the county must first use the grant money to meet the minimum annual salaries of the county sheriff, deputies who make motor vehicle stops in the routine performance of their duties and jailers whose duties include the safekeeping of prisoners and the security of a jail operated by the county. Counties may use grant funds to increase salaries for those listed in Local Govt. Code Section 130.911 130.911(e)(1) above the established minimum amounts stated.

If a sheriff holds dual offices in the county, the portion of the salary attributable to the sheriff's duties must be increased to meet the minimum salary required in Local Government Code Section 130.911(e)(1).

If a sheriff's office employs part-time employees or pays its employees hourly rather than salary wages, the office must pay an hourly wage that would be the equivalent of the minimum annual salary as per Section 130.911(e) of the Local Government Code.

Additionally, if a county uses grant funds to increase the salary of the county sheriff, deputy sheriff, jailer or any additional staff hired under Local Government Code Sections 130.911(e)(1), (2) or (3), grant funds may be spent for the associated benefits that are incremental to the increase in salary. Benefits that are not tied to the increase in salary, such as longevity pay, cannot be paid for with grant funding.

For the purposes of this section, the definition of jailer has the same meaning as "county jailer" under Texas Occupations Code, Section 1701.001(2).

#### Constable's Office

Counties awarded money for constable's offices may only use the grant funds to increase a constable's salary to a minimum annual salary of \$45,000.

If a county uses grant funds to increase the salary of a constable under Local Government Code Section 130.912(e), grant funds may be spent for the associated benefits that are incremental to the increase in salary. Benefits that are not tied to the increase in salary, such as longevity pay, cannot be paid for with grant funding.

#### **Prosecutor's Office**

A prosecutor's office that is awarded grant funds from SB 22 must use the grant money to:

- increase the salary of an assistant attorney, an investigator or a victim assistance coordinator employed at the office; or,
- hire additional staff for the office.

If a rural prosecutor's office uses grant funds to increase the salary of an assistant attorney, investigator, a victim assistance coordinator or any additional staff hired under Local Government Code Sections 130.913(e)(1) or (2), grant funds may be spent for the associated benefits that are incremental to the increase in salary. Benefits that are not tied to the increase in salary, such as longevity pay, cannot be paid for with grant funding.

#### **Application Deadlines**

According to SB 22, qualified counties and prosecutor's offices must apply not later than 30 days from the first day of their fiscal year. However, for only the first-year program implementation, all eligible counties will be eligible to apply for grant funds beginning Jan. 1, 2024, regardless of a particular county's fiscal start date. If a county has encumbered funds for fiscal 2024 salaries before the first application date of Jan. 1, 2024, the county will be able to backfill its budgeted funds over the months leading up to application using the grant funds. Therefore, it will be up to the county whether to adjust law enforcement salaries at the start of its fiscal year or to wait until grant funds are awarded to the county to adjust salaries. The fiscal 2024 deadline for all qualified counties and prosecutor's office, if their fiscal year starts before Jan. 1, 2024, is 30 days after the application is available on Jan. 1, 2024.

After the first year of the program, a qualified county or prosecutor's office must apply for the grant not more than 30 days after the first day of its fiscal year. If they fail to apply timely, by law the Comptroller's office cannot accept their application and the qualified county or prosecutor's office will have to wait until its next fiscal year to apply.

#### **Frequently Asked Questions**

▼ Some counties are concerned with the timing between the rules and their budget deadlines for fiscal 2024 and fear missing out on the grant because it will be too late to apply when they submit their budgets. What guidance is available for these counties?

The Comptroller's office is aware of these concerns and is committed to ensuring this program offers rural law enforcement and county governments the flexibility needed to take full advantage of these resources. Due to the timing of county fiscal year start dates, the Comptroller will allow all eligible entities to apply for grant funds beginning Jan. 1, 2024. For those entities with fiscal years beginning earlier than Jan. 1, 2024, they may either increase the salaries at the beginning of their fiscal year paid

out of their general funds and "backfill" later with grant funds or make the pay increases effective when the grant funds are delivered from the Comptroller.

▼ When must the grant funds be spent?

Any grant funds awarded must be spent within the fiscal year in which the funds were received. Any unspent funds or unauthorized use of funds must be returned to the Comptroller's office.

#### What is required to apply for the grant?

For grants to a qualified sheriff's office, the county must apply for the grant using the Comptroller's electronic form. Each county will provide:

- · name of the county;
- · contact information for the person filling out the form;
- · mailing address for the county office;
- · the county's Tax Identification Number (TIN); and,
- an electronic certification that the county will not reduce the amounts of funds provided to the sheriff's office because of the grant funds provided under Local Government Code Section 130.911.

For grants to a qualified constable's office, the county must apply for the grant using the Comptroller's electronic form. Each county will provide:

- name of the county;
- · contact information for the person filling out the form;
- mailing address for the county office;
- the county's Tax Identification Number (TIN);
- an electronic certification that the county will not reduce the amounts of funds provided to the constable's office because of the grant funds provided under Local Government Code Section 130.912; and,
- an electronic certification that the qualified constable primarily makes motor vehicle stops in the duties of their job.

For grants to a qualified prosecutor's office, the qualified prosecutor's office must apply for the grant using the Comptroller's electronic form. Each county will provide:

- name of the county;
- · contact information for the person filling out the form;
- mailing address for the prosecutor's office;
- the county's Tax Identification Number (TIN); and,
- an electronic certification that the county will not reduce the amounts of funds provided to the prosecutor's office because of the grant funds provided under Local Government Code Section 130.913.

Additional information may be required and will be clearly identified on the application. The Comptroller's office will provide technical support and guidance to potential grantees to aid in understanding the program rules and application process.

▼ How will the Comptroller's office ensure offices are complying with the law?

Each grantee will enter into an agreement with the Comptroller's office to receive its grant allocation. The Comptroller's office intends to make a sample grant agreement available for review after the program rules are adopted.

Annual compliance documentation must be submitted each year for review by the Comptroller's office. Upon determination that the funds were spent according to statute, the county or prosecutor's office will be eligible to apply for a grant for the next fiscal year. If any spent funds were not authorized by statute, the funds must be returned to the Comptroller's office within 30 days of receipt of notification from the Comptroller.

The Comptroller's office anticipates that it will require separate accounting of the grant funding to prevent comingling of grant funds and county funds.

▼ How will the funds be distributed?

The Comptroller's office will disburse funds to counties on a yearly basis, rather than monthly. The Comptroller's office will distribute the funds electronically to the county for each grant that was applied for and approved. The Comptroller's office intends to distribute grant funds for a multi-county jurisdiction to the county designated by the prosecutor's office in the grant application.

Contact us with questions about the SB22 program. [mailto:SB22.grants@cpa.texas.gov]

#### Need Help?

For additional information, contact the Data Analysis and Transparency Division [comptroller.texas.gov/economy/contact.php] via email [mailto:econ.dev@cpa.texas.gov] or at 844-519-5672.

(2) has determined that financial assistance from other sources, including this state and the federal government, is unavailable or inadequate.

Added by Acts 2009, 81st Leg., R.S., Ch. 784 (S.B. 1112), Sec. 1, eff. June 19, 2009.

Sec. 130.911. RURAL SHERIFF'S OFFICE SALARY ASSISTANCE GRANT PROGRAM.

(a) In this section:

- (1) "Grant" means a grant authorized to be awarded by the comptroller under the rural sheriff's office salary assistance grant program established by this section.
- (2) "Qualified county" means a county with a population of 300,000 or less.
- (b) The comptroller shall establish and administer the rural sheriff's office salary assistance grant program to support the state purpose of ensuring professional law enforcement throughout the state by providing financial assistance to sheriff's offices in qualified counties.
- (c) Not later than the 30th day after the first day of a qualified county's fiscal year, the county may submit an application for a grant to the comptroller. A county may submit only one application each fiscal year.
- (d) The comptroller shall award a grant to a qualified county that applies for the grant using money appropriated to the comptroller for that purpose. The grant must be in the following applicable amount:
  - (1) \$250,000 if the county has a population of less than 10,000;
- (2) \$350,000 if the county has a population of 10,000 or more and less than 50,000; or
- (3) \$500,000 if the county has a population of 50,000 or more and 300,000 or less.
- (e) A county that is awarded a grant shall use or authorize the use of the grant money only:
  - (1) to provide a minimum annual salary of at least:
    - (A) \$75,000 for the county sheriff;
- (B) \$45,000 for each deputy who makes motor vehicle stops in the routine performance of their duties; and
- (C) \$40,000 for each jailer whose duties include the safekeeping of prisoners and the security of a jail operated by the county;
- (2) to increase the salary of a person described by Subdivision(1);

- (3) to hire additional deputies or staff for the sheriff's office; or
- (4) to purchase vehicles, firearms, and safety equipment for the sheriff's office.
- (f) A county that is awarded a grant may not use or authorize the use of the grant money for a purpose other than to meet the minimum salary requirements prescribed by Subsection (e)(1) until those requirements are satisfied.
- (g) A county may not reduce the amount of funds provided to the sheriff's office because of grant funds provided under this section.
- (h) The comptroller shall adopt rules necessary to implement this section, including rules that establish:
- (1) a standardized application process, including the form to be used to apply for a grant and the manner of submitting the form;
  - (2) deadlines for:
    - (A) applying for the grant;
    - (B) disbursement of grant money; and
    - (C) spending grant money; and
  - (3) procedures for:
- (A) monitoring the disbursement of grant money to ensure compliance with this section; and
- (B) the return of grant money that was not used by a county for a purpose authorized by this section.

Added by Acts 2023, 88th Leg., R.S., Ch. 370 (S.B. 22), Sec. 1, eff. September 1, 2023.

- Sec. 130.912. RURAL CONSTABLE'S OFFICE SALARY ASSISTANCE GRANT PROGRAM. (a) In this section:
- (1) "Grant" means a grant authorized to be awarded by the comptroller under the rural constable's office salary assistance grant program established by this section.
- (2) "Qualified constable" means a constable elected to an office created on or before January 1, 2023, who primarily makes motor vehicle stops in the routine performance of the constable's duties.
- (3) "Qualified county" means a county with a population of 300,000 or less.
- (b) The comptroller shall establish and administer the rural constable's office salary assistance grant program to support the state purpose of ensuring professional law enforcement throughout the state by

12/20/23, 1:32 PM LOCAL GOVERNMENT CODE CHAPTER 130. MISCELLANEOUS FINANCIAL PROVISIONS AFFECTING COUNTIES providing financial assistance to constable's offices in qualified counties.

- (c) Not later than the 30th day after the first day of a qualified county's fiscal year, the county may submit an application for a grant to the comptroller. A county may submit only one application each fiscal year.
- (d) The comptroller shall award a grant to a qualified county that applies for the grant using money appropriated to the comptroller for that purpose. The comptroller may only award a grant to a county if the county agrees in writing to contribute at least 75 percent of the money required to meet the minimum annual salary requirement established under Subsection (e) for each qualified constable for which the county will also use grant money to provide that salary.
- (e) Subject to Subsection (d), a county that is awarded a grant shall use or authorize the use of the grant money only to provide a minimum annual salary of \$45,000 to a qualified constable.
- (f) A county may not reduce the amount of funds provided to the constable's office because of grant funds provided under this section.
- (g) The comptroller shall adopt rules necessary to implement this section, including rules that establish:
- (1) a standardized application process, including the form to be used to apply for a grant and the manner of submitting the form;
  - (2) deadlines for:
    - (A) applying for the grant;
    - (B) disbursement of grant money; and
    - (C) spending grant money;
  - (3) procedures for:
- (A) monitoring the disbursement of grant money to ensure compliance with this section; and
- (B) the return of grant money that was not used by a county for a purpose authorized by this section; and
- (4) standards to determine if a constable is a qualified constable.

Added by Acts 2023, 88th Leg., R.S., Ch. 370 (S.B. 22), Sec. 1, eff. September 1, 2023.

- Sec. 130.913. RURAL PROSECUTOR'S OFFICE SALARY ASSISTANCE GRANT PROGRAM. (a) In this section:
- (1) "Grant" means a grant authorized to be awarded by the comptroller under the rural prosecutor's office salary assistance grant

- (2) "Qualified prosecutor's office" means, in a jurisdiction with a population of 300,000 or less, the office of a district attorney, criminal district attorney, or county attorney with criminal prosecution duties.
- (b) The comptroller shall establish and administer the rural prosecutor's office salary assistance grant program to support the state purpose of ensuring professional legal representation of the people's interests throughout the state by providing financial assistance to qualified prosecutor's offices.
- (c) Not later than the 30th day after the first day of a qualified prosecutor's office's fiscal year, the prosecutor's office may submit an application for a grant to the comptroller. A prosecutor's office may submit only one application each fiscal year.
- (d) The comptroller shall award a grant to a qualified prosecutor's office that applies for the grant using money appropriated to the comptroller for that purpose. The grant must be in the following applicable amount:
- (1) \$100,000 if the prosecutor's office's jurisdiction has a population of less than 10,000;
- (2) \$175,000 if the prosecutor's office's jurisdiction has a population of 10,000 or more and less than 50,000; or
- (3) \$275,000 if the prosecutor's office's jurisdiction has a population of 50,000 or more and 300,000 or less.
- (e) A prosecutor's office that is awarded a grant shall use or authorize the use of the grant money only:
- (1) to increase the salary of an assistant attorney, an investigator, or a victim assistance coordinator employed at the office; or
  - (2) to hire additional staff for the office.
- (f) A county may not reduce the amount of funds provided to a prosecutor's office because of grant funds provided under this section.
- (g) The comptroller shall adopt rules necessary to implement this section, including rules that establish:
- (1) a standardized application process, including the form to be used to apply for a grant and the manner of submitting the form;
  - (2) deadlines for:
    - (A) applying for the grant;
    - (B) disbursement of grant money; and
    - (C) spending grant money; and
  - (3) procedures for:

- $$\left(A\right)$$  monitoring the disbursement of grant money to ensure compliance with this section; and
- (B) the return of grant money that was not used by a qualified prosecutor's office for a purpose authorized by this section.

Added by Acts 2023, 88th Leg., R.S., Ch. 370 (S.B. 22), Sec. 1, eff. September 1, 2023.

## **Caldwell County Agenda Item**

**AGENDA DATE:** January 23, 2024

**Type of Agenda Item:** Grant

**Subject:** To consider the approval of submitting a grant application for

the Rural Law Enforcement Grant Program established by Senate Bill (SB) 22 to provide financial assistance to the

District Attorney's Office.

**Costs:** \$0.00

**Agenda Speakers:** Judge Haden/Amber Quinley/Fred Weber

**Backup Materials:** Attached

**Total # of Pages:** 12

#### DA's Office

- \$ 105,000.00 Attorney Stipends (Subject to change)
- \$ 70,000.00 Fringe Benefit Costs (Subject to change)
- \$ 175,000.00 Stipend Total
- \$ 175,000.00 Grand Total for District Attorney's Office Request



Glenn Hegar Texas Comptroller of Public Accounts



**Economic Development** 

# Rural Law Enforcement GrantsSenate Bill (SB) 22

Senate Bill (SB) 22 was passed in the Texas 88th Regular Legislative Session. SB 22 establishes a grant program that will provide financial assistance to sheriff's departments, constable's offices and district and county attorney's offices in eligible counties to ensure professional law enforcement and legal representation of the people's interests throughout the state.

The new law provides supplemental salaries for different positions in rural areas. Eligible counties can apply for grant funds beginning Jan. 1, 2024, regardless of a particular county's fiscal start-date. Eligible counties may apply electronically using the Comptroller office's website beginning Jan. 1, 2024. In future years, counties and prosecutor's offices will apply according to the start of their fiscal year.

▼ Rules and Statutes

#### Rules

- 34 TAC §16.300: Definitions
- 34 TAC §16.301: Applications
- 34 TAC §16.302: Review by Comptroller
- 34 TAC §16.303: Awards; Grant Agreement
- 34 TAC §16.304: Authorized uses of grant funds; Limitations
- 34 TAC §16.305: Reporting and compliance
- 34 TAC §16.306: Provisions Applicable to Fiscal Year 2024

#### **Statutes**

- Rural Sheriff's Office Salary Assistance Grant Program
- Rural Constable's Office Salary Assistance Grant Program
- Rural Prosecutor's Office Salary Assistance Grant Program

#### **Eligibility**

SB 22 provides financial assistance to rural sheriff's offices and constable's offices in counties with populations of 300,000 or less. It also provides grants to rural prosecutor's offices that serve a

jurisdiction with an overall population of 300,000 or less. A qualified county or prosecutor's office means the office meets these standards provided by the law.

For constable's offices, if the constable is already making above the minimum annual salary of \$45,000, the county is not eligible for grant funding to increase the salary.

If a county already pays the minimum salary levels for the sheriff, deputies and jailers, as detailed in Local Govt. Code Section 130.911 (e)(1), the county may still apply for the grant funds for the uses prescribed in Local Govt. Code Sections 130.911(e)(2)-(4).

The Comptroller's office will use the federal decennial census as the source for the population counts (2020 census data). This will be clearly defined in the proposed rules.

#### **Available Funds**

For sheriff's offices, a qualified county is eligible for the following grant amounts:

- \$250,000 if the county has a population of less than 10,000;
- \$350,000 if the county has a population of 10,000 or more and less than 50,000; or
- \$500,000 if the county has a population of 50,000 or more and 300,000 or less.

For constable's offices, a county with a population of 300,000 or less must provide an annual salary of \$45,000 to a qualified constable. The county must contribute at least 75 percent of the money required to meet the minimum annual salary. The other 25 percent will come from the grant money provided by SB 22.

For prosecutor's offices, the Comptroller's office will use the sum of the population in each county in the multi-county jurisdiction. A jurisdiction with a population of 300,000 or less is eligible for the following amounts for the prosecutor's office:

- \$100,000 if the jurisdiction has a population of less than 10,000;
- \$175,000 if the jurisdiction has a population of 10,000 or more and less than 50,000; or,
- \$275,000 if the jurisdiction has a population of 50,000 or more and 300,000 or less.

#### **Qualified Expenditures**

#### Sheriff's Office

Counties awarded money for sheriff's offices must use the grant funds to:

- provide a minimum annual salary of at least:
  - \$75,000 for a county sheriff;
  - \$45,000 for each deputy who makes motor vehicle stops in the routine performance of their duties;

- \$40,000 for each jailer whose duties include the safekeeping of prisoners and the security of a jail operated by the county;
- increase the salary of county sheriffs, deputies who make motor vehicle stops in the routine
  performance of their duties and jailers whose duties include the safekeeping of prisoners and the
  security of a jail operated by the county;
- · hire additional deputies or staff for the sheriff 's office; and,
- purchase vehicles, firearms and safety equipment for the sheriff's office.

Before it can authorize the use of the grant money for the other allowable expenses, the county must first use the grant money to meet the minimum annual salaries of the county sheriff, deputies who make motor vehicle stops in the routine performance of their duties and jailers whose duties include the safekeeping of prisoners and the security of a jail operated by the county. Counties may use grant funds to increase salaries for those listed in Local Govt. Code Section 130.911 130.911(e)(1) above the established minimum amounts stated.

If a sheriff holds dual offices in the county, the portion of the salary attributable to the sheriff's duties must be increased to meet the minimum salary required in Local Government Code Section 130.911(e)(1).

If a sheriff's office employs part-time employees or pays its employees hourly rather than salary wages, the office must pay an hourly wage that would be the equivalent of the minimum annual salary as per Section 130.911(e) of the Local Government Code.

Additionally, if a county uses grant funds to increase the salary of the county sheriff, deputy sheriff, jailer or any additional staff hired under Local Government Code Sections 130.911(e)(1), (2) or (3), grant funds may be spent for the associated benefits that are incremental to the increase in salary. Benefits that are not tied to the increase in salary, such as longevity pay, cannot be paid for with grant funding.

For the purposes of this section, the definition of jailer has the same meaning as "county jailer" under Texas Occupations Code, Section 1701.001(2).

#### Constable's Office

Counties awarded money for constable's offices may only use the grant funds to increase a constable's salary to a minimum annual salary of \$45,000.

If a county uses grant funds to increase the salary of a constable under Local Government Code Section 130.912(e), grant funds may be spent for the associated benefits that are incremental to the increase in salary. Benefits that are not tied to the increase in salary, such as longevity pay, cannot be paid for with grant funding.

#### **Prosecutor's Office**

A prosecutor's office that is awarded grant funds from SB 22 must use the grant money to:

- increase the salary of an assistant attorney, an investigator or a victim assistance coordinator employed at the office; or,
- hire additional staff for the office.

If a rural prosecutor's office uses grant funds to increase the salary of an assistant attorney, investigator, a victim assistance coordinator or any additional staff hired under Local Government Code Sections 130.913(e)(1) or (2), grant funds may be spent for the associated benefits that are incremental to the increase in salary. Benefits that are not tied to the increase in salary, such as longevity pay, cannot be paid for with grant funding.

#### **Application Deadlines**

According to SB 22, qualified counties and prosecutor's offices must apply not later than 30 days from the first day of their fiscal year. However, for only the first-year program implementation, all eligible counties will be eligible to apply for grant funds beginning Jan. 1, 2024, regardless of a particular county's fiscal start date. If a county has encumbered funds for fiscal 2024 salaries before the first application date of Jan. 1, 2024, the county will be able to backfill its budgeted funds over the months leading up to application using the grant funds. Therefore, it will be up to the county whether to adjust law enforcement salaries at the start of its fiscal year or to wait until grant funds are awarded to the county to adjust salaries. The fiscal 2024 deadline for all qualified counties and prosecutor's office, if their fiscal year starts before Jan. 1, 2024, is 30 days after the application is available on Jan. 1, 2024.

After the first year of the program, a qualified county or prosecutor's office must apply for the grant not more than 30 days after the first day of its fiscal year. If they fail to apply timely, by law the Comptroller's office cannot accept their application and the qualified county or prosecutor's office will have to wait until its next fiscal year to apply.

#### **Frequently Asked Questions**

▼ Some counties are concerned with the timing between the rules and their budget deadlines for fiscal 2024 and fear missing out on the grant because it will be too late to apply when they submit their budgets. What guidance is available for these counties?

The Comptroller's office is aware of these concerns and is committed to ensuring this program offers rural law enforcement and county governments the flexibility needed to take full advantage of these resources. Due to the timing of county fiscal year start dates, the Comptroller will allow all eligible entities to apply for grant funds beginning Jan. 1, 2024. For those entities with fiscal years beginning earlier than Jan. 1, 2024, they may either increase the salaries at the beginning of their fiscal year paid

out of their general funds and "backfill" later with grant funds or make the pay increases effective when the grant funds are delivered from the Comptroller.

▼ When must the grant funds be spent?

Any grant funds awarded must be spent within the fiscal year in which the funds were received. Any unspent funds or unauthorized use of funds must be returned to the Comptroller's office.

#### What is required to apply for the grant?

For grants to a qualified sheriff's office, the county must apply for the grant using the Comptroller's electronic form. Each county will provide:

- · name of the county;
- · contact information for the person filling out the form;
- · mailing address for the county office;
- the county's Tax Identification Number (TIN); and,
- an electronic certification that the county will not reduce the amounts of funds provided to the sheriff's office because of the grant funds provided under Local Government Code Section 130.911.

For grants to a qualified constable's office, the county must apply for the grant using the Comptroller's electronic form. Each county will provide:

- name of the county;
- · contact information for the person filling out the form;
- · mailing address for the county office;
- the county's Tax Identification Number (TIN);
- an electronic certification that the county will not reduce the amounts of funds provided to the constable's office because of the grant funds provided under Local Government Code Section 130.912; and,
- an electronic certification that the qualified constable primarily makes motor vehicle stops in the duties of their job.

For grants to a qualified prosecutor's office, the qualified prosecutor's office must apply for the grant using the Comptroller's electronic form. Each county will provide:

- · name of the county;
- · contact information for the person filling out the form;
- mailing address for the prosecutor's office;
- the county's Tax Identification Number (TIN); and,
- an electronic certification that the county will not reduce the amounts of funds provided to the prosecutor's office because of the grant funds provided under Local Government Code Section 130.913.

Additional information may be required and will be clearly identified on the application. The Comptroller's office will provide technical support and guidance to potential grantees to aid in understanding the program rules and application process.

▼ How will the Comptroller's office ensure offices are complying with the law?

Each grantee will enter into an agreement with the Comptroller's office to receive its grant allocation. The Comptroller's office intends to make a sample grant agreement available for review after the program rules are adopted.

Annual compliance documentation must be submitted each year for review by the Comptroller's office. Upon determination that the funds were spent according to statute, the county or prosecutor's office will be eligible to apply for a grant for the next fiscal year. If any spent funds were not authorized by statute, the funds must be returned to the Comptroller's office within 30 days of receipt of notification from the Comptroller.

The Comptroller's office anticipates that it will require separate accounting of the grant funding to prevent comingling of grant funds and county funds.

▼ How will the funds be distributed?

The Comptroller's office will disburse funds to counties on a yearly basis, rather than monthly. The Comptroller's office will distribute the funds electronically to the county for each grant that was applied for and approved. The Comptroller's office intends to distribute grant funds for a multi-county jurisdiction to the county designated by the prosecutor's office in the grant application.

Contact us with questions about the SB22 program. [mailto:SB22.grants@cpa.texas.gov]

#### Need Help?

For additional information, contact the Data Analysis and Transparency Division [comptroller.texas.gov/economy/contact.php] via email [mailto:econ.dev@cpa.texas.gov] or at 844-519-5672.

(2) has determined that financial assistance from other sources, including this state and the federal government, is unavailable or inadequate.

Added by Acts 2009, 81st Leg., R.S., Ch. 784 (S.B. 1112), Sec. 1, eff. June 19, 2009.

Sec. 130.911. RURAL SHERIFF'S OFFICE SALARY ASSISTANCE GRANT PROGRAM.

(a) In this section:

- (1) "Grant" means a grant authorized to be awarded by the comptroller under the rural sheriff's office salary assistance grant program established by this section.
- (2) "Qualified county" means a county with a population of 300,000 or less.
- (b) The comptroller shall establish and administer the rural sheriff's office salary assistance grant program to support the state purpose of ensuring professional law enforcement throughout the state by providing financial assistance to sheriff's offices in qualified counties.
- (c) Not later than the 30th day after the first day of a qualified county's fiscal year, the county may submit an application for a grant to the comptroller. A county may submit only one application each fiscal year.
- (d) The comptroller shall award a grant to a qualified county that applies for the grant using money appropriated to the comptroller for that purpose. The grant must be in the following applicable amount:
  - (1) \$250,000 if the county has a population of less than 10,000;
- (2) \$350,000 if the county has a population of 10,000 or more and less than 50,000; or
- (3) \$500,000 if the county has a population of 50,000 or more and 300,000 or less.
- (e) A county that is awarded a grant shall use or authorize the use of the grant money only:
  - (1) to provide a minimum annual salary of at least:
    - (A) \$75,000 for the county sheriff;
- (B) \$45,000 for each deputy who makes motor vehicle stops in the routine performance of their duties; and
- (C) \$40,000 for each jailer whose duties include the safekeeping of prisoners and the security of a jail operated by the county;
- (2) to increase the salary of a person described by Subdivision(1);

- (3) to hire additional deputies or staff for the sheriff's office; or
- (4) to purchase vehicles, firearms, and safety equipment for the sheriff's office.
- (f) A county that is awarded a grant may not use or authorize the use of the grant money for a purpose other than to meet the minimum salary requirements prescribed by Subsection (e)(1) until those requirements are satisfied.
- (g) A county may not reduce the amount of funds provided to the sheriff's office because of grant funds provided under this section.
- (h) The comptroller shall adopt rules necessary to implement this section, including rules that establish:
- (1) a standardized application process, including the form to be used to apply for a grant and the manner of submitting the form;
  - (2) deadlines for:
    - (A) applying for the grant;
    - (B) disbursement of grant money; and
    - (C) spending grant money; and
  - (3) procedures for:
- (A) monitoring the disbursement of grant money to ensure compliance with this section; and
- (B) the return of grant money that was not used by a county for a purpose authorized by this section.

Added by Acts 2023, 88th Leg., R.S., Ch. 370 (S.B. 22), Sec. 1, eff. September 1, 2023.

Sec. 130.912. RURAL CONSTABLE'S OFFICE SALARY ASSISTANCE GRANT PROGRAM. (a) In this section:

- (1) "Grant" means a grant authorized to be awarded by the comptroller under the rural constable's office salary assistance grant program established by this section.
- (2) "Qualified constable" means a constable elected to an office created on or before January 1, 2023, who primarily makes motor vehicle stops in the routine performance of the constable's duties.
- (3) "Qualified county" means a county with a population of 300,000 or less.
- (b) The comptroller shall establish and administer the rural constable's office salary assistance grant program to support the state purpose of ensuring professional law enforcement throughout the state by

12/20/23, 1:32 PM LOCAL GOVERNMENT CODE CHAPTER 130. MISCELLANEOUS FINANCIAL PROVISIONS AFFECTING COUNTIES providing financial assistance to constable's offices in qualified counties.

- (c) Not later than the 30th day after the first day of a qualified county's fiscal year, the county may submit an application for a grant to the comptroller. A county may submit only one application each fiscal year.
- (d) The comptroller shall award a grant to a qualified county that applies for the grant using money appropriated to the comptroller for that purpose. The comptroller may only award a grant to a county if the county agrees in writing to contribute at least 75 percent of the money required to meet the minimum annual salary requirement established under Subsection (e) for each qualified constable for which the county will also use grant money to provide that salary.
- (e) Subject to Subsection (d), a county that is awarded a grant shall use or authorize the use of the grant money only to provide a minimum annual salary of \$45,000 to a qualified constable.
- (f) A county may not reduce the amount of funds provided to the constable's office because of grant funds provided under this section.
- (g) The comptroller shall adopt rules necessary to implement this section, including rules that establish:
- (1) a standardized application process, including the form to be used to apply for a grant and the manner of submitting the form;
  - (2) deadlines for:
    - (A) applying for the grant;
    - (B) disbursement of grant money; and
    - (C) spending grant money;
  - (3) procedures for:
- (A) monitoring the disbursement of grant money to ensure compliance with this section; and
- (B) the return of grant money that was not used by a county for a purpose authorized by this section; and
- (4) standards to determine if a constable is a qualified constable.

Added by Acts 2023, 88th Leg., R.S., Ch. 370 (S.B. 22), Sec. 1, eff. September 1, 2023.

- Sec. 130.913. RURAL PROSECUTOR'S OFFICE SALARY ASSISTANCE GRANT PROGRAM. (a) In this section:
- (1) "Grant" means a grant authorized to be awarded by the comptroller under the rural prosecutor's office salary assistance grant

- (2) "Qualified prosecutor's office" means, in a jurisdiction with a population of 300,000 or less, the office of a district attorney, criminal district attorney, or county attorney with criminal prosecution duties.
- (b) The comptroller shall establish and administer the rural prosecutor's office salary assistance grant program to support the state purpose of ensuring professional legal representation of the people's interests throughout the state by providing financial assistance to qualified prosecutor's offices.
- (c) Not later than the 30th day after the first day of a qualified prosecutor's office's fiscal year, the prosecutor's office may submit an application for a grant to the comptroller. A prosecutor's office may submit only one application each fiscal year.
- (d) The comptroller shall award a grant to a qualified prosecutor's office that applies for the grant using money appropriated to the comptroller for that purpose. The grant must be in the following applicable amount:
- (1) \$100,000 if the prosecutor's office's jurisdiction has a population of less than 10,000;
- (2) \$175,000 if the prosecutor's office's jurisdiction has a population of 10,000 or more and less than 50,000; or
- (3) \$275,000 if the prosecutor's office's jurisdiction has a population of 50,000 or more and 300,000 or less.
- (e) A prosecutor's office that is awarded a grant shall use or authorize the use of the grant money only:
- (1) to increase the salary of an assistant attorney, an investigator, or a victim assistance coordinator employed at the office; or
  - (2) to hire additional staff for the office.
- (f) A county may not reduce the amount of funds provided to a prosecutor's office because of grant funds provided under this section.
- (g) The comptroller shall adopt rules necessary to implement this section, including rules that establish:
- (1) a standardized application process, including the form to be used to apply for a grant and the manner of submitting the form;
  - (2) deadlines for:
    - (A) applying for the grant;
    - (B) disbursement of grant money; and
    - (C) spending grant money; and
  - (3) procedures for:

- $$\left(A\right)$$  monitoring the disbursement of grant money to ensure compliance with this section; and
- (B) the return of grant money that was not used by a qualified prosecutor's office for a purpose authorized by this section.

Added by Acts 2023, 88th Leg., R.S., Ch. 370 (S.B. 22), Sec. 1, eff. September 1, 2023.

#### **Caldwell County Agenda Item**

**AGENDA DATE:** January 23, 2024

**Type of Agenda Item:** Budget Amendment

**Subject:** To approve budget amendment #07 transferring \$3,100 from

Repairs and Maintenance to Sheriff's Office Dues and

Subscriptions.

Costs: \$0

**Agenda Speakers:** Judge Haden/Danie Teltow

Backup Materials: Attached

**Total # of Pages:** 1

#### CALDWELL COUNTY BUDGET TRANSFER REQUEST FY 2023 -2024

DATE:	January 9, 2024		BA #07		
DEPARTMENT:	Sheriff Of	ffice	•		
A	В	C		D	E
FUND/DEPARTMENT/LINE (EX.001-xxxx-xxxx)	Account Description	ORIGINAL BUDGET AMOUNT	CURRENT BUDGET AMOUNT (Total budgeted amount)	REQUESTED CHANGE (add/subtract)	REVISED BUDGET AMOUNT (NEW budgeted amount)
001-4300-4510	Repairs and Maintenance	\$ 35,000.00	\$ 27,306.76		24,206.76
001-4300-3050	Dues and Subscriptions	200.00	200.00	3,100.00	3,300.00
TOTALS					
	WHY MONIES ARE BEING ed for new subscription	of aye an		S	
Recorded By				Attested By	

Caldwell County Judge

Caldwell County Clerk

#### **Caldwell County Agenda Item**

**AGENDA DATE:** January 23, 2024

**Type of Agenda Item:** Bond

**Subject:** To approve fiscal security for construction of Cool Water

Acres with a subdivision bond in the amount of \$2,299,477.33.

**Costs:** \$0.00

**Agenda Speakers:** Judge Haden/Commissioner Horne/Donald Leclerc

Backup Materials: Attached

Total # of Pages: 2

#### **SUBDIVISION BOND**

Bond No. S7A2SU0003050

KNOW ALL MEN BY THESE PRESENTS th	at Cool Water Acres, LLC
as Principal, and American Alternative Insurance Corporation a Dound unto Caldwell County as Ob.	corporation, as Surety, are held and firmly Two Million Two Hundred Ninety-Nine Thousand ligee, in the sum of Four Hundred Seventy-Seven and 33/100
	h sum, well and truly be made, the Principal and Surety bind
presents.	ccessors, and assigns, jointly and severally, firmly by these
WHEREAS, the Principal and Obligee have enteroinstallation of improvements and other conditions as in	
Cool Water Acres in Caldwell County	and which agreement is hereby made a part hereof.
agreement on its part to be performed, then this obligation and effect.	uly perform all of the terms, covenants and conditions of said ation shall be null and void; otherwise to remain in full force crue to anyone other than the named Obligee. The aggregate he Bond for any cause of reason whatsoever.
<del>-</del>	ool Water Acres, LLC rincipal y: Scott Senteney, Manager
	By:  Eric Schmalz, Attorney In 54ct

#### CERTIFIED COPY

#### **POWER OF ATTORNEY**

KNOW ALL MEN BY THESE PRESENTS. That the AMERICAN ALTERNATIVE INSURANCE CORPORATION, a corporation organized and existing by virtue of the laws of the State of Delaware ("Corporation") with offices at \$55 College Road East, Princeton, N.J. 08543, has made constituted and appointed and by these presents does make constitute and appoint

#### Nicole E. Schmalz and Eric Schmalz

its true and lawful Attorneys-in-Fact, at Princeton, in the State of New Jersey, each of them alone to have full power to act without the other or others, to make, execute and deliver on its behalf, as Surety or Co-surety, bonds and undertakings given for any and all purposes, also to execute and deliver on its behalf as aforesaid renewals, extensions agreements, waivers, consents or stipulations relating to such bonds or undertakings provided, however, that no single bond or undertaking so made, executed and delivered shall obligate said Company for any portion of the penal sum thereof in excess of the sum of <u>One Hundred Millition Pollars (\$100,000,000)</u>
Such bonds and undertakings for said purposes, when duly executed by said Attorney(s)-in-Fact, shall be binding upon said Company as fully and to thesame extent as if signed

by the President of said Company under its corporate seal attested by its Secretary

This appointment is made under and by authority of a certain Resolution adopted at a meeting of the Board of Directors of said Company duly held on the 27th day of August, 1975, a copy of which appears below

IN WITNESS WHEREOF, the AMERICAN ALTERNATIVE INSURANCE CORPORATION has caused its corporate seal to be hereunto affixed, and these presents to be signed by its duly authorized officers this 24th day of September, 2021



By.

Michael G. Kerner
President

Attest:

Ignacio Rivera
Deputy General Counsel & Secretary

#### STATE OF NEW JERSEY, COUNTY OF SOMERSET

The foregoing instrument was acknowledged before me by means of online notanization this 24th day of September, 2021, by Michael G. Kerner and Ignacio Rivera, who are personally known to me



Julian Sanflippo Notary Public
State of New Jensey
My Commission Expires February 8, 2026

#### SECRETARY'S CERTIFICATE

The undersigned, Ignacio Rivera, hereby certifies

- 1. That the undersigned is Secretary of American Alternative Insurance Corporation, a corporation of the State of Delaware,
- 2 That the original power of attorney of which the foregoing is a copy was duly executed on behalf of said Corporation on the day of its date, and has not since been revoked, amended or modified, that the undersigned has compared the foregoing copy thereof with said original power of attorney, and that the same is a true and correct copy of said original power of attorney and of the whole thereof,
- 3 That the original resolution of which the following is a copy was duly adopted at, and recorded in the minutes of, a regular meeting of the Board of Directors of said Corporation duly held on August 4, 1998, and has not since been revoked, amended or modified
  - RESOLVED, that each of the following officers of this Corporation, namely, the President, the Executive Vice President, the Senior Vice Presidents and the Vice Presidents, be, and they hereby are, authorized, from time to time in their discretion, to appoint such agent or agents or attorney or attorneys-in-fact as deemed by them necessary or desirable for the purpose of carrying on this Corporation's business, and to empower such agent or agents or attorney or attorneys-in-fact to execute and deliver, in this Corporation's name and on its behalf, and under its seal or otherwise, surety bonds, surety undertakings or surety contracts made by this Corporation as surety thereon
  - RESOLVED, that the signature of any authorized officer of the Corporation and the Corporation's seal may be affixed by facsimile to any power of attorney and revocation of any power of attorney or certificate of either given for the execution of any surety bond, surety undertaking, or surety contract, such signature and seal, when so used being hereby adopted by the Corporation as the original signature of such officer and the original seal of the Corporation, to be valid and binding upon the Corporation with the same force and effect as though manually affixed
  - FURTHER RESOLVED, that any prior appointments by the Corporation of MGAs are, in all respects, hereby ratified, confirmed and approved
  - FURTHER RESOLVED, that the Secretary or any Assistant Secretary of this Corporation is hereby authorized to certify and deliver to any person to whom such certification and delivery may be deemed necessary and desirable in the opinion of such Secretary or Assistant Secretary, a true copy of the foregoing resolution
- 4 The undersigned has compared the foregoing copies of said original resolutions as so recorded, and they are the same true and correct copies of said original resolutions as so recorded and of the whole thereof

Witness the hand of the undersigned and the soal of said Corporation this 3rd day of January 20 24

SEAL S

AMERICAN ALTERNATIVE INSURANCE CORPORATION

Ignacio Rivera

Deputy General Counsel & Secretary

TRS-1001-1

## **Caldwell County Agenda Item**

**AGENDA DATE:** January 23, 2024

**Type of Agenda Item:** Subdivision

**Subject:** To approve the Preliminary Plat of CH Callihan consisting of

seven residential lots on approximately 13.177 acres located on


Callihan Road and Bugtussle Lane.

**Costs:** \$0.00

**Agenda Speakers:** Commissioner Horne/Kasi Miles

Backup Materials: Attached

**Total # of Pages:** 27





7401B Highway 71 West, Suite 160 Austin, TX 78735

Office: 512.583.2600 Fax: 800.587.2817

Doucetengineers.com

January 2, 2024

Kasi Miles Caldwell County 1700 FM 2720 Lockhart, Texas 78644

Re: CH- Callihan Subdivision Preliminary Plat

Project No. 1911-321-01

Dear Ms. Miles,

Doucet has completed our review of the preliminary plat application for CH-Callihan, a 7-lot subdivision of +/-13.177 acres located at Callihan Road and Bugtussle Lane. The subdivision will be served by OSSF and water provided by Maxwell Water Corporation.

The preliminary plat appears to be in general conformance with the rules and regulations of Caldwell County. Therefore, we recommend placing the plat on the Commissioners Court agenda for consideration.

It is our pleasure to be of assistance to the County on this project.

#### Kimberly Johnson-Hopkins

Kimberly Johnson-Hopkins Planner, Land Development

TBPE Firm # 3937
State of Texas Surveying Firm Certification # 10105800

# Caldwell County Development Application



Date Submitted				
Type of Application				
Preliminary Plat				
Final Plat (New)				
Short Form Final Plat				
Replat				
Subdivision Construction Plans				
Floodplain				
Commercial Development				
Application	on Contacts			
1. Owner Information (i.e. Land owner name, address, contact name, phone, email)				
Robert Plant 1115 Callihan Rd Luling, TX 78648				
texastwister6668@yahoo.com				
2. Applicant Information (i.e. Developer name, address	ss, contact name, phone, email)			
Dodson Civil Group Andrew Dodson, PE				
361 Middle Creek				
Buda, TX 78610				
512-748-3253				
dodsoncivil@gmail.com				

3. Designated Contact (i.e. Person County will coordinctude name, address, contact name, phone, email)	nate with in regards to comments/approvals.
Dodson Civil Group Andrew Dodson, PE 361 Middle Creek Buda, TX 78610 512-748-3253 dodsoncivil@gmail.com	
4. Consultants (*If applicable)	
Dodson Civil, Ash & Associates	
Licensed Professional Engineer*:	
Andrew Dodson, PE Dodson Civil Group	
Registered Professional Land Surveyor*:	
Ash & Associates 142 Jackson Lane San Marcos, TX 78666 512-392-1719 justin@ashandassociates.net	
Registered Sanitarian*:	
Geoscientists*:	

# **Application Questionnaire**

Property Address (or approximate location)
1115 Callihan Rd, Luling, TX
Survey Information (Survey/Abstract, Acreage, Recorded Vol/Pg/Instrument):
13.7 acres Nancy Reaville Survey, Abstract 248 recorded in Vol 570 Pg 153
Parcel Tax ID Number
Caldwell County Precinct Number
Precinct 1
Precinct 2
Precinct 3
Precinct 4
Located in City ETJ:
Yes, City Name:
✓ No
Anticipated source of water in the development
Individual Wells
Rainwater Collection System(s)
From Groundwater
From Surface Water
Water Provider: Maxwell WSC
Anticipated wastewater system in the development
Standard/Conventional On-Site Sewage Facility
Advanced On-Site Sewage Facility
Sewer Provider:
Project Description
Proposed preliminary plat creating 7 lots

# **Subdivision Plat Application Questionnaire**

]
]
]
]
]
Certification
w applicant to submit this Application and to represent ndividual will be known as the "Applicant"
Phone Number:
Phone Number:

# **Subdivision Plat Application Questionnaire**

Proposed Name of Subdivision:	
CH Callahan	]
If application is for a replat (list reason(s) for the replat)	
Total Acreage of Subject Property	
13.177	]
Total Proposed Residential Lots	
8	]
Total Proposed Commercial Lots	
0	]
Type of Construction	
water services only	]
Has Appropriate Application Checklist been attached?	
▼ Yes	
□ No	
	0415141
Owner's	Certification
I hereby certify that I have given permission for the below me in all matters affecting said Application. The below in	The state of the s
	Phone Number: <u>5</u> 12-667-4453
<del>_</del>	Phone Number:
Owner Email: TEXASTWISTER6668@yahoo.com	<u> </u>
Owner Signature: ROBERT PLANT 04/28	//23

CHAD COTTON 7601 ALMOND CV PRIVATE AUSTIN, TX 78750-8160	32-61/1110 10 DATE 1/1/24
Eighteen hundred and 2/8	\$ 1800
Prelim, Entake # 1911-321-01 MEMO NM: CH Collilon Albertinkollin Re	

LOC	1700 FM 27 CKHART, TEXA (512) 398-10	S 78644		DATE	0977
RECEIVED FROM	Chai	1 Cotton	Vollage Vollage	\$ \$	1,800,
OR PIE	plat of	ees for (	illita	Ranch	KLARS Thank Yo
AMOUNT OF ACCOL	CONTRACTOR STATE OF THE PARTY O	CASH	THE RESIDENCE OF THE OWN PARTY OF THE STATE		



-Preliminary Plat

# CH Callihan OSSF FACILTY PLANNING REPORT

BALDWELLCOUNTY, TEXAS



5-25-23



#### **Wastewater Facility Report**

**Overview:** This report will cover site specific information to assist the owner/developer with onsite septic facility planning. It will look at soil conditions anticipated flows, and OSSF options for this specific site.

Site Vegetation: The site is currently mostly covered with open grassland and some small tree canopies.

**Site Soil Conditions:** The site is comprised of Crocket Sandy Loam and Crocket soils. The soils are consistent with the region. They fall into Hydrologic Soil Group D.

**Site Drainage:** The site drains from the southwest to the northeast along the rear property line and flows through an existing stock tank. There is a very small area of flood plain on the rear of the property, it does not affect any building areas.

**Wastewater Flows:** Anticipated flows will be typical residential volumes. For a standard 3-bedroom home, 225 gallons per day should be used in sizing the system. Due to the soil constraints, spray systems are recommended for this development.

**System Types & Location:** Standard required setbacks should be followed when designing and laying out the system. The tank portion will need to be downstream of the building areas. The disposal systems cannot be traditional ET systems, but advanced spray systems can be placed anywhere onsite that meet setback requirements. The use of low-pressure spray systems is recommended over LPD, due to natural soil conditions. Utilizing a LPD system would require better soils to be brought in to construct the disposal beds and spray systems would be limited to residential developments only.



#### Attachments:

- 1. Proposed subdivision
- 2. Typical OSSF site plan
- 3. NRCS Soil Map
- 4. NRCS Soil Rating
- 5. Onsite drainage/topographic map
- 6. FEMA FIRM Panel

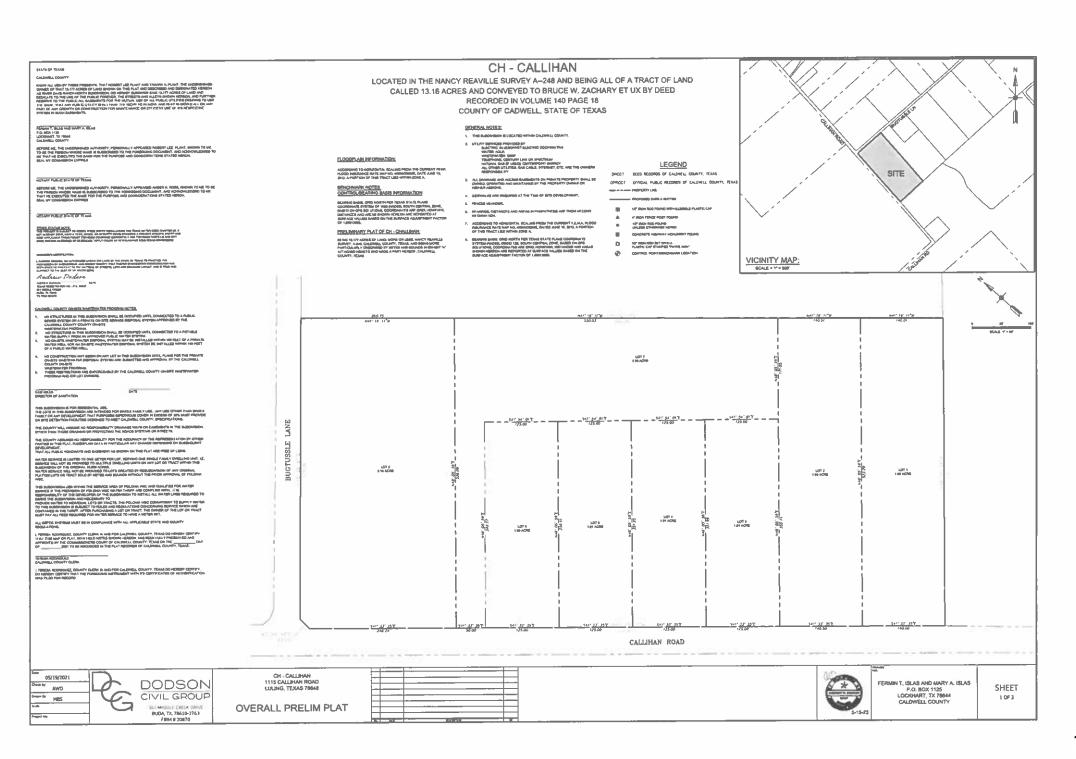
Thank you for your review of this report. Should you have further questions, please feel free to contact me directly at 512-748-3253 or via email <a href="mailto:dosoncivil@gmail.com">dosoncivil@gmail.com</a>

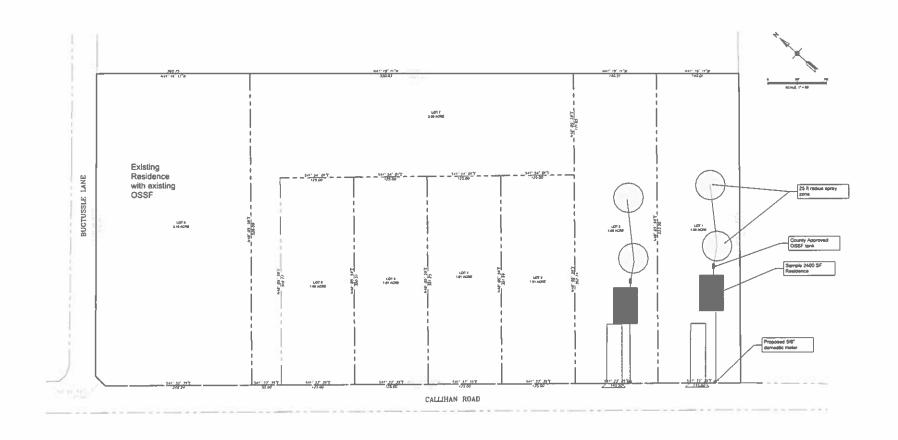
Sincerely,

Andrew Dodson, PE

**Dodson Civil Group, LLC** 

Andrew Dodson







#### MAP LEGEND

#### Area of Interest (AOI)

Area of Interest (AOI)

#### Soils

Soil Map Unit Polygons



Soil Map Unit Lines



Soil Map Unit Points

#### **Special Point Features**

Blowout

**Borrow Pit** 

Clay Spot 凝

Closed Depression

**Gravel Pit** 

Gravelly Spot

Landfill 0

Lava Flow

Marsh or swamp

Mine or Quarry

Miscellaneous Water

Perennial Water

Rock Outcrop

Saline Spot

Sandy Spot

Severely Eroded Spot

Sinkhole

Slide or Slip

Sodic Spot

Spoil Area

Stony Spot

2

Very Stony Spot

Ŷ Δ

Other

Special Line Features

Wet Spot

#### Water Features

Streams and Canals

#### Transportation

+++

Rails

Interstate Highways

**US Routes** 



Major Roads



Local Roads

#### **Background**



Aerial Photography

#### **MAP INFORMATION**

The soil surveys that comprise your AOI were mapped at 1:20,000.

Warning: Soil Map may not be valid at this scale.

Enlargement of maps beyond the scale of mapping can cause misunderstanding of the detail of mapping and accuracy of soil line placement. The maps do not show the small areas of contrasting soils that could have been shown at a more detailed scale.

Please rely on the bar scale on each map sheet for map measurements.

Source of Map: Natural Resources Conservation Service Web Soil Survey URL:

Coordinate System: Web Mercator (EPSG:3857)

Maps from the Web Soil Survey are based on the Web Mercator projection, which preserves direction and shape but distorts distance and area. A projection that preserves area, such as the Albers equal-area conic projection, should be used if more accurate calculations of distance or area are required.

This product is generated from the USDA-NRCS certified data as of the version date(s) listed below.

Soil Survey Area: Caldwell County, Texas Survey Area Data: Version 18, Aug 24, 2022

Soil map units are labeled (as space allows) for map scales 1:50,000 or larger.


Date(s) aerial images were photographed: Mar 13, 2022—Apr 6, 2022

The orthophoto or other base map on which the soil lines were compiled and digitized probably differs from the background imagery displayed on these maps. As a result, some minor shifting of map unit boundaries may be evident.

143

# **Map Unit Legend**

Map Unit Symbol	Map Unit Name	Acres in AOI	Percent of AOI
CfB	Crockett fine sandy loam, 1 to 3 percent slopes	1.8	12.8%
CrC2	Crockett soils, 2 to 5 percent slopes, eroded	12.4	87.2%
Totals for Area of Interest		14.2	100.0%



#### MAP INFORMATION MAP LEGEND The soil surveys that comprise your AOI were mapped at Area of Interest (AOI) **Background** 1:20,000. Aerial Photography Area of Interest (AOI) Soils Warning: Soil Map may not be valid at this scale. Soil Rating Polygons Entargement of maps beyond the scale of mapping can cause Very limited misunderstanding of the detail of mapping and accuracy of soil line placement. The maps do not show the small areas of Somewhat limited contrasting soils that could have been shown at a more detailed Not limited scale. Not rated or not available Please rely on the bar scale on each map sheet for map Soil Rating Lines measurements. Very limited Source of Map: Natural Resources Conservation Service Web Soil Survey URL: Somewhat limited Coordinate System: Web Mercator (EPSG:3857) Not limited Maps from the Web Soil Survey are based on the Web Mercator Not rated or not available projection, which preserves direction and shape but distorts distance and area. A projection that preserves area, such as the **Soil Rating Points** Albers equal-area conic projection, should be used if more Very limited accurate calculations of distance or area are required. Somewhat limited This product is generated from the USDA-NRCS certified data as of the version date(s) listed below. Not limited Soil Survey Area: Caldwell County, Texas Not rated or not available Survey Area Data: Version 18, Aug 24, 2022 **Water Features** Soil map units are labeled (as space allows) for map scales Streams and Canals 1:50,000 or larger. Transportation Date(s) aerial images were photographed: Mar 13, 2022—Apr 6, Rails Interstate Highways The orthophoto or other base map on which the soil lines were **US Routes** compiled and digitized probably differs from the background imagery displayed on these maps. As a result, some minor Major Roads shifting of map unit boundaries may be evident. Local Roads

# Septic System; Disinfection, Surface Application (TX)

Map unit symbol	Map unit name	Rating	Component name (percent)	Rating reasons (numeric values)	Acres in AOI	Percent of AOI
CfB	Crockett fine sandy loam, 1 to 3 percent slopes	Not limited	Crockett (85%)		1.8	12.8%
CrC2	Crockett soils, 2 to 5 percent slopes, eroded	Not limited	Crockett, moderately eroded (46%)		12.4	87.2%
			Crockett (44%)			
Totals for Area	of Interest				14.2	100.0%

Rating	Acres in AOI	Percent of AOI
Not limited	14.2	100.0%
Totals for Area of Interest	14.2	100.0%

# **Description**

The Septic System; Disinfection, Surface Application (TX) interpretation is a tool for assessing soil limitations for surface septic systems designed to treat household effluent. Suburban dwellings and farm and ranch homesteads, outbuildings, and recreational facilities require a means to safely dispose of effluent. The ratings are not intended to substitute for or replace the need for an onsite soil investigation to determine a site's soil restrictions and suitability. The interpretation ratings simply identify limiting soil features that can be found in the soil mapping unit and that may exist on site.

The Texas Commission on Environmental Quality publishes criteria and rules governing the location and installation of Disinfection, Surface Application systems. These rules and criteria are contained in "Texas Commission on Environmental Quality - TCEQ; Chapter 285: On-Site Sewage Facilities". Onsite investigation, evaluation, and system design must be conducted by a qualified professional in compliance with TCEQ policy, rules, and design guidelines.

Septic System; Disinfection, Surface Applications are surface application systems consisting of small diameter pressurized lines containing pressure reducing emitters that distribute disinfected effluent on the soil surface. The system is a evapotransportion system that utilizes vegetation and evaporation for treatment and utilization of effluent.

Soil properties and qualities that affect the treatment of the effluent are surface pH, depth to a seasonal high water table, depth to bedrock, depth to a cemented pan, and susceptibility to flooding or ponding. Shallow depth to bedrock, ice, or a cemented pan interferes with installation. Excessive slope may result in lateral seepage and surfacing of the effluent in down-slope areas. In addition, soil erosion is a hazard where absorption fields are installed in steep soils.

Ratings are both numerical and verbal. Numerical ratings or values indicate the relative severity or degree of limitation for individual soil restrictive (limiting) features. Ratings are shown for limiting soil features as decimal fractions ranging from 0.01 to 1.00. They indicate gradations between the point at which a soil feature has the greatest negative impact on the use (1.00), and the point at which the soil feature is not a limitation (0.00). Non-limiting soil features with a numerical rating of zero are not listed.

Rating class terms indicate the extent to which the soils are limited by the soil features that affect the soil interpretation. Verbal soil rating classes are based on the highest numerical rating for the most limiting soil feature(s) considered in the rating process. The "not limited" class (numerical value for the most restrictive feature = 0) indicates that the soil has no limiting features for the specified use. The "somewhat limited" class (numerical value for the most restrictive feature .01 to .99) indicates that the soil has limiting features for the specified use that can be overcome with proper planning, design, installation, and management. The effort required to overcome a soil limitation increases as the numerical rating increases. The "very limited" class (numerical value for the most restrictive feature = 1.00) indicates that the soil has one or more very limiting features that

can only be overcome with special planning, major soil modification, special design, or significant management practices.

Lesser soil restrictive features have a lower numerical value than the maximum used to rate the soil. They are identified to provide the user with additional information about soil limitations for the specific use. Lesser soil restrictive features also need to be considered in planning, design, installation, and management.

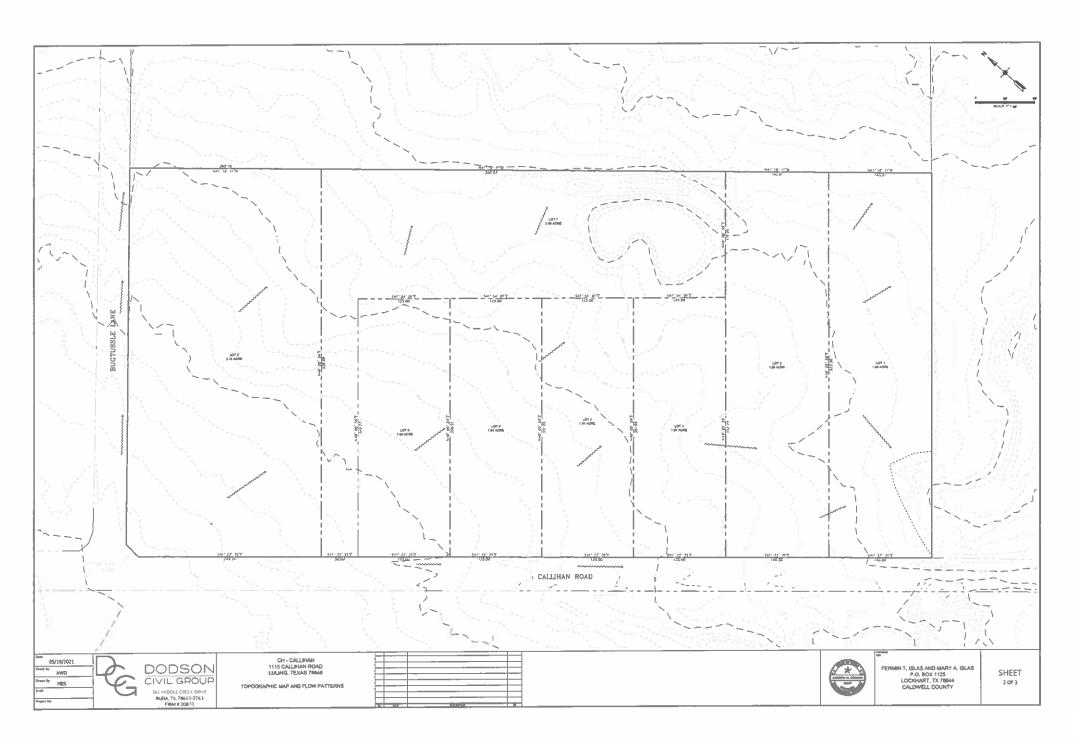
The map unit components listed for each map unit in the accompanying Summary by Map Unit table in Web Soil Survey or the Aggregation Report in Soil Data Viewer are determined by the aggregation method chosen, which is displayed on the report. An aggregated rating class is shown for each map unit. The components listed for each map unit are only those that have the same rating class as listed for the map unit. The percent composition of each component in a particular map unit is presented to help the user better understand the percentage of each map unit that has the rating presented.

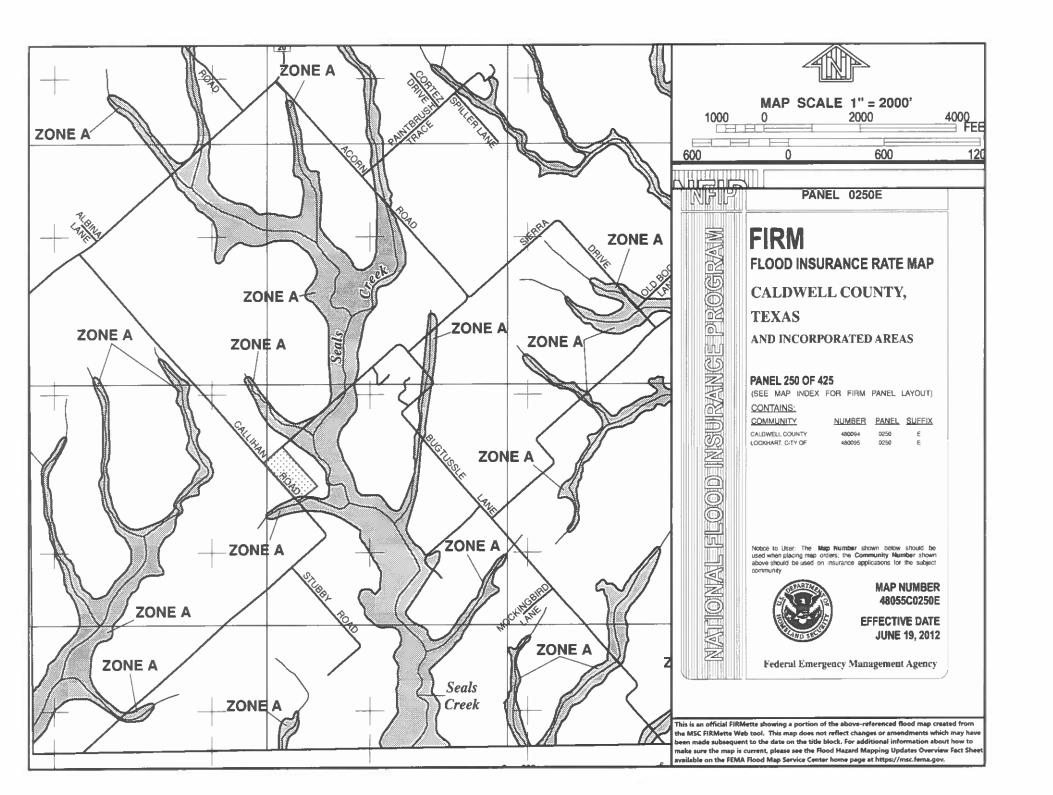
Other components with different ratings may be present in each map unit. The ratings for all components, regardless of the map unit aggregated rating, can be viewed by generating the Selected Soil Interpretations report with this interpretation included from the Soil Reports tab in Web Soil Survey or from the Soil Data Mart site. Onsite investigation is needed to validate these interpretations and to confirm the identity of the soil on a given site.

# Rating Options

Aggregation Method: Dominant Condition
Component Percent Cutoff: None Specified

Tie-break Rule: Higher





NOTICE OF CONFIDENTIALITY RIGHTS: IF YOU ARE A NATURAL PERSON, YOU MAY REMOVE OR STRIKE ANY OR ALL OF THE FOLLOWING INFORMATION FROM ANY INSTRUMENT THAT TRANSFERS AN INTEREST IN REAL PROPERTY BEFORE IT IS FILED FOR RECORD IN THE PUBLIC RECORDS: YOUR SOCIAL SECURITY NUMBER OR YOUR DRIVER'S LICENSE NUMBER.

#### Warranty Deed with Vendor's Lien

Date: May 28, 2009

Grantor:

Fermin T. Islas and Mary A. Islas, husband and wife

#### Grantor's Mailing Address:

Fermin T. Islas and Mary A. Islas P. O. Box 1125 Lockhart, TX 78644 Caldwell County

Grantee:

Robert Lee Plant and Tamara A. Plant, husband and wife

#### Grantee's Mailing Address:

Robert Lee Plant and Tamara A. Plant 1115 Callihan Road Lockhart, TX 78644 Caldwell County

#### Consideration:

Cash and a wraparound note ("Wraparound Lien Debt") of even date in the principal amount of ONE HUNDRED THIRTY-FIVE THOUSAND AND NO/100 DOLLARS (\$135,000.00) executed by Grantee, payable to the order of Grantor. The note is secured by a vendor's lien retained in this deed and by a deed of trust of even date from Grantee to Alan C. Fielder, trustee (collectively, the "Wraparound Lien").

#### Property (including any improvements):

BEING 13.177 acres of land, more or less, Nancy Reaville Survey, A-248, Caldwell County, Texas, and being more particularly described by metes and bounds in Exhibit "A" attached hereto and made a part hereof.

#### Reservations from Conveyance:

None

#### **Exceptions to Conveyance and Warranty:**

- Undivided one-half (1/2) interest of the oil, gas and minerals of grantors undivided interest in the property as reserved in a deed from Delma McWilliams, et al to Joe B. Smith dated December 13, 1973 and recorded in Volume 244 at Page 244 of the Deed Records of Caldwell County, Texas
- Undivided one-half (1/2) interest of the oil, gas and minerals of grantors undivided interest in the property as reserved in a deed from Earl McWilliams, et al to Joe B. Smith dated February 5, 1974 and recorded in Volume 361 at Page 247 of the Deed Records of Caldwell County, Texas.
- Undivided one-half (1/2) interest of the oil, gas and minerals of grantors undivided interest in the
  property as reserved in a deed from Alta Hageman, et al to Joe B. Smith dated February 13, 1973 and
  recorded in Volume 361 at Page 250 of the Deed Records of Caldwell County, Texas.
- Undivided one-half (1/2) interest of the oil, gas and minerals of grantors undivided interest in the
  property as reserved in a deed from Jonell Bluhm to Joe B. Smith dated February 13, 1973 and

recorded in Volume 361 at Page 254 of the Deed Records of Caldwell County, Texas.

- Undivided one-half (1/2) interest of the oil, gas and minerals of grantors undivided interest in the
  property as reserved in a deed from H. B. Allen Estate to Joe B. Smith dated January 14, 1974 and
  recorded in Volume 361 at Page 257 of the Deed Records of Caldwell County, Texas.
- Undivided one-half (1/2) interest of the oil, gas and minerals of grantors undivided interest in the
  property as reserved in a deed from Archie A. Roberts, et ux to The Veterans Land Board of the State
  of Texas dated January 26, 1982 and recorded in Volume 438 at Page 639 of the Deed Records of
  Caldwell County, Texas.
- Easement from Archie A. Roberts, et ux to Maxwell Water Supply Corporation dated October 11, 1977, recorded in Volume 392 at Page 7 of the Deed Records of Caldwell County, Texas.

Grantor, for the Consideration and subject to the Reservations from Conveyance and the Exceptions to Conveyance and Warranty, grants, sells, and conveys to Grantee the Property, together with all and singular the rights and appurtenances thereto in any way belonging, to have and to hold it to Grantee and Grantee's heirs, successors, and assigns forever. Grantor binds Grantor and Grantor's heirs and successors to warrant and forever defend all and singular the Property to Grantee and Grantee's heirs, successors, and assigns against every person whomsoever lawfully claiming or to claim the same or any part thereof, except as to the Reservations from Conveyance and the Exceptions to Conveyance and Warranty.

The vendor's lien against and superior title to the Property are retained until each note described is fully paid according to its terms, at which time this deed will become absolute.

As a material part of the Consideration for this deed, Grantor and Grantee agree that Grantee is taking the Property "AS IS" with any and all latent and patent defects and that there is no warranty by Grantor that the Property has a particular financial value or is fit for a particular purpose. Grantee acknowledges and stipulates that Grantee is not relying on any representation, statement, or other assertion with respect to the Property condition but is relying on Grantee's examination of the Property. Grantee takes the Property with the express understanding and stipulation that there are no express or implied warranties except for limited warranties of title set forth in this deed.

This conveyance is made subject to the prior lien ("Underlying Lien") of a deed of trust recorded in Volume 403, Page 863 of the real property records of Caldwell County, Texas, to Gary Brown, trustee, which secures payment of a promissory note ("Underlying Lien Debt") in the principal amount of SEVENTY THOUSAND AND NO/100 DOLLARS (\$70,000.00) payable to First Lockhart National Bank. Grantee in this deed does not assume payment of that Underlying Lien Debt. As further consideration Grantor promises to keep and perform all the covenants and obligations of the grantor named in the Underlying Lien deed of trust and to indemnify, defend, and hold Grantee harmless against any damages caused by Grantor's breach of its obligations under the Underlying Lien Debt and related documents, as long as Grantee is not in default on the Wraparound Lien Debt and documents relating to it.

When the context requires, singular nouns and pronouns include the plural.

Fermin T Islas

Mary A. Ialas

STATE OF TEXAS	)	
COUNTY OF CALDWELL	)	
This instrument was acknowledged	wledged	before me on May 28, 2009, by Fermin T. Islas.
Rebecca Reye Notary Public STATE OF TEX My Comm. Exp. July 24	AS	Notary Public, State of Texas My commission expires:
STATE OF TEXAS	)	
COUNTY OF CALDWELL	)	
This instrument was acknown	wledged	before me on May 28, 2009, by Mary A. Islas.
Rebecca Reyes Notary Public STATE OF TEXA My Comm. Exp. July 24,	s	Notary Public, State of Texas My commission expires:

# PREPARED IN THE OFFICE OF:

Alan C. Fielder, Attorney at Law 119 S. Main St. Lockhart, TX 78644 Tel: (512) 398-2338 Fax: (512) 398-7327

## AFTER RECORDING RETURN TO:

Flowers-McDowell Abstract Co. 119 S. Main St. Lockhart, TX 78644

Exhibit "A" Page\_\_\_\_of\_\_\_

Claude Hinkle Surveyors

All of a certain tract or parcel of land situated in Caldwell County, Texas and being a part of the Nancy Reaville Survey A--248 and being all of a tract of land called 13.16 acres and conveyed to Bruce W. Zachary et ux by deed recorded in Volume 140 Page 18 of the Official Records of Caldwell County, Texas and being more particularly described as follows:

BEGINNING at a 5/8" iron pin found used for basis of bearing in the North corner of the above mentioned 13.16 acre tract and in the SE line of County Road #115 (a.k.a. Bugtussie Lane) and in the West corner of a tract of land called 10.00 acres and conveyed to Frank J. Wilt by deed recorded in Volume 203 Page 489 of the said Official Records and further described in Volume 502 Page 243 of the Deed Records of Caldwell County, Texas for the North corner this tract.

THENCE S 39 degrees 3S minutes 30 seconds E with the NE line of the said 13.16 acre tract and the SW line of the said Wilt tract 1091.30 feet to a 5/8" Iroh pin found used for basis of bearing in the South corner of the said Wilt tract and the East corner of the said 13.16 acre tract and in the apparent NW line of a tract of land called 100 acres and conveyed to Clide M. Nalls et ux by deed recorded in Valume 188 Page 728 of the said Official Records for the East corner this tract.

THENCE S 49 degrees 49 minutes 41 seconds W with the SE line of the said 13.16 acre tract and the apparent NW line of the above mentioned 100 acre tract 522.61 feet to a 60d nall set in a 8" treated fence post in the occupied South comer of the said 13.16 acre tract and the apparent West comer of the said 100 acre tract and the NE line of County Road #112 (a.k.a. Callihan Road) for the South corner

THENCE N 39 degrees 49 minutes 53 seconds W with the SW line of the said 13.16 acre tract and the NE line of County Road #112 1079.75 feet to a 60d nail set in a 8" treated fence post in the Intersection of the NE line of County Road #112 and the SE line of County Road #115 for the West corner this tract.

THENCE with the NW line of the said 13.16 acre tract and the SE line of County Road #115 for the following two (2) courses:

(1) N 05 degrees 43 minutes 24 seconds E 23.55 feet to a 60d nail set in a 8" treated fence post for an angle point.

(2) N 50 degrees 22 minutes 34 seconds E 510.36 feet to the place of beginning containing 13.177 acres of land more or less.

I do hereby certify that the foregoing field notes are a true and correct description of a survey made on the ground under my direct supervision and completed on June 22, 2004. This survey is for use with this one transaction only. Only those prints containing the raised Surveyor's seal and an original "LIVE" signature should be considered official and relied upon by the user.



©Clauda Hinkle Surveyors, 2003 P.O. Box 1027 - Lockhart, Texas 78644 - Phone (512) 398-2000 - Fax (512) 398-7683

NINAS. SELLS COUNTY CLERK CALDWELK COUNTY, TEXAS y provisions agreen which resource the sale, rectal or whe of the described chaptry because of color or race is invalid and unerformable under Federal Law STATE OF TEXAS. OURSTY OF EXECUTIVE L. WITH A COLORY OF EXECUTIVE L. WHICH I WAS A COLORY OF EXECUTIVE COLORY OF EXECUTIVE COLORY OF EXECUTIVE COLORY OF EXECUTIVE L. WITH A COLORY OF EXECUTIVE COLORY OF EXECUTIVE COLORY OF EXECUTIVE COLORY OF EXECUTIVE COLORY SERVICE OF THE COLORY

MAY 2 3 2009



COUNTY CLERK CALDWELL COUNTY, TEXAS

# **Caldwell County Agenda Item**

**AGENDA DATE:** January 23, 2024

**Type of Agenda Item:** Subdivision

**Subject:** To approve the Final Plat of Tenny Creek Ranch consisting of

20 residential lots on approximately 60.583 acres located on

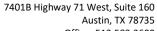
Hall Road in Luling, Texas.

**Costs:** \$0.00

**Agenda Speakers:** Commissioner Horne/Kasi Miles

Backup Materials: Attached

**Total # of Pages:** 40



Office: 512.583.2600 Fax: 800.587.2817

Doucetengineers.com

January 5, 2024

DOUCET

Kasi Miles Caldwell County 1700 FM 2720 Lockhart, Texas 78644

Re: Tenney Creek Ranch Final Plat

Project No. 1911-312-02

Dear Ms. Miles,

Doucet has completed our review of the final plat application for Tenney Creek Ranch, a 20-lot subdivision of a +/-60.583 acres located at 269 Hall Road, Luling, Texas. The subdivision will be served by OSSF and water provided by Individual Wells.

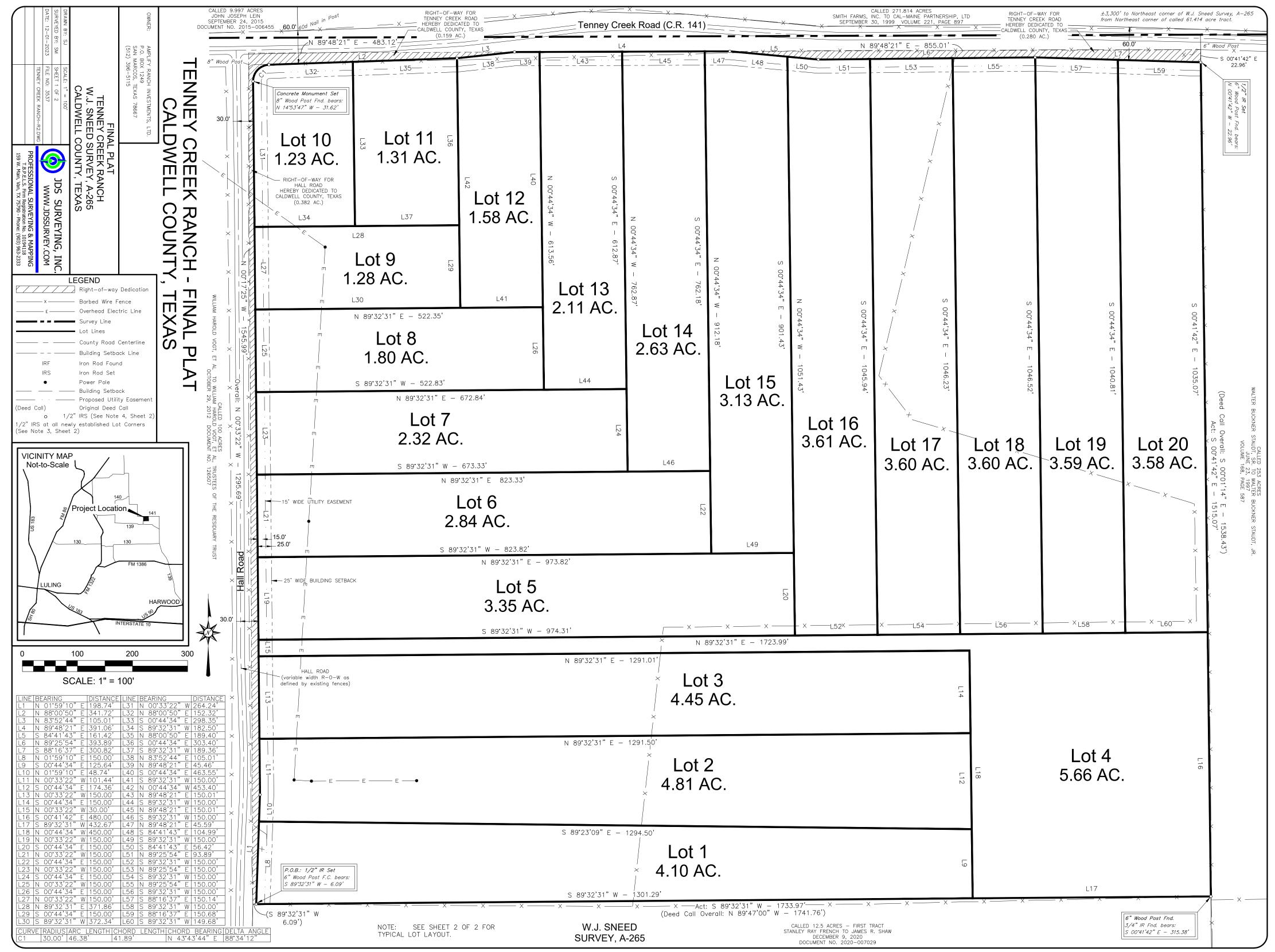
The final plat appears to be in general conformance with the rules and regulations of Caldwell County. Therefore, we recommend placing the plat on the Commissioners Court agenda for consideration.

It is our pleasure to be of assistance to the County on this project.

Kimberly Johnson-Hopkins

Kimberly Johnson-Hopkins Planner, Land Development

TBPE Firm # 3937
State of Texas Surveying Firm Certification # 10105800



# TENNEY CREEK RANCH - FINAL PLAT CALDWELL COUNTY, TEXAS

# NOTES:

- 1. ACCORDING TO F.E.M.A. FLOOD INSURANCE RATE MAP COMMUNITY PANEL NO. 48055C0400F, DATED 12/30/2020, THE PROPERTY SHOWN HEREON LIES WITHIN ZONE X "OTHER AREAS", BEING DEFINED AS "AREAS DETERMINED TO BE OUTSIDE THE 0.2% ANNUAL CHANCE FLOODPLAIN."
- 2. THE BEARINGS HEREON WERE ORIENTED TO AGREE WITH GRID NORTH AND WERE DERIVED USING G.P.S. EQUIPMENT. (TEXAS SOUTH CENTRAL ZONE - NAD 83).
- 3. IRON ROD SET WITH PLASTIC CAP STAMPED (JDS 10194118) AT ALL NEWLY ESTABLISHED LOT CORNERS UNLESS OTHERWISE NOTED.
- 4. "O" DENOTES 1/2" IRON ROD SET WITH PLASTIC CAP STAMPED (JDS 10194118) UNLESS OTHERWISE
- 5. ELECTRIC SERVICE TO BE PROVIDED BY BLUEBONNET ELECTRIC COOPERATIVE. WASTEWATER DISPOSAL
- 6. BLOCKING THE FLOW OF WATER OR CONSTRUCTION OF IMPROVEMENTS IN DRAINAGE EASEMENTS, AND FILLING OR OBSTRUCTION OF THE FLOODWAY IS PROHIBITED; AND, THE EXISTING CREEKS OR DRAINAGE CHANNELS TRAVERSING ALONG OR ACROSS THE SUBDIVIDED TRACTS WILL REMAIN AS OPEN CHANNELS, AND WILL BE MAINTAINED BY THE INDIVIDUAL OWNERS OF THE LOT OR LOTS THAT ARE TRAVERSED BY OR ADJACENT TO THE CREEKS OR DRAINAGE CHANNELS; AND, CALDWELL COUNTY WILL NOT BE RESPONSIBLE FOR ANY PROPERTY DAMAGE, PROPERTY LOSS, PERSONAL INJURY, OR LOSS OF LIFE BY FLOODING OR FLOODING CONDITIONS; AND CALDWELL COUNTY WILL NOT BE RESPONSIBLE FOR THE MAINTENANCE AND OPERATION OF DRAINAGE WAYS FOR THE CONTROL OF EROSION LOCATED ON PRIVATE PROPERTY. CALDWELL COUNTY EMPLOYEES SHALL HAVE THE RIGHT TO ENTER ANY DRAINAGE EASEMENT.
- 7. TOTAL ACREAGE FOR SUBDIVISION SHOWN IS 60.583 ACRES.

WILL BE THROUGH SEPTIC SYSTEMS.

- 8. BEFORE DRIVEWAY CONSTRUCTION ON ANY LOT WITHIN THIS SUBDIVISION PERMITTING ACCESS ONTO A PUBLICLY DEDICATED COUNTY ROADWAY AND/OR STATE HIGHWAY CAN BEGIN, A DRIVEWAY PERMIT MUST BE OBTAINED FROM THE APPROPRIATE COUNTY ROAD AND BRIDGE DEPARTMENT AND/OR TXDOT.
- 9. NO LOTS ARE TO BE OCCUPIED UNTIL OSSF PERMITTED OR PUBLIC SEWER, WATER AND ELECTRICITY AND ROADS HAVE BEEN PROVIDED AND CONSTRUCTION IS COMPLETED AND APPROVED BY CALDWELL COUNTY SANITATION DEPARTMENT.
- 10. 25' WIDE BUILDING SETBACK LINE ALONG THE LOT LINES THAT SHARE A COMMON BOUNDARY LINE WITH A MAIN ROAD.
- 11. THIS PROPERTY LOCATED WITHIN CALDWELL COUNTY PRECINCT NO. 2
- 12. THIS PROPERTY LOCATED WITHIN CALDWELL COUNTY ESD NO. 2
- 13. THIS PROPERTY LOCATED WITHIN LULING INDEPENDENT SCHOOL DISTRICT
- 14. EACH LOT SHALL SUBJECT TO A 15' WIDE PUBLIC UTILITY EASEMENT ADJACENT TO THE FRONT OF THE PROPERTY LINE.

ADDITIONAL DRAINAGE EASEMENT NOTE: DRAINAGE EASEMENTS:

NO STRUCTURES SHALL BE PERMITTED WITHIN DRAINAGE EASEMENTS EXCEPT:

STORM CONTROL STRUCTURES SPECIFICALLY DESIGNED AND APPROVED BY THE REGULATING BODY(IES) OR

FENCES OF OPEN DESIGN TO ALLOW THE FREE FLOW OF WATER EACH OWNER OF ANY PORTION OF THE PROPERTY OVER WHICH A DRAINAGE EASEMENT IS LOCATED SHALL HAVE THE OBLIGATION AND LIABILITY TO CONTINUOUSLY MAINTAIN THE FACILITIES LOCATED ON THAT OWNER'S PROPERTY IN ACCORDANCE WITH THE REQUIREMENTS OF THE COUNTY AND IN A GOOD AND FUNCTIONING CONDITION, AT THAT OWNERS COST AND EXPENSE. RESPONSIBILITY FOR MAINTAINING IMPROVEMENTS IN THE DRAINAGE EASEMENTS SHOWN HEREON IS LOT OWNER. BLOCKING, FILLING, OBSTRUCTING FLOW, OR ALTERING OF A DRAINAGE EASEMENT IS PROHIBITED WITHOUT EXPRESS APPROVAL OF CALDWELL COUNTY. THE COUNTY AND OTHER GOVERNMENTAL AUTHORITIES SHALL HAVE THE RIGHT TO, AND ARE HEREBY GRANTED AN EASEMENT AND RIGHT OF ENTRY TO, INSPECT, MONITOR, AND OTHERWISE ACCESS IN, UPON AND ACROSS ALL DRAINAGE EASEMENTS DEDICATED BY THIS PLAT. IN THE EVENT OF THE FAILURE OF LOT OWNER TO MEET ITS OBLIGATIONS UNDER THE PRECEDING PARAGRAPH, THE COUNTY OR OTHER GOVERNMENTAL AUTHORITY SHALL HAVE THE RIGHT TO PERFORM THE OBLIGATIONS OF SUCH OWNER AND THE OWNER DEFAULTING IN SUCH OBLIGATION SHALL BE LIABLE AND OBLIGATED FOR THE COSTS AND EXPENSES INCURRED BY THE COUNTY OR OTHER GOVERNMENTAL AUTHORITY.

Legal Description:

60.583 ACRES

All that certain lot, tract or parcel of land located within the William J. Sneed survey, Abstract No. 265 of Caldwell County, Texas, being a portion of a called 61.414 acre tract as described in a deed from Jesus Escoto to Amplify Ranch Investments, LTD, dated March 24, 2023 and recorded in Document No. 2023-001807 of the Official Public Records of Caldwell County, Texas, and this 60.583 acre tract being more fully described as follows:

Beginning at a 1/2" iron rod set in the North line of a called 12.5 acre tract, described as first tract in a deed from Stanley Ray French to James R. Shaw, dated December 9, 2020 and recorded in Document No. 2020-007029, from which a 6" wood post fence corner found in the east line of Hall Road at the Northwest corner of said 12.5 acre tract, bears S 89 deg. 32 min. 31 sec. West, a distance of 6.09 feet;

Thence across said 61.414 acre tract, the following five (5) courses and distances:

North 01 deg. 59 min. 10 sec. East, a distance of 198.74 feet to a 1/2" Iron Rod Set for corner;

North 00 deg. 33 min. 22 sec. West, a distance of 1,295.69 feet to a Concrete Monument Set for corner and being at the beginning of a curve to the right, having a delta angle of 88 deg. 34 min. 12 sec., a radius of 30.00 feet, and a chord bearing and length of North 43 deg. 43 min. 44 sec. East, 41.89 feet, from which a 8" Wood Post Found, bears North 14 deg. 53 min. 47 sec. West, a distance of 31.62 feet;

With said curve to the right, an arc length of 46.38 feet to a 1/2" Iron Rod Set for corner;

North 88 deg. 00 min. 50 sec. East, a distance of 341.72 feet to a 1/2" Iron Rod Set for corner;

North 83 deg. 52 min. 44 sec. East, a distance of 105.01 feet to a 1/2" Iron Rod Set for corner in the North line of said 61.414 acre tract;

THENCE North 89 deg. 48 min. 21 sec. East, with the North line of said 61.414 acre tract, a distance of 391.06 feet to a 1/2" Iron Rod Set for corner;

THENCE across said 61.414 acre tract, the following three (3) courses and distances:

South 84 deg. 41 min. 43 sec. East, a distance of 161.42 feet to a 1/2" Iron Rod Set for corner;

North 89 deg. 25 min. 54 sec. East, a distance of 393.89 feet to a 1/2" Iron Rod Set for corner;

South 88 deg. 16 min. 37 sec. East, a distance of 300.82 feet to a 1/2" Iron Rod Set for corner, from which a 6" wood post fence corner found in the south line of Tenney Creek Road at the Northeast corner of said 61.414 acre tract and being the occupied Northwest corner of a called 253 acre tract as described in a deed from Walter Buckner Staudt, Sr. to Walter Buckner Staudt, Jr., dated June 23, 1997 and recorded in Volume 168, Page 587, bears North 00 deg. 41 min. 42 sec. West, a distance of 22.96 feet;

THENCE South 00 deg. 41 min. 42 sec. East, with the West line of said 253 acre tract, a distance of 1,515.07 feet to a 6" Wood Post fence corner found at the Northeast corner of said 12.5 acre tract, from which a 3/4" Iron Rod Found at the Southeast corner of said 12.5 acre tract, bears South 00 deg. 41 min. 42 sec. East, a distance of 315.38 feet;

THENCE South 89 deg. 32 min. 31 sec. West, with the North line of said 12.5 acre tract, a distance of 1,733.97 feet to the POINT OF BEGINNING and containing 60.583 acres of land, more or less.

SURVEYOR: JDS SURVEYING INC. 159 W. MAIN ST. VAN, TEXAS 75790 JACE D. SCARBROUGH, R.P.L.S. 6289 (903) 963-2333

NO. 10194118

**ENGINEER:** KEVIN WARE, PE, REM, QEP 500 MOSELEY ROAD CROSS ROADS, TEXAS 76227 (940) 387 - 0805

OWNER/DEVELOPER: AMPLIFY RANCH INVESTMENTS, LTD. P.O. BOX 1249 SAN MARCOS, TEXAS 78667 (512) 396-5115

TEXAS BOARD OF ENGINEERING #F-12214 TBPELS FIRM REGISTRATION

> The bearings hereon were oriented to agree with Grid North and were derived by the use of G.P.S. equipment.

I, Jace D. Scarbrough, do hereby state that this plat

FINAL PLAT TENNEY CREEK RANCH W.J. SNEED SURVEY, A-265 CALDWELL COUNTY, TEXAS

DRAWN BY: SJ	SCALE: 1" = 100'
SURVEYED BY: SM	SHEET 2 OF 2
DATE: 12-01-2023	FILE NO: 3537
	TENNEY CREEK RANCH-R2.DWG




J<mark>ace D. Scarbrough — R.P.</mark>L.S. No. 6289

GIVEN UNDER MY HAND & SEAL, this the

(TX South Central Zone - NAD 83)

1st day of December, 2023.



STATE OF TEXAS COUNTY OF CALDWELL

#### KNOW ALL MEN BY THESE PRESENTS:

THAT ZACH POTTS, ACTING HEREIN BY AND THROUGH AMPLIFY RANCH INVESTMENTS, LTD., OWNER OF A CALLED 61.414 ACRE TRACT, LOCATED IN THE WILLIAM J. SNEED SURVEY, ABSTRACT NO. 265 OF CALDWELL COUNTY, TEXAS AS DESCRIBED IN A DEED FROM JESUS ESCOTO TO AMPLIFY RANCH INVESTMENTS, LTD, DATED MARCH 24, 2023 AND RECORDED IN DOCUMENT NO. 2023-001807 OF THE OFFICIAL PUBLIC RECORDS OF CALDWELL COUNTY, TEXAS, DOES HEREBY SUBDIVIDE SAID DEED CALLED 61.414 ACRES IN ACCORDANCE WITH THE PLAT SHOWN HEREON, TO BE KNOW AS:

#### TENNEY CREEK RANCH

AND DO HEREBY DEDICATE TO THE PUBLIC THE USE OF ALL EASEMENTS SHOWN HEREON, SUBJECT TO ANY EASEMENTS AND/OR RESTRICTIONS HERETOFORE GRANTED AND NOT RELEASED.

WITNESS MY HAND THIS THE \_\_\_\_\_ DAY OF \_\_\_\_\_, 20\_\_\_ A.D.

ZACH POTTS AMPLIFY RANCH INVESTMENTS, LTD. P.O. BOX 1249 SAN MARCOS, TEXAS 78667 (512) 396-5115

STATE OF TEXAS

THIS INSTRUMENT WAS ACKNOWLEDGED BEFORE ME ON \_\_\_\_\_ DAY OF \_\_\_\_\_\_, 20\_\_\_ A.D. BY THOMAS STAUB.

GIVEN UNDER MY HAND AND SEAL OF OFFICE THIS THE \_\_\_\_\_ DAY OF \_\_\_\_\_\_, 20\_\_\_ A.D.

NOTARY PUBLIC

#### CALDWELL COUNTY ON-SITE WASTEWATER PROGRAM NOTES

- 1. NO STRUCTURE IN THIS SUBDIVISION SHALL BE OCCUPIED UNTIL CONNECTED TO A PUBLIC SEWER SYSTEM OR A PRIVATE ON-SITE SEWAGE DISPOSAL SYSTEM APPROVED BY THE CALDWELL COUNTY ON-SITE WASTEWATER PROGRAM.
- 2. NO STRUCTURE IN THIS SUBDIVISION SHALL BE OCCUPIED UNTIL CONNECTED TO A POTABLE WATER SUPPLY FROM AN APPROVED PUBLIC WATER SYSTEM OR WELL.
- 3. NO ON-SITE WASTEWATER DISPOSAL SYSTEM MAY BE INSTALLED WITHIN 100 FEET OF A PRIVATE WATER WELL NOR MAY AN ON-SITE WASTEWATER DISPOSAL SYSTEM BE INSTALLED WITHIN 150 FEET OF A PUBLIC WATER WELL.
- 4. NO CONSTRUCTION MAY BEGIN ON ANY LOT IN THIS SUBDIVISION UNTIL PLANS FOR THE PRIVATE ON-SITE WASTEWATER DISPOSAL SYSTEM ARE SUBMITTED AND APPROVED BY THE CALDWELL COUNTY ON-SITE WASTEWATER PROGRAM.
- 5. THESE RESTRICTIONS ARE ENFORCEABLE BY THE CALDWELL COUNTY ON-SITE WASTEWATER PROGRAM AND/OR LOT OWNERS.

KASL MILES, R.S. DIRECTOR OF SANITATION STATE OF TEXAS

COUNTY OF CALDWELL

STATE OF TEXAS

COUNTY OF CALDWELL

KNOW ALL MEN BY THESE PRESENTS:

THAT I, TERESA RODRIGUEZ, CLERK OF THE COUNTY COURT OF CALDWELL COUNTY, DO HEREBY CERTIFY THAT THE FOREGOING INSTRUMENT IN WRITING, WITH ITS CERTIFICATE OF AUTHENTICATION WAS FILED FOR RECORD IN MY OFFICE ON THE \_\_\_\_\_ DAY OF \_\_\_\_ 20\_\_\_\_ A.D., AT \_\_\_\_\_\_ O'CLOCK \_\_.M., AND DULY RECORDED THIS \_\_\_\_\_ DAY OF \_\_\_\_\_\_, 20\_\_\_ A.D., AT \_\_\_\_\_ O'CLOCK, \_\_.M., IN THE PLAT RECORDS OF CALDWELL COUNTY IN CABINET \_\_\_\_\_, SLIDE \_\_\_\_.

TO CERTIFY WHICH, WITNESS MY HAND AND SEAL AT THE COUNTY COURT OF CALDWELL COUNTY, AT MY OFFICE IN LOCKHART, TEXAS, THE DATE

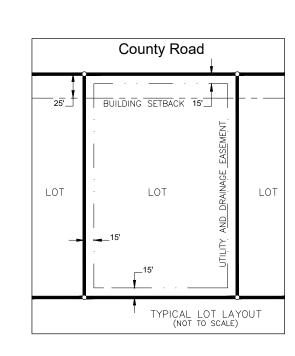
TERESA RODRIGUEZ, COUNTY CLERK CALDWELL, COUNTY, TEXAS BY: DEPUTY

KNOW ALL MEN BY THESE PRESENTS:

THAT I, TERESA RODRIGUEZ, COUNTY CLERK OF CALDWELL COUNTY, TEXAS, DO HEREBY CERTIFY THAT THIS MAP OR PLAT, WITH FIELD NOTES HEREON, THAT A SUBDIVISION HAVING BEEN FULLY PRESENTED TO THE COMMISSIONERS' COURT OF CALDWELL COUNTY, TEXAS, AND BY THE SAID COURT DULY CONSIDERED, WERE ON THIS DAY APPROVED AND PLAT IS AUTHORIZED TO BE REGISTERED AND RECORDED IN THE PROPER RECORDS OF THE COUNTY CLERK OF CALDWELL COUNTY, TEXAS

TERESA RODRIGUEZ, COUNTY CLERK CALDWELL COUNTY, TEXAS

DATE



# Caldwell County Development Application



Date Submitted	
10/9/23	
Type of Application	
Preliminary Plat	
Final Plat (New)	
Short Form Final Plat	
Replat	
Subdivision Construction Plans	
Floodplain	
Commercial Development	
Application	on Contacts
1. Owner Information (i.e. Land owner name, address,	, contact name, phone, email)
Amplify Ranch Investments, LTD. PO Box 1249 San Marcos, TX 78667 940-367-0893	
2. Applicant Information (i.e. Developer name, address	s, contact name, phone, email)
Austin Crabill PO Box 1249 San Marcos, TX 78667 940-367-0893	

3. Designated Contact (i.e. Person County will coord Include name, address, contact name, phone, email)	inate with in regards to comments/approvals.
Austin Crabill PO Box 1249 San Marcos, TX 78667 940-367-0893	
4. Consultants (*If applicable)	
N/A	
Licensed Professional Engineer*:	
Eikon 500 Moseley Road Crossroads, TX 76277 940-387-0805	
Registered Professional Land Surveyor*:	
JDS Surveying 159 W. Main Van, TX 75790 903-963-2333	
Registered Sanitarian*:	
WillCo Engineering, PLLC 2947 Highland Lakes Dr. Missouri City, TX 77459 713-502-0650	
Geoscientists*:	I
N/A	

# **Application Questionnaire**

Property Address (or approximate location)	
269 Hall Road Luling, TX 78648	
Survey Information (Survey/Abstract, Acreage, Record	ed Vol/Pg/Instrument):
61.061 acres located within the William J. Sneed Surv	ey, Abstract No. 265 of Caldwell County, T
Parcel Tax ID Number	
23329	
Caldwell County Precinct Number	
Precinct 1	
Precinct 2	
Precinct 3	
Precinct 4	
Located in City ETJ:	
Yes, City Name:	
☑ No	
Anticipated source of water in the development	
Individual Wells	
Rainwater Collection System(s)	
From Groundwater	
From Surface Water	
Water Provider:	
Anticipated wastewater system in the development	
Standard/Conventional On-Site Sewage Facility	
Advanced On-Site Sewage Facility	
Sewer Provider:	
Project Description	
20 Acres of vacant land ranging from 1.27 acre lots up to 5.66 acre lots. Lots will be sold vacant with no construction.	

# **Subdivision Plat Application Questionnaire**

Proposed Name of Subdivision:	
Tenney Creek Ranch	
If application is for a replat (list reason(s) for the replat)	
Total Acreage of Subject Property	
61.061	
Total Proposed Residential Lots	
20	
Total Proposed Commercial Lots	
0_	
Type of Construction	
None	
Has Appropriate Application Checklist been attached?	
✓ Yes	
☐ No	
Owner's	Certification
I hereby certify that I have given permission for the belome in all matters affecting said Application. The below it	
Owner Name: Amplify Ranch Investments, LTD.	Phone Number: 940-367-0893
Applicant Name: Austin Crabill	Phone Number: 940-367-0893
Owner Email: austin@tx-land.com	
Owner Signature: 2 at Heths	
Zach Potts, General Partner of Amplify Ranch Investment	s, LTD.

AMPLIFY RANCH INVESTMENTS LTD.

PO BOX 1249
SAN MARCOS, TX 78667

AV FOTHE Caldwell County
Three Thousand Sover Hundred Fifty Dollars & edico to Dollars

EMO Final Plat Fee - Temey Creck

Ranch

BOSILITAR

1.178

1.178

1.178

1.178

1.178

1.178

1.178

1.178

1.178

1.178

1.178

1.178

1.178

1.178

1.178

1.178

1.178

1.178

1.178

1.178

1.178

1.178

1.178

1.178

1.178

1.178

1.178

1.178

1.178

1.178

1.178

1.178

1.178

1.178

1.178

1.178

1.178

1.178

1.178

1.178

1.178

1.178

1.178

1.178

1.178

1.178

1.178

1.178

1.178

1.178

1.178

1.178

1.178

1.178

1.178

1.178

1.178

1.178

1.178

1.178

1.178

1.178

1.178

1.178

1.178

1.178

1.178

1.178

1.178

1.178

1.178

1.178

1.178

1.178

1.178

1.178

1.178

1.178

1.178

1.178

1.178

1.178

1.178

1.178

1.178

1.178

1.178

1.178

1.178

1.178

1.178

1.178

1.178

1.178

1.178

1.178

1.178

1.178

1.178

1.178

1.178

1.178

1.178

1.178

1.178

1.178

1.178

1.178

1.178

1.178

1.178

1.178

1.178

1.178

1.178

1.178

1.178

1.178

1.178

1.178

1.178

1.178

1.178

1.178

1.178

1.178

1.178

1.178

1.178

1.178

1.178

1.178

1.178

1.178

1.178

1.178

1.178

1.178

1.178

1.178

1.178

1.178

1.178

1.178

1.178

1.178

1.178

1.178

1.178

1.178

1.178

1.178

1.178

1.178

1.178

1.178

1.178

1.178

1.178

1.178

1.178

1.178

1.178

1.178

1.178

1.178

1.178

1.178

1.178

1.178

1.178

1.178

1.178

1.178

1.178

1.178

1.178

1.178

1.178

1.178

1.178

1.178

1.178

1.178

1.178

1.178

1.178

1.178

1.178

1.178

1.178

1.178

1.178

1.178

1.178

1.178

1.178

1.178

1.178

1.178

1.178

1.178

1.178

1.178

1.178

1.178

1.178

1.178

1.178

1.178

1.178

1.178

1.178

1.178

1.178

1.178

1.178

1.178

1.178

1.178

1.178

1.178

1.178

1.178

1.178

1.178

1.178

1.178

1.178

1.178

1.178

1.178

1.178

1.178

1.178

1.178

1.178

1.178

1.178

1.178

1.178

1.178

1.178

1.178

1.178

1.178

1.178

1.178

1.178

1.178

1.178

1.178

1.178

1.178

1.178

1.178

1.178

1.178

1.178

1.178

1.178

1.178

1.178

CALDWELL COUNTY SANITATION DEPT.

1700 FM 2720

LOCKHART, TEXAS 78644
(512) 398-1803

DATE

O 9605

(512) 398-1803

DATE

O 9605

O 10-23

RECEIVED FROM MUP LANGE SHAPE STORY

FOR FAIRMENT 3,750, FT CHEDIT CARD BY LOW L. Thank, You

BALANCE DUE

MONEY OPDER

# CONFIDENTIAL

# WATER AVAILABILITY STUDY

July 17, 2023

Tenney Creek Ranch Development
Southeast Corner of Hall Road and County Road 141
Luling, Caldwell County, Texas, 78648



## **Prepared For:**

Tenney Creek Ranch Attn: Mr. Austin Crabill

P: (940) 367-0893 E: austin@tx-land.com Prepared By:



Eikon Consulting Group, LLC 500 Moseley Road Cross Roads, Texas 76227

#F-12214

O: (940) 387-0805 F: (940) 387-0830



500 Moseley Road | Cross Roads, Texas 76227 | (940) 387-0805

July 17, 2023

Tenney Creek Ranch Attn: Mr. Austin Crabill

Re: Water Availability Study: Tenney Creek Ranch Development, Southeast Corner of Hall Road and County Road 141, Luling, Caldwell County, Texas 78648

Dear Mr. Crabill,

Eikon Consulting Group, LLC (Eikon) is pleased to submit the enclosed Water Availability Study report for the above-referenced site. This study was performed in accordance with our proposal dated May 2, 2023.

We appreciate the opportunity to perform these services for you. Please contact us if you have questions regarding this information or if we can provide any other services.

Sincerely,

Travis Reddick

Project Manager

Travis Oaks, REP, GIT VP of Environmental Services

Unais Pales

Kevin Ware, P.E.

Principal

TPBE Firm No. 12759

## **TABLE OF CONTENTS**

EXEC	UTIVE SUMMARYi
1.0	INTRODUCTION 1
1.1	Site Description
1.2	2 Scope of Services
2.0	PHYSICAL SETTING
3.0	FIELD WORK SUMMARY 2
3.1	Drilling and Well Construction
3.2	Pump Test
4.0	BOREHOLE LITHOLOGY
5.0	DATA ANALYSIS
5.1	1 Aquifer Characteristics4
5.2	2 Transmissivity4
5.3	3 Storativity4
5.4	
5.5	5 Radius of Influence5
6.0	WATER QUALITY ANALYSIS
7.0	FINDINGS AND CONCLUSIONS
8.0	DECLARATION
9.0	REFERENCES
	APPENDICES
APPE	NDIX A Pumping & Observation Well Graphs / Maps

Pumping Well (PW-1) and Observation Well (OW-1) Data

TCEQ Certification Groundwater Availability Certification for Platting Form

Radius of Influence Table

Water Quality Analysis Report

State Well Reports

APPENDIX B

APPENDIX C

APPENDIX D APPENDIX E

APPENDIX F



#### **EXECUTIVE SUMMARY**

This Water Availability Study was performed at the proposed Tenney Creek Ranch, Caldwell County, Luling, Texas in accordance with our proposal dated May 2, 2023. The developer, Mr. Crabill, has requested the water availability study for the proposed subdivision to be served by individual private wells on lots 1-20. The information reviewed consisted of a 24-hour constant rate pump test, monitoring of pumping and observation wells, analysis of pump test data, evaluation of availability of groundwater at the site based upon the aquifer parameters, and water quality analysis.

A cursory summary of findings is provided below. It should be recognized that details were not included or fully developed in this section, and the report must be read in its entirety for a comprehensive understanding of the items contained herein.

The site is mostly undeveloped land with one (1) single-family home located at the southeastern corner of Hall Road and County Road 141, Caldwell County, Luling, Texas 78648. The Tenney Creek Ranch Development is a proposed subdivision consisting of twenty (20) lots totaling 62.09 acres. For the purposes of this study, the average size of 3.10 acres was used based on the preliminary plat map. It is assumed that an average residence uses up to 100 gallons per capita per day (GPCD) and that the average household is three people, or 300 gpd (gallons per day) per household, or 0.21 gpm (gallons per minute). Assuming twenty (20) lots when fully developed, the subdivision will require, cumulatively, 4.2 gpm or approximately 6,048 gpd, or 6.77 acre-feet per year.

In the analysis, the pumping rate 0.21 gpm per well was used as the average household demand. Data obtained from the 24-hour pumping test and recovery period was used to estimate the aquifer parameters. The parameters derived from the pumping test data were used to estimate the radius of influence for the household wells for select pumping rates and periods. A recharge rate into the aquifer was estimated to be 1.2 in/yr based upon data from the Texas Water Development Board. The recharge rate was estimated to be 0.06 gpm per lot, with an average usage rate of 0.21 gpm, leaving a net usage rate of 0.15 gpm. The second scenario evaluated was simulating pumping a single well the total or aggregate demand of the subdivision, a rate of 3.0 gpm continuously for ten years and thirty years with no recharge effects and at a rate of 4.2 gpm.

#### CONCLUSION

The results of the groundwater availability study estimate that there is sufficient groundwater available in the aquifer tested beneath the proposed subdivision to support the development at full build-out (eight single family residential lots). Rainwater harvesting is strongly encouraged due to the limited groundwater supplies in the Carrizo Wilcox Aquifer area. Low flow water fixtures should be used, and xeriscaping is encouraged. Water conservation is strongly encouraged. The results of this analysis indicate that under the scenario of one aggregate well (pumping for the



entire subdivision demand) pumping continuously at a rate of 4.2 gpm for 30 years with no recharge would yield a drawdown of approximately 3.45 feet at the wellhead. Since it is not realistic to assume that there will be continuous pumping and no recharge (particularly for thirty years), it is realistically estimated that the maximum drawdown for the 30-year continuous pumping period is projected to be much less. The results of the water quality testing indicate that the water is suitable for drinking water. Owners should have their wells tested for bacteria periodically. Although not specifically tested for in this case and there are no established regulatory limits for hardness case, hardness is a common occurrence in groundwater in this area. Water may be treated for hardness with a water softener. The water is a suitable potable water source based upon the parameters tested.

#### WATER AVAILABILITY STUDY

Tenney Creek Development
Southeast Corner of Hall Road and County Road 141
Luling, Caldwell County, Texas 78648
Report Issuance Date: July 17, 2023

#### 1.0 INTRODUCTION

# 1.1 Site Description

Site Name	Tenney Creek Ranch Development
Site Location/Address	Southeast Corner of Hall Road and County Road 141, Luling, Caldwell County, Texas 78648
Land Area	62.09 Acres
Site Description	One (1) single family home on approximately 62 09 acres of land.

#### 1.2 Scope of Services

The water availability study was performed in accordance with our proposal dated May 2, 2023. The purpose of this water availability study was to assist the client in developing information to identify if there is sufficient groundwater available in the aquifer tested beneath the proposed subdivision to support the Tenney Creek Ranch Development. This purpose was undertaken through user-provided information, a 24-hour constant rate pump taste, monitoring of pumping and observation wells, analysis of pump test data, evaluation of availability of groundwater at the site based upon the aquifer parameters, and water quality analysis.



#### 2.0 PHYSICAL SETTING

# **Physical Setting**

PHYSICAL SETTI	NG INFORMATION FOR SITE AND SURROUNDING AREA	SOURCE	
Topography (Refer to Appe	endix A for an excerpt of the Topographic Map)		
Site Elevation	480 ft (NGVD)	Harwood, Texas USGS Topographic Map Dated 2022	
Surface Runoff/ Topographic Gradient	Sloping toward the west		
Closest Surface Water	McNeil Creek, located approximately 1,600 feet south of the site.		
Soil Characteristics			
Soil Type	Chaney loamy fine sand, valleys, Crockett fine sandy loam, 1-3% slopes, Jedd stony soils, 5-20% slopes, and Rosanky loamy fine sand, 1-8% slopes		
Description	This complex consists of 48.5% Rosanky loamy fine sand, 41.9% Chaney loamy fine sand, 6.5% Jedd stony soils, and 3.1% Crockett fine sandy loam. Rosanky loamy fine sands consist of very deep, well drained, moderately slowly permeable soils formed in residuum weathered from weakly consolidated sandstone. Crockett sandy loam consists of fine to gravelly sandy, moderately well drained soils formed in residuum weathered from alkaline shale of Cretaceous age. The Jedd series consists of moderately deep, well drained, moderately slowly permeable soils on uplands that formed in stratified sandstone and shale. The Chaney series consists of moderately well drained, slowly permeable, deep soils over claystone bedrock or dense clay that formed in sandy and clayey residuum from claystone and sandstone.	Caldwell County, Texas USDA, Natural Resources Conservation Service Soil Survey, version 7, issued January 2010	
Geology/Hydrogeology			
Formation	Wilcox Group	Bureau of Economic Geology.	
Description	Geologically, the site is located the Wilcox Group Formation. The Wilcox Group Formation consists of mostly mudstone with secondary sandstone and lignite beds, ironstone concretions, as well as siltstones, conglomerates, and limestones, attains a maximum thickness of 1,800 feet, and is Tertiary in age.	The University of Texas at Austin, Geologic Atlas of Texas Denton Sheet, 1963 Revised 1991	
Primary Aquifer	Carrizo-Wilcox Aquifer	Groundwater Atlas of the U.S., Segment 4, Hydrologic Investigations Atlas 730-E, USGS, 1996	
Hydrogeologic Gradient:	Hydrogeologic gradient is primarily toward the west.		

## 3.0 FIELD WORK SUMMARY

## 3.1 Drilling and Well Construction

Eikon received information from Hazelett Drilling, Inc. regarding the drilling and construction of two wells - a pumping well (PW-1) and an observation well (OW-1). The well locations were selected by Hazelett Drilling, Inc. Coordinates for PW-1 are (Latitude/Longitude: 29.739819°, -97.542419°) and the coordinates for OW-1 are (Latitude/Longitude: 29.741469°, -97.542286°), distance between wells is 595 feet. The pumping well was drilled on April 5, 2023, to a depth of 460 feet. A 4-inch diameter blank casing was set 2 feet above the ground surface to 380 feet. A perforated casing was set from 380 to 460 feet. The OW-1 was drilled on April 6, 2023, to a depth of 440 feet and a 4-inch diameter casing was set from 2 feet above the ground surface to 380 feet. A perforated casing for



OW-1 was set from 380 feet to 440 feet. Copies of state well reports for PW-1 and OW-1 can be found in Appendix C.

#### 3.2 Pump Test

A pump test was performed at the site from May 18, 2023, to May 19, 2023. The pump test consisted of performing a constant rate pump test in PW-1. A submersible pump was placed in the well. Initial static water levels were obtained from the pumping well (PW-1) and monitoring well (OW-1) prior to starting the test. Water level drawdown data was recorded at select intervals from both the pumping well and the observation well utilizing an electronic datalogger. Water levels were obtained at select intervals in PW-1 and OW-1. The pumping well, PW-1, was pumped at an average rate of 30 gpm. After 24-hours of constant rate pumping, the pump was turned off. Water level monitoring in the well continued for 24 hours. Pump test data for the pumping and recovery phases of the test were recorded with electronic dataloggers in PW-1 and OW-1. The data from both of the wells were transferred from the dataloggers into a spreadsheet for data analysis and editing. The data for PW-1 and OW-1 are included in Appendix D. The results of the pump test indicated that OW-1 was impacted minimally by the pumping of (PW-1). The data indicated that (OW-1) experienced 0.98 feet of maximum drawdown during the pump test. (OW-1) is located approximately 595 feet from PW-1. The maximum measured drawdown in the pumping well (PW-1) was approximately 0.98 feet. Both wells were fully recovered within 24 hours after pumping ceased. The data from (PW-1) and (OW-1) were plotted and analyzed to evaluate the hydrodynamic characteristics of the aquifer in the vicinity of the wells.

#### 4.0 BOREHOLE LITHOLOGY

The pumping well (PW-1) and observation well (OW-1) were drilled and completed to a depth of 460 feet and 440 feet respectively. During drilling, lithology of the borehole for (PW-1) and (OW-1) was identified. The drilling report lithology for (OW-1) indicated from 0 to 3 feet is top soil, 3 to 40 feet is clay, 40 to 60 feet is clay with hard streaks, 60 to 140 feet is clay, 140 to 200 feet is sandy shale, 200 to 225 feet is sand with shale streaks, 225 to 250 feet is clay, 250 to 260 feet is sand, 260 to 275 feet is sandy clay, 275 to 360 feet is clay, 360 to 390 feet is sandy shale, 390 to 438 feet is sand with little shale, and 438 to 440 feet is clay, 40 to 60 feet is clay with hard streaks, 60 to 140 feet is clay, 140 to 200 feet is sandy shale, 200 to 225 feet is sand with shale streaks, 225 to 250 feet is clay, 250 to 260 feet is sandy shale, 200 to 225 feet is sand with shale streaks, 225 to 250 feet is clay, 250 to 260 feet is sand, 260 to 275 feet is sandy clay, 275 to 360 feet is clay, 360 to 390 feet is sandy shale, 390 to 438 feet is sand with little shale, and 438 to 440 feet is sandy shale. The State Well Reports for (OW-1) and (PW-1) are included in Appendix C.

#### 5.0 DATA ANALYSIS

Data obtained during the pump test from the pumping and the observation well were evaluated based upon engineering judgment. Water level data was obtained at select intervals for both PW-1 and



OW-1. Appendix D presents the data for PW-1 and OW-1. The pumping and recovery data from PW-1 and OW-1 were plotted on time versus drawdown charts as shown in Appendix A, Drawdown and Recovery, PW-1 and OW-1. The PW-1 data obtained during the pumping phase of the pump test was also plotted on a time versus drawdown semi-logarithmic scale to perform the Cooper-Jacob analysis, as shown on Appendix A. Pumping data received from the driller indicated drawdown began to increase five hours after the pump was turned off. According to the driller this irregularity was due to several other wells being pumped within a 500-foot radius of the observation well. Based on this information, pumping data was analyzed between when the pump was turned on and five hours after the pump was shut off to obtain reliable data. The analyses and results are discussed below.

#### 5.1 Aquifer Characteristics

The hydraulic characteristics of a well in a confined aquifer can be defined in terms of transmissivity (T) and storativity (S). These parameters are used to predict the response of the well and aquifer (locally) to various stresses (i.e., pumping wells). The transmissivity of the aquifer is the capacity of the aquifer to transmit water and is a function of the thickness of the aquifer and the porous media. Transmissivity is expressed in gallons per day per foot (gpd/ft). The storativity is a measure of the well's potential yield as the water level decreases. Storativity is generally expressed as a unitless figure. In order to predict the response of the aquifer to pumping of wells in the proposed subdivision T and S were evaluated. A discussion of the data analysis and the results are presented below.

#### 5.2 Transmissivity

The transmissivity (T) of the aquifer is its capacity to transmit water. In order to determine the transmissivity of the aquifer in the vicinity of the well the Theis equation or some variation thereof is used. In order to evaluate the T-value at the site the recorded drawdown levels were plotted against time on a semi-logarithmic scale and analyzed using the Cooper-Jacob analysis for the pumping phase. The results of the PW-1 data from the pumping portion of the study indicated a T-value of 416.5 ft²/day, as shown in Appendix A. The results are included in Appendix A.

Published data has shown a range of T-values in the Carrizo Wilcox Aquifer system to be between 0.1 ft²/day to 10,000 ft²/day. Due to the wide range of values from both the testing and the published data a T-value of 3,115 gpd/ft was used for modeling purposes, which is within the range of both the published data and the values derived from the analyses.

#### 5.3 Storativity

Industrial Storativity values are obtained from the observation well data from the pumping portion of the study. This data was used to estimate an S-value. Results of analysis using AQTESOLVTM software indicated an S-value of 2.01×10<sup>-3</sup>. S-values from published data on the Ellenberger Aquifer reflected a wide range of storativity values from 10<sup>-5</sup> to 10<sup>-3</sup> for most confined aquifers. The S-value determined from the actual test data, 2.01×10<sup>-3</sup>, was used for modeling purposes.



#### 5.4 Aquifer Recharge

Recharge to the Carrizo Wilcox Aquifer has been estimated between 0.5 to 5 inches per year. Recharge to the Carrizo Wilcox Aquifer in Caldwell County was estimated at 1.2 inches per year. Although the recharge does not necessarily infiltrate through the ground surface at the site, the average site area was used for recharge calculations. Based upon an average lot size of 3.10 acres, each lot could anticipate groundwater recharge at a rate of 0.06 gpm. If the average household utilizes 0.21 gpm and the recharge rate is 0.06 gpm, there would be a net withdrawal from the aquifer of 0.15 gpm. Therefore, the pumping scenarios, considering recharge would have a pumping rate of 0.15 gpm. Several scenarios were evaluated to assess the impact of the proposed subdivision on the aquifer.

#### 5.5 Radius of Influence

In order to simulate the effect of the proposed subdivision on the aquifer, the data obtained from the pump test were used to simulate proposed conditions. The T and S values obtained from the pumping test were input into an empirical formula to assess the radius of influence the wells in the subdivision would have under several scenarios. These scenarios consisted of pumping one well at a constant rate of 0.21 gpm (ignoring recharge) for 10 and 30 years continuously and at a constant rate of 0.15 gpm (considering recharge) for 10 and 30 years continuously. Other scenarios consisted of pumping one aggregate well, which would account for the total consumption in the subdivision at a constant rate of 3.0 gpm (ignoring recharge) for 10 and 30 years continuously and at a constant rate of 4.2 gpm (considering recharge) for 10 and 30 years continuously.

The empirical formula used to assess the impact of the wells on the surrounding aquifer(radius of influence) consists of the following:

#### s = (264Q/T)log(0.3Tt/r2S), where

s = drawdown (feet),

Q = discharge or pumping rate (gpm),

T = transmissivity (gpd/ft),

t = time since pumping began (days),

r = distance from pumping well (feet),

S = storativity (no units)

- The above equation contains the following assumptions and limitations:
- The aquifer is non-leaky, fully confined, and extends laterally to infinity,
- The aquifer is homogeneous and isotropic,
- There is no recharge to the aquifer.

The following parameters were input into the equation:

The T- value of 3,115 gpd/ft based upon the results of the pumping test and available



data and S-value of 2.01×10<sup>-3</sup>;

- The single pumping well was pumped at rates of 0.21 gpm (w/o recharge) and 0.15 gpm (with recharge);
- The aggregate pumping well (the demand of all wells in one well) is 4.2 gpm (w/o recharge) and 3.0 gpm (w/ recharge);
- The groundwater gradient is zero, as there was no data available to assume a gradient.
- Aquifer saturated thickness is 90 feet (based upon State Well Logs).

The results of the analysis are shown in Appendix B. The results of the analysis show that the maximum drawdown would occur under the scenario of the aggregate well pumping 4.2 gpm (no recharge) for thirty years. The maximum drawdown would occur at the well location and the drawdown was estimated to be approximately 3.45 feet. This is a conservative scenario since it is not likely that any of the wells will be pumped continuously for ten or thirty years, let alone all of the wells. Under this scenario the well would cause less than three and a half feet of drawdown from the well.

#### 6.0 WATER QUALITY ANALYSIS

Samples were obtained from Environmental Laboratory Services for water quality analysis. Groundwater samples from Environmental Laboratory Services were submitted to the Environmental Laboratory Services for bacterial analysis and chemical analysis for various parameters. The complete laboratory reports are included in Appendix E. The results indicated that the water analyzed by Environmental Laboratory Services is suitable for drinking water.

#### 7.0 FINDINGS AND CONCLUSIONS

The results of the groundwater availability study estimate that there is sufficient groundwater available in the aquifer tested beneath the proposed subdivision to support the development at full build-out (eight single family residential lots). Rainwater harvesting is strongly encouraged due to the limited groundwater supplies in the Carrizo Wilcox Aquifer area. Low flow water fixtures should be used, and xeriscaping is encouraged. Water conservation is strongly encouraged. The results of this analysis indicate that under the scenario of one aggregate well (pumping for the entire subdivision demand) pumping continuously at a rate of 4.2 gpm for 30 years with no recharge would yield a drawdown of approximately 3.45 feet at the wellhead. Since it is not realistic to assume that there will be continuous pumping and no recharge (particularly for thirty years), it is realistically estimated that the maximum drawdown for the 30-year continuous pumping period is projected to be much less. The results of the water quality testing indicate that the water is suitable for drinking water. Owners should have their wells tested for bacteria periodically. Although not specifically tested for in this case and there are no established regulatory limits for hardness case, hardness is a common occurrence in groundwater in this area. Water may be treated for hardness with a water softener. The water is a suitable potable water source based upon the parameters tested.



#### 8.0 DECLARATION

I, Kevin Ware, declare that, to the best of my professional knowledge and belief, I meet the definition of Environmental Professional as defined in Section 312.10 of 40 CFR Part 312.

I have the specific qualifications based on education, training, and experience to conduct a water availability study at the subject property. I have developed and performed the all appropriate inquiries in conformance with the standards and practices set forth.

# Signature of Professional Engineer

\_\_\_\_\_

7/17/2023

Kevin Ware, P.E.

Date

Principal

TPBE Firm No. 12759

#### 9.0 REFERENCES

- Bruun, Bech, Jackson, Kathleen, Lake, Peter, and Walker, Jeff. (2016). Texas Aquifer Study, Groundwater Quantity, Quality, Flow, and Contributions to Surface Water.
- Scanlon, Bridget & Dutton, Alan. (2000). Groundwater Recharge in Texas.



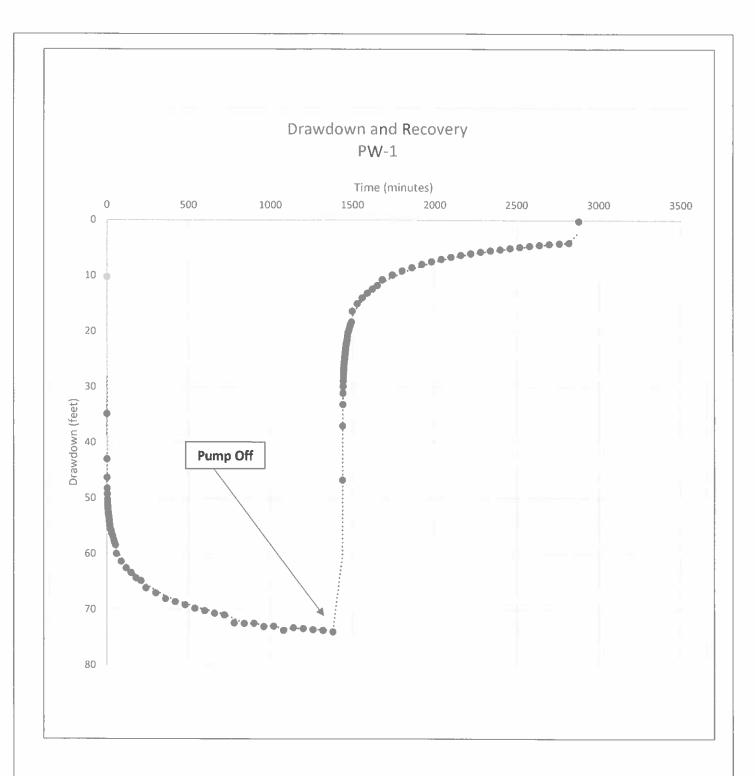


Figure 1

Drawdown and Recovery - PW-1
Tenney Creek Ranch Development
Southeast Corner of Hall Road and County Road 141
Luling, Caldwell County, Texas 78648



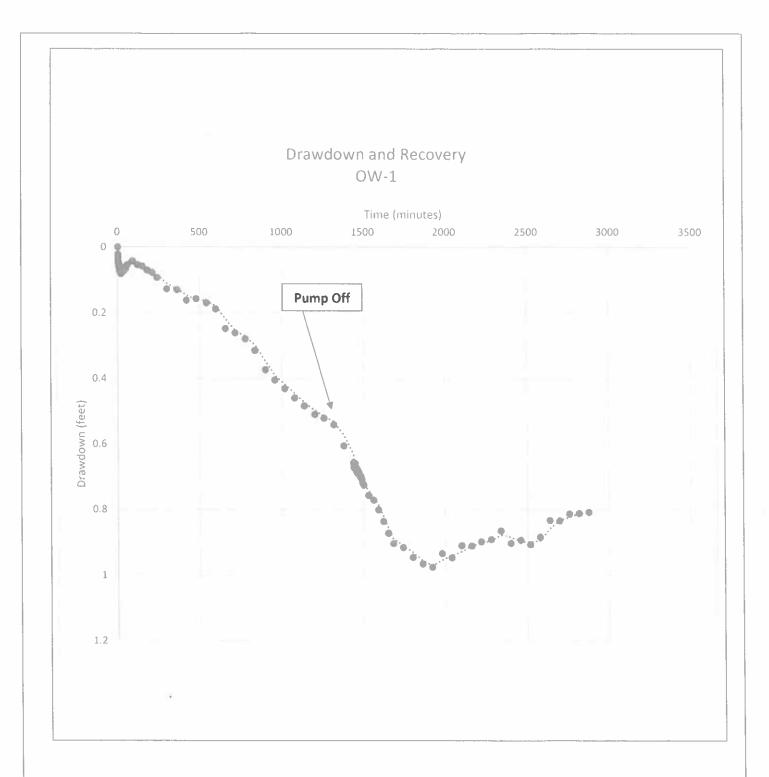


Figure 2

Drawdown and Recovery - OW-1
Tenney Creek Ranch Development
Southeast Corner of Hall Road and County Road 141
Luling, Caldwell County, Texas 78648



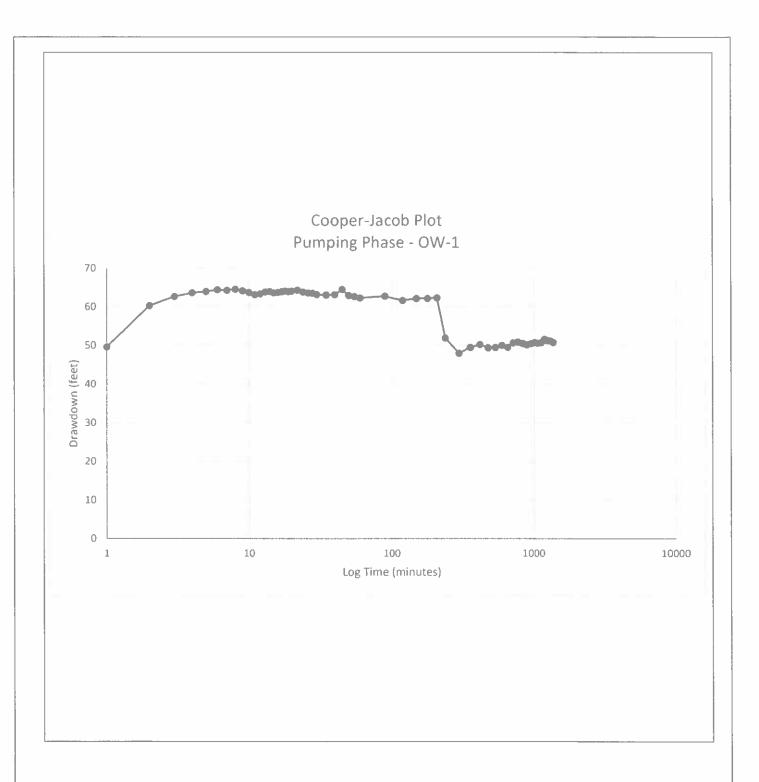


Figure 3

Cooper-Jacob Plot, OW-1
Tenney Creek Ranch Development
Southeast Corner of Hall Road and County Road 141
Luling, Caldwell County, Texas 78648



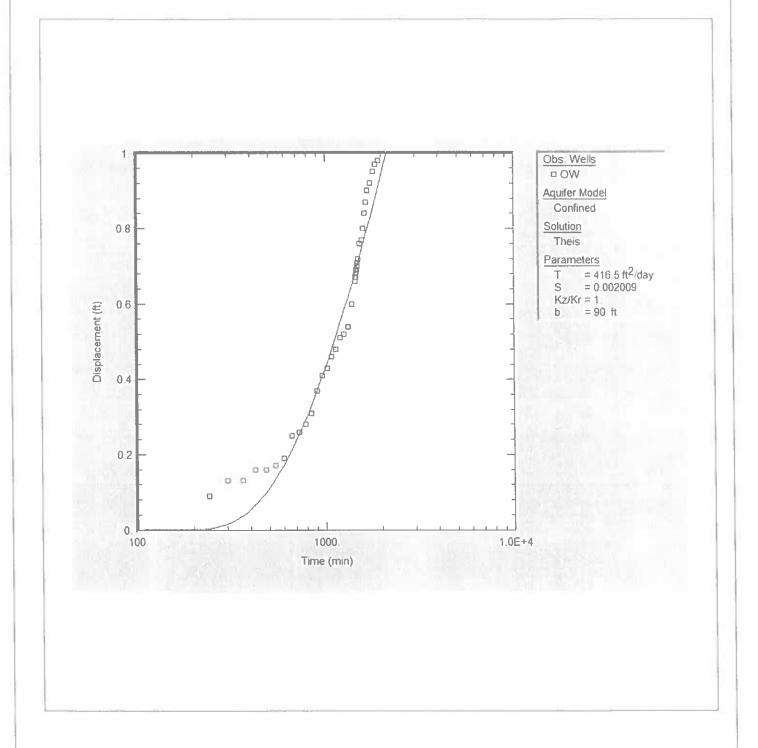


Figure 4

AQTESOLV™ Observation Well – OW-1 Results
Tenney Creek Ranch Development
Southeast Corner of Hail Road and County Road 141
Luling, Caldwell County, Texas 78648



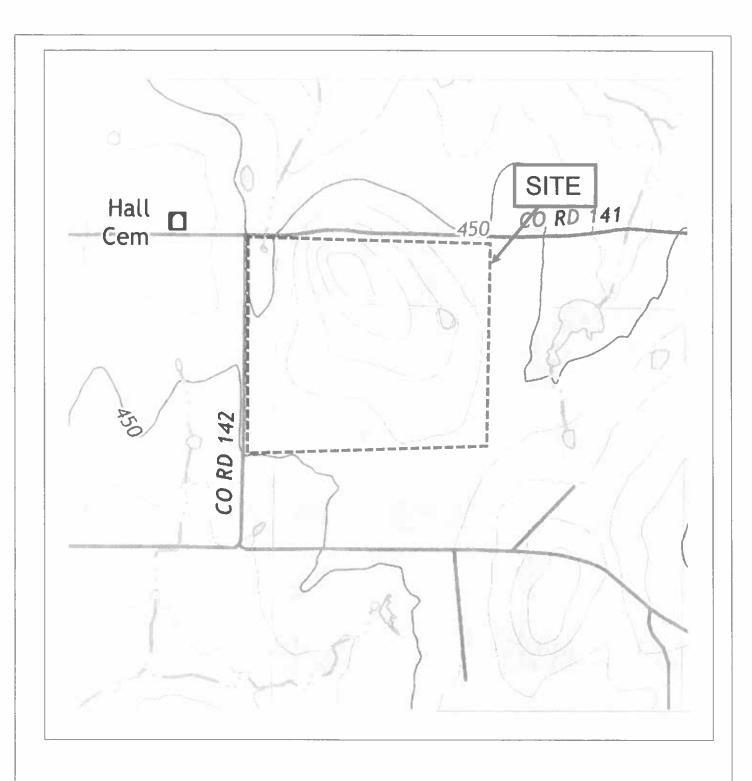




Exhibit 1 - Topographic Map
Tenney Creek Ranch Development
Southeast Corner of Hall Road and County Road 141
Luling, Caldwell County, Texas 78648







Exhibit 2 - Geologic Map
Tenney Creek Ranch Development
Southeast Corner of Hall Road and County Road 141
Luling, Caldwell County, Texas 78648



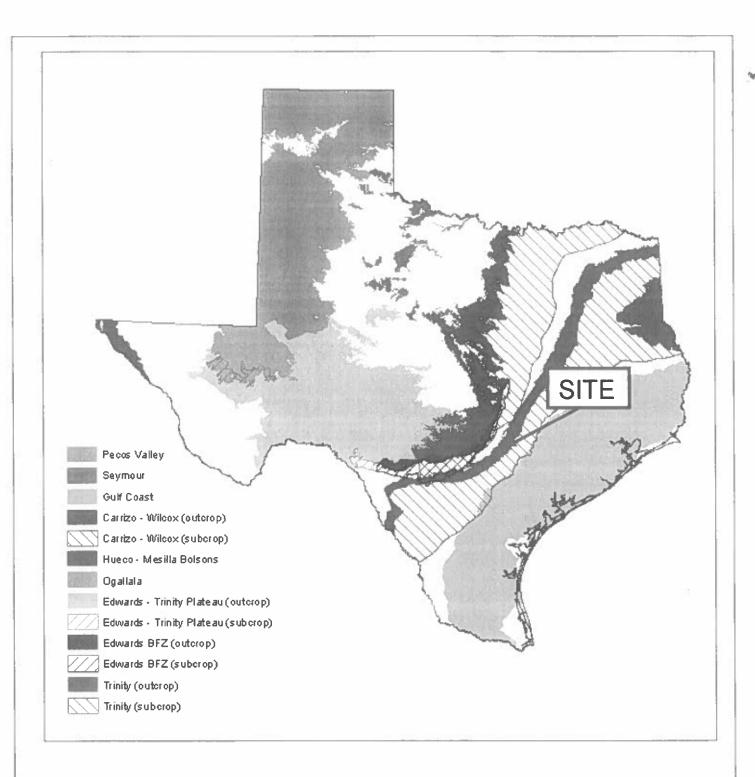




Exhibit 3 - Hydrogeologic Map
Tenney Creek Ranch Development
Southeast Corner of Hall Road and County Road 141
Luling, Caldwell County, Texas 78648





March 22, 2023

Austin Crabill

Service of Availability

Re: Property ID # 23329 : TBD Hall Road , Luling, TX 78648

To Whom It May Concern:

We have determined that the location of your inquiry in Caldwell County is in the certificated service territory of Bluebonnet Electric Cooperative. Inc. and we are therefore willing to provide electric service. Bluebonnet's promise to provide service is contingent upon the applicant fulfilling all the requirements of our Tariff including our Line Extension Policy.

If you have any questions regarding this request, please contact a new service coordinator at 800-842-7708, option 3 or email <a href="mailto:newservice@bluebonnet.coop">newservice@bluebonnet.coop</a>.

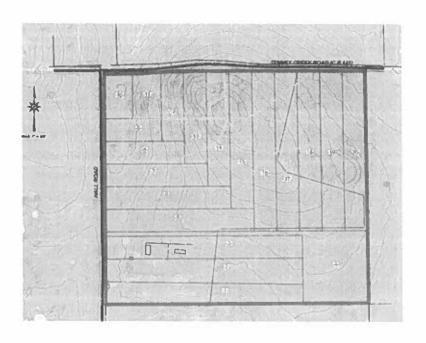
Sincerely,

Jennifer Martin

Manager, Member Services



Civil and Environmental Engineering
500 Moseley Road
Crossroads, Texas 76277
TBPE Firm # F-12214
(940) 387-0805



ENGINEERING SUMMARY REPORT PRELIMINARY DRAINAGE REPORT TENNEY CREEK RANCH CALDWELL COUNTY, TEXAS PRELIMINARY SUBDIVISION PLAT

230032



Tenney Creek Ranch Drainage Analysis

#### INTRODUCTION

This Engineering Summary Report (ESR) accompanies the Preliminary Plat for the proposed Tenney Creek Ranch. This ESR was prepared in accordance with the Caldwell County Subdivision Ordinances. The proposed subdivision consists of approximately 61.06 acres, according to the plat prepared by JDS Surveying Inc. The site is located along south of CR 141, Tenney Creek Road and east of CR 179, Hall Road in Caldwell County, Texas. The site is not located within the city limits or extraterritorial jurisdiction (ETJ) of any municipality.

The site consists of approximately 61.06 acres and is mostly undeveloped. There are existing ponds on the northwest corner and east property line of the property. At the southwest corner of the property there is an existing tin barn, manufactured home and utilities for the structures such as septic and a water well. Out of the 61.06 acres, 0.343 acres is being dedicated to Caldwell County for public right-of-way. The proposed subdivision consists of 20 lots and with no detention pond areas. The proposed lot lines are shown on the plat.

#### SITE CHARACTERISTICS

The overall site is located on a hill where the high point is at the northwest corner of the property. It has the high point of Tenney Creek Road on the middle of the north property line and the high point of CR 179 towards the south side of the east property line. The site mostly flows east and south, except for the area flowing to the existing pond at the northwest corner of the property. The existing ponds both onsite and offsite reflects how the existing site drains. The existing site is divided into 4 drainage areas displayed in the Drainage Area Map in the Appendix. There is no offsite drainage going into the site, just onsite.

With the layout of the proposed lots and the existing drainage patterns, there will be lot to lot drainage, specifically between the vertical lots to the horizontal lots and the vertical lots where it drains from west to east.

#### UTILITIES

The proposed development will consist of creating 20 single family residential lots with the size of the lots ranging from 1-5 acres. All lots meet the minimum required lot size for private on-site sewage facilities (OSSFs) and will be serviced as such. Lots 8-12 does not meet the requirement for the use of public water supply, which is 2-acres, but the remaining lots do meet the requirements to use it. There is a water line that is

Tenney Creek Ranch Drainage Analysis

located north and west of the property from Aqua Water Supply Company that has the possibility of being able to service the proposed lots, an investigation to the company will be needed. All lots have adequate roadway frontage for residential driveways and meet the required driveway separation distances per Caldwell County.

#### ROADWAYS AND DRAINAGE

The site fronts Tenney Creek Rd and Hall Rd. There are no internal roadways proposed for the subdivision. All private residential driveways will connect to the roads the lots are fronting. Drainage in the subdivision will go along existing conditions.

A preliminary existing drainage analysis was calculated for the proposed subdivision and is included in this submittal shows the site topography as well as the drainage basin areas.

According to FEMA Flood Insurance Rate Map Community Panel No. 48055C0400F, effective date December 30, 2020, the property is not shown to be in a floodplain area.

#### **METHODOLOGY**

The site was analyzed by hand on a plotted 24" x 36" sheet using LiDAR data from the Texas Natural Resources Information System (TNRIS). The site was divided into 4 drainage basins as shown in the map in the Appendix. The site is comprised of onsite and offsite drainage areas using a consistent curve number from the Caldwell County Development Ordinances. The preliminary drainage analysis was completed in accordance with the Caldwell County Development Ordinances.

#### DRAINAGE AREAS

The existing drainage areas are split into 4 different areas labelled DA-1, DA-2, DA-3, and DA-4. The first area drains to the northeast corner of the lot where there is an existing pond. That area flows south to north and east to west to get to that corner. DA-2 flows south to a offsite point at the intersection of Hall Rd and Harwood Rd. DA-3 flows east to a pond that is offsite at the property east of the site. DA-4 flows northeast to Tenney Creek Rd. The total time of concentration for the four drainage areas were calculated, see results as follows:

Tenney Creek Ranch Drainage Analysis

			EXISTI	NG TIME	OF CON	CENTRATION	CALCULATIO	NS		
	SHEET FLOW					SHALL	OW CONCEN	ITRATED F	LOW	
Area	Sheet Flow Length		Land Slope		t <sub>sheet</sub>	Shallow Flow	Shallow Flow	Shallow Flow Velocity	tshallow	Computed t <sub>c</sub>
Designation		P <sub>2</sub> (in)	(ft/ft)	n	(min)	Length (ft)	Slope (ft/ft)	(ft/sec)	(min)	(min)
Maria Maria Caro	to addition		TEN	<b>NEY CRI</b>	EEK RAN	ICH - EXISTING	CONDITIONS	ISHT SHE		200
DA-1	100	4.13	0.0500	0.15	5.98	1517.50	0.0329	2.93	8.64	14.62
DA-2	100	4.13	0.0500	0.15	5.98	2310.47	0.0238	2.49	15.47	21.45
DA-3	100	4.13	0.0259	0.15	7.78	1774.03	0.0239	2.49	11.86	19.63
DA-4	100	4.13	0.0446	0:15	6.26	1407.49	0.0320	2.89	8.13	14.39

Exhibit A

(Please see Drainage Area Map for details)

#### RATIONAL METHOD

Existing and proposed runoff values were calculated using the Rational Method, where Q (cfs) = CIA. The rainfall data was taken from Atlas 14 rainfall data for Caldwell County at Latitude 29.7406 degrees and Longitude -97.5398 degrees. The (C) coefficient values were obtained from the Caldwell County Development Ordinances. The project area in the predevelopment state is considered agricultural or open areas having a coefficient value of 0.30, for the 2, 5, 10, 25, 50, and 100-year return period storms, respectively. The run-off calculations are for the 2-year, 5-year, 10-year, 25-year, 50-year and 100-year storm events are as follows:

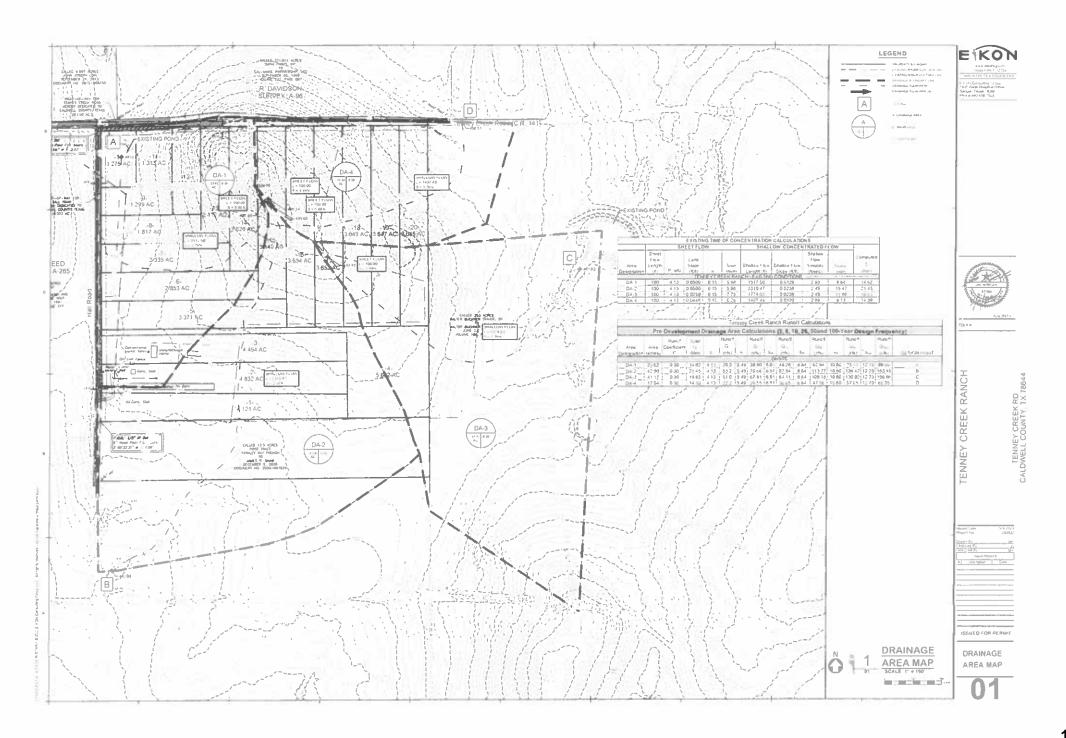
		·			Te	nney	Creek	Ran	ch Run	off Cal	culation	ns				
	Pre	Develop	ment [	raina	ge Are	a Ca	alculat	lons	(2, 5, 1	0, 25,	50and	100-Y	ear De	sign	Freque	ency)
		Runoff	Total		Runoff		Runoff		Runoff		Runoff		Runoff		Runoff	
Area	Area	Coefficient			Q <sub>2</sub>		Q <sub>5</sub>		Q10		Q <sub>25</sub>		Q <sub>50</sub>		Q <sub>100</sub>	
Designation	(acres)	С	(Min)	12	(cfs)	l <sub>5</sub>	(cfs)	1,0	(cfs)	25	(cfs)	I <sub>50</sub>	(cfs)	I <sub>100</sub>	(cfs)	DESIGN POINT
11 -45 5		W/ Bull Like	Sept 3	(92)	1000			Ol	NSITE	025	SU 1985	W - 8	-172		A wante	e_nidaly.
DA-1	23.62	0.30	14.62	4.13	29.3	5.49	38.90	6.81	48.26	8.84	62.64	10.60	75.11	12.70	89.99	Α
DA-2	42.90	0.30	21.45	4.13	53.2	5.49	70.66	6.81	87.64	8.84	113.77	10.60	136.42	12.70	163.45	В
DA-3	41.17	0.30	19.63	4.13	51.0	5.49	67.81	6.81	84.11	8.84	109.18	10.60	130.92	12.70	156.86	С
DA-4	17.94	0.30	14.39	4.13	22.2	5.49	29.55	6.81	36.65	8.84	47.58	10.60	57.05	12.70	68.35	D

Exhibit B

(Please see Drainage Area Map for details)

#### CONCLUSION

The existing site exists on a hill and the contours of the site shows that the site drains towards existing ponds that are both on and off the site. Based on the calculations provided, developing the lots to single family residents should not affect the overall drainage to the site. Furthermore, the development would not require detention due to the drainage not affecting the existing conditions. The lots will all be able to have OSSF but four lots cannot have public water supply. The four lots will either need to be layout again to meet the 2-acre requirement or the client can use to do an investigation with Aqua WSC and try to get water to the sites from them.



2023-001807 WD Fee: 34.00 03/30/2023 10:17:01 AM Total Pages: 4 Teresa Rodriguez, County Clerk - Caldwell County, TX

15/ITalmp/20474ce-Bud

NOTICE OF CONFIDENTIALITY RIGHTS: IF YOU ARE A NATURAL PERSON, YOU MAY REMOVE OR STRIKE ANY OR ALL OF THE FOLLOWING INFORMATION FROM ANY INSTRUMENT THAT TRANSFER AN INTEREST IN REAL PROPERTY BEFORE IT IS FILED FOR RECORD IN THE PUBLIC RECORDS: YOUR SOCIAL SECURITY NUMBER OR YOUR DRIVER'S LICENSE NUMBER.

#### WARRANTY DEED WITH THIRD PARTY VENDOR'S LIEN

DATE:

March

*9*4 , 2023

**GRANTOR:** 

JESUS ESCOTO

GRANTEE:

AMPLIFY RANCH INVESTMENTS, LTD Address: P.O. Box 1249 San Marcos, TX 78666

CONSIDERATION: TEN AND NO/100 DOLLARS (\$10.00), and other good and valuable consideration, including a Note of the same date in the principal amount of EIGHT HUNDRED TWENTY FIVE THOUSAND and No/100 Dollars (\$825,000.00) (the "note") and is executed by Grantee, payable to the order of FIRST LOCKHART NATIONAL BANK, (the "Lender"). The Note is secured by a first and superior Vendor's Lien and the Superior Title herein retained in favor of Grantor and assigned and conveyed without recourse to Lender in this Deed and by a Deed of Trust of even date from Grantees to Mark W. Sheffield, as Trustee, reference to said Promissory Note and Deed of Trust being hereby made for all purposes. Grantor has GRANTED, SOLD AND CONVEYED, and by these presents does GRANT, SELL AND CONVEY, unto Grantee the following described Real Property, to wit:

PROPERTY OWNED BY GRANTOR (including any improvements):

BEING A 61.414-ACRE TRACT LYING IN THE WILLIAM J. SNEED SURVEY, ABSTRACT NUMBER 265, CALDWELL COUNTY, TEXAS, AND BEING THAT SAME PROPERTY DESCRIBED IN A GENERAL WARRANTY DEED TO JESUS ESCOTO AND JANICE JOHNSTONE ESCOTO RECORDED IN VOLUME 488, PAGE 62, OFFICIAL PUBLIC RECORDS OF CALDWELL COUNTY, TEXAS, SAID 61.414 ACRES BEING MORE PARTICULARLY DESCRIBED AS FOLLOWS:

COMMENCING from a 6" wood post found at the intersection of the existing north right-of-way of Hardwood Road and the existing east right-of-way of Hall Road, at the apparent southwest corner of the Flenoy French 12.5-acre tract recorded in Volume 263, Page 444, Deed Records of Caldwell County, Texas (DR);

THENCE North 00°41'57" East, 927.65 feet to a 6" cedar post found for the southwest corner of this 61.414-acre tract, on the existing east right-of-way of Hall Road, at the northwest corner of the James R. Shaw 12.5-acre tract recorded

in Document Number 2020-007029, Official Public Records of Caldwell County, Texas (OPR), and the POINT OF BEGINNING;

THENCE North 00°17'25" West 1545.99 feet with the existing east right-of-way of Hall Road at a distance of 1523.99 feet pass a 6" cedar post on line and continuing for a total distance of 1545.99 feet to a mag nail set for the northwest corner of this 61.414-acre tract, at the intersection of the existing east right-of-way of Hall Road and the existing south right-of-way of Tenney Creek Road;

THENCE North 89°48'43" East 1728.79 feet with the existing south right-of-way of Tenney Creek Road to a 6" Cedar Post found for the northeast corner of this 61.414-acre tract, on the existing south right-of-way of Tenney Creek Road, at the northwest corner of the Walter Buckner Staudt, Jr. 253-acre tract recorded in Volume 168, Page 587, OPR;

THENCE South 00°44'13" East 1538.03 feet with the west boundary of said Staudt, Jr. 253 acres to a 1/2" iron rod set with cap stamped "RPLS" for the southeast corner of this 61.414-acre tract, on the west boundary of said Staudt, Jr. 253 acres, at the northeast corner of said Shaw 12.5 acres;

THENCE South 89°32'52" West with the north boundary of said Shaw 12.5 acres at a distance of 1.32 feet pass a 6" cedar post on line and continuing for a total distance of 1740.92 feet to the POINT OF BEGINNING and containing 61.414 acres of land, more or less.

Together with all improvements thereon, if any, and all rights, privileges, tenements, hereditaments, rights of way, easements, appendages and appurtenances, in anyway appertaining thereto, and all right, title and interest of Grantor in and to any streets, ways, alleys, strips or gores of land adjoining the above described property or any part thereof (hereinafter referred to as the "Property").

**RESERVATIONS FROM CONVEYANCE:** The first and superior vendor's lien and superior title to secure payment of the Note.

#### **EXCEPTIONS TO CONVEYANCE AND WARRANTY:**

Liens described herein as part of the Consideration and any other liens described in this deed as being either assumed or to which title is taken subject to; validly existing easements, rights of way which are recorded and of record; and taxes for the current year and subsequent years, which Grantee assumes and agrees to pay and subsequent assessments for the current year and prior years due to change in land usage, ownership, or both, the payment of which Grantee assumes.

Grantor, for the consideration and subject to the Reservations from Conveyance and Exceptions to Conveyance and Warranty, grants, sells, and conveys to Grantee the property, together with all and singular the rights and appurtenances thereto in any wise belonging, to have and hold it to Grantee, Grantee's heirs, executors, administrators, successors, or assigns forever. Grantor hereby binds Grantor and Grantor's heirs, executors, administrators, and successors to warrant and forever defend all and singular the property to Grantee and Grantee's heirs, executors, administrators, successors and assigns, against every person whomsoever lawfully claiming or to claim the same or any part thereof, except as to the Reservations from Conveyance and Exceptions to Conveyance and Warranty.

The Lender, at Grantees request, has paid in cash to Grantor the portion of the purchase price of the Property that is evidenced by the Note. The First and Superior Vendor's Lien against and superior title to the Property are retained for the benefit of the Lender, and are transferred to the Lender without recourse against Grantor.

When this Deed is executed by one person, or when the Grantee is one person, the instrument shall read as though pertinent verbs and pronouns were changed to correspond, and when executed by or to a corporation the words "heirs, executors, administrators" or "heirs and assigns" shall be construed to mean "Successors and Assigns".

Dated as first written above.

JESUS ESCOTO

THE STATE OF \_\_\_

This instrument was acknowledged before me on Mach, 2023 by JESUS ESCOTO

Notary Public, State of

MARCHELLE FARRELL
My Notary ID # 129792615
Expires April 22, 2026

#### FILED AND RECORDED

Instrument Number: 2023-001807 WARRANTY DEED

Filing and Recording Date: 03/30/2023 10:17:01 AM Pages: 4 Recording Fee: \$34.00 I hereby certify that this instrument was FILED on the date and time stamped hereon and RECORDED in the OFFICIAL PUBLIC RECORDS of Caldwell County, Texas.



Jurisa Rodriquez

Teresa Rodriguez, County Clerk Caldwell County, Texas

ANY PROVISION CONTAINED IN ANY DOCUMENT WHICH RESTRICTS THE SALE, RENTAL, OR USE OF THE REAL PROPERTY DESCRIBED THEREIN BECAUSE OF RACE OR COLOR IS INVALID UNDER FEDERAL LAW AND IS UNENFORCEABLE.

DO NOT REMOVE. THIS PAGE IS PART OF THE OFFICIAL PUBLIC RECORD.

Through Tax Year 2022

TAX CERTIFICATE

Certificate # 7170

Issued By:

Caldwell County Appraisal District

211 Bufkin Ln. P.O. Box 900 Lockhart, TX 78644

**Property Information** Property ID: 23329 Geo ID: 0500265-015-000-00

Legal Acres: 61.4800

Legal Desc: A265 SNEED, WILLIAM J., ACRES 61,48 Situs 269 HALL RD LULING, TX 78648

DBA:

Exemptions: HS, OV65

Owner ID: 239033 100.00% AMPLIFY RANCH INVESTMENTS LTD PO BOX 1249 SAN MARCOS, TX 78667-1249

For Entities Value Information Caldwell County Improvement HS: n Farm to Market Road Improvement NHS: 11.330 FLORES FELICIANO ESTATE Land HS: 26,100 Luling ISD Land NHS: Plum Creek Conservation District 0 **Productivity Market:** 489,870 Plum Creek Underground Water Productivity Use: 6,350 Assessed Value 41,444 Property is receiving Ag Use

**Current/Delinquent Taxes** 

This is to certify that, after a careful check of the tax records of this office, the following delinquent taxes, penalties, interest and any known costs and expenses as provided by Tax Code §33.48, are due on the described property for the following taxing unit(s):

Year Entity	Taxable	Tax Due	Disc./P&I	Attorney Fee	Total Due
Totals:		0.00	0.00	0.00	0.00

Effective Date: 06/21/2023 Total Due if paid by: 06/30/2023



Tax Certificate Issued for: Plum Creek Underground Water Plum Creek Conservation District Luling ISD	Taxes Paid in 2022 6.59 6.42	POSSIBLE ROLLBACK
	279.99	
Farm to Market Road	0.03	
Caldwell County	192.41	

If applicable, the above-described property has/is receiving special appraisal based on its use, and additional rollback taxes may become due based on the provisions of the special appraisal (Comptroller Rule 9.3040) or property omitted from the appraisal roll as described under Tax Code Section 25.21 is not included in this certificate [Tax Code Section 31.08(b)].

Pursuant to Tax Code Section 31.08, if a person transfers property accompanied by a tax certificate that erroneously indicates that no delinquent taxes, penalties or interest are due a taxing unit on the property or that fails to include property because of its omission from an appraisal roll, the unit's tax lien on the property is extinguished and the purchaser of the property is absolved of liability to the unit for delinquent taxes, penalties or interest on the property or for taxes based on omitted property. The person who was liable for the tax for the year the tax was imposed or the property was omitted remains personally liable for the tax and for any penalties or interest.

A tax certificate issued through fraud or collusion is void.

This certificate does not clear abuse of granted exemptions as defined in Section 11.43 Paragraph(1) of the Texas Property Tax Code.

May Be Subject to Court Costs if Suit is Pending

Date of Issue: Requested By: Fee Amount: Reference #:

06/21/2023 **CRABILL AUSTIN** 10.00

Signature of Authorized Officer of Collecting Office

Page 1

0.00

#### **Caldwell County Agenda Item**

**AGENDA DATE:** January 23, 2024

**Type of Agenda Item:** Subdivision

**Subject:** To approve the Final Plat for Spanish Oaks consisting of 11

residential lots on approximately 20.03 acres located on Old

Colony Line Road and Spanish Oaks Road.

**Costs:** \$0.00

**Agenda Speakers:** Commissioner Horne/Kasi Miles

**Backup Materials:** Attached

**Total # of Pages:** 15



Firm Registration No. F-3524

January 10, 2024

Kasi Miles, Director of Sanitation Caldwell County 1700 FM 2720 Lockhart, TX 78644

RE:

SPANISH OAKS SUBDIVISION: FINAL PLAT

**CALDWELL COUNTY** 

**SUBJECT:** 

RECOMMENDATION FOR APPROVAL

Dear Mrs. Miles:

Cuatro Consultants, Ltd., reviewed the subject Project for compliance with Caldwell County's subdivision development ordinance and recommends approval of the Spanish Oaks Subdivision Final Plat.

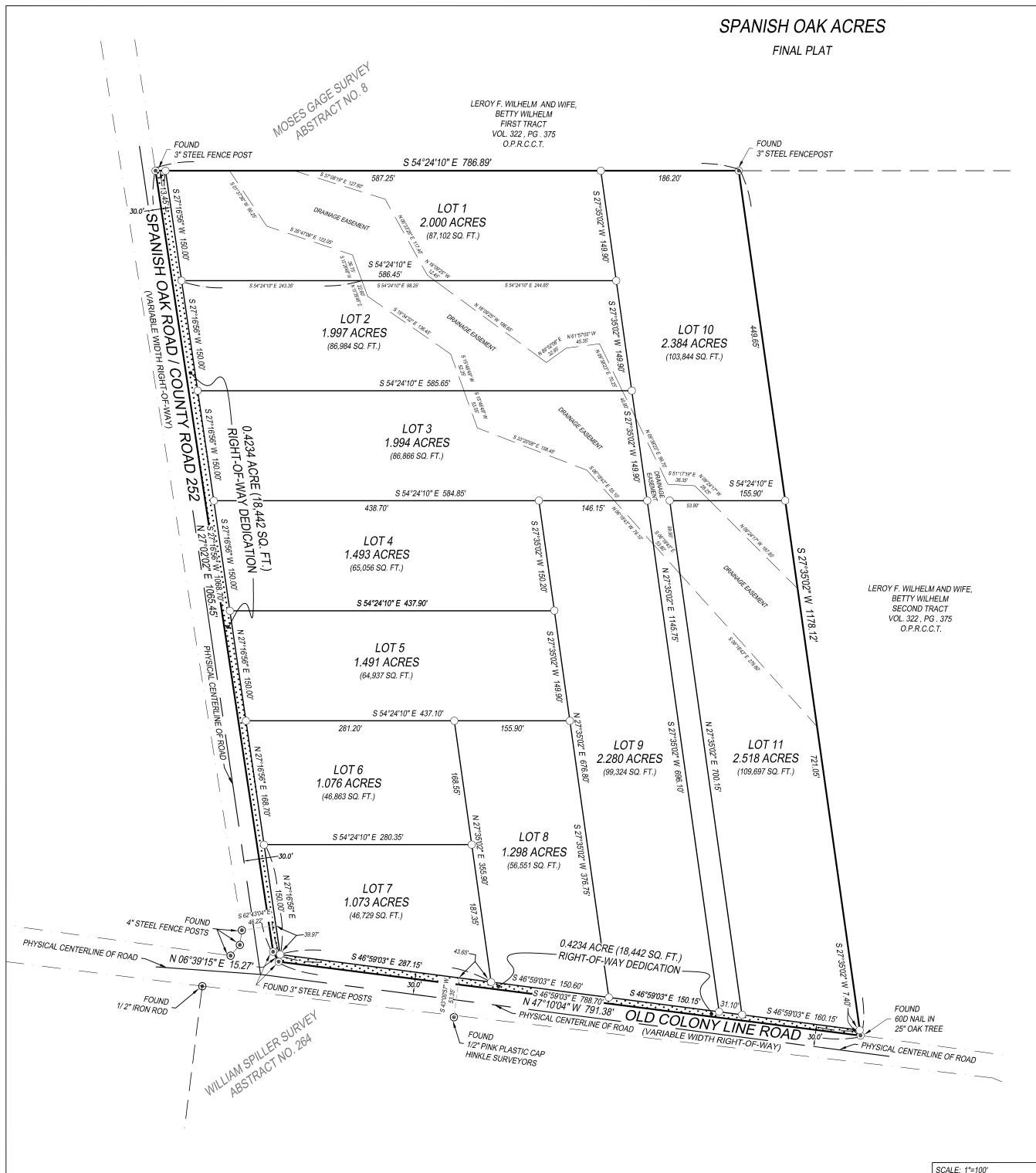
Please advise if you have any questions concerning this matter.

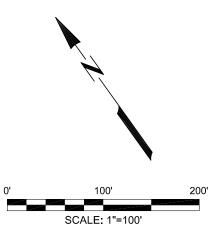
Sincerely,

Chris Elizondo, E.I.T., S.I.T.

Project Manager

Phone: 512-312-5040





- 1. THIS SURVEY WAS PERFORMED APRIL 14, 2023.
- 2. THE PURPOSE OF THIS SURVEY IS TO DEPICT BOUNDARY EVIDENCE AND EXISTING CONDITIONS FOUND AT THE TIME OF THIS SURVEY.
- 3. THIS SURVEY IS BASED ON GPS OBSERVATIONS AND PROJECTED TO TEXAS STATE PLANE COORDINATES, SOUTH CENTRAL ZONE, NORTH AMERICAN DATUM, 1983 (NAD83) (US SURVEY FEET), GROUND. THE COMBINED FACTOR USED TO OBTAIN GRID DISTANCES IS 0.999879165
- 4. THIS SURVEY DOES NOT CONSTITUTE A TITLE SEARCH BY ACKLAM, INC. FOR ALL INFORMATION REGARDING EASEMENTS, RIGHTS OF WAY, OR TITLE OF RECORD, ACKLAM INC, RELIED ON TITLE COMMITMENT POLICY NUMBER 2309820-LKH, PREPARED BY TITLE RESOURCES GUARANTY COMPANY, DATED APRIL 5, 2023.
- 5. LOCATIONS OF UTILITIES AND FOREIGN PIPELINES WERE DETERMINED FROM VISIBLE SURFACE EVIDENCE. THESE LOCATIONS IF SHOWN MAY NOT BE ACCURATE OR COMPLETE. OTHER UTILITIES MAY EXIST AND ARE TO BE FIELD LOCATED BY OTHERS PRIOR TO EXCAVATION. ACKLAM, INC. IS NOT RESPONSIBLE FOR THE EXACT LOCATION OF SUBSURFACE UTILITIES, NOR FOR ANY DAMAGES BY CONSTRUCTION OR EXCAVATION ON OR NEAR SAID UTILITIES.
- 6. ALL REFERENCES MADE HEREON TO VOLUME & PAGE, DESCRIPTION NUMBERS, PLATS, OR MAPS ARE PUBLIC DOCUMENTS FILED FOR RECORD IN CALDWELL COUNTY, TEXAS.
- 7. THIS SURVEY IS LOCATED IN ZONE X; AREAS DETERMINED TO BE OF MINIMAL FLOOD HAZARD, PER FEMA MAP NUMBER 48055C0150E, EFFECTIVE DATE JUNE 19, 2012.
- 8. THIS SUBDIVISION IS SERVICED BY TRI-COMMUNITY V.F.D. FIRE & RESCUE.
- 9. IN ORDER TO PROMOTE SAFE USE OF ROADWAYS AND PRESERVE THE CONDITIONS OF PUBLIC ROADWAYS, NO DRIVEWAY CONSTRUCTED ON ANY LOT WITHIN THIS SUBDIVISION SHALL BE PERMITTED ACCESS ONTO A PUBLICLY DEDICATED COUNTY ROADWAY UNLESS A DRIVEWAY PERMIT HAS BEEN ISSUED BY THE APPROPRIATE COUNTY ROAD AND BRIDGE DEPARTMENT.
- 10. NO LOTS ARE TO BE OCCUPIED UNTIL OSSF PERMIT AND ELECTRICITY AND ROADS HAVE BEEN PROVIDED AND CONSTRUCTION IS COMPLETED AND APPROVED BY CALDWELL COUNTY SANITATION DEPARTMENT.
- 11. UTILITIES PROVIDED BY:
  - a. ELECTRICITY: BLUEBONNET ELECTRIC COOP., INC.
  - b. WATER: WELL
  - c. WASTEWATER: ON-SITE SEPTIC SYSTEMS
- 12. RECORD OWNERS OF LAND: SPANISH OAK ACRES, LLC.
- 13. PLAT PREPARED BY: ACKLAM, INC., 11713 SHOREVIEW OVERLOOK, AUSTIN, TX 78732 737-255-9446
- 14. DATE OF PREPARATION: AUGUST 2023
- 15. SURVEYOR: THOMAS CARGILL, RPLS 5835, 11713 SHOREVIEW OVERLOOK, AUSTIN, TX 78732 737-255-9446
- 16. ANY FUTURE DEVELOPMENT OF BLOCK 1 WILL BE SUBJECT TO CALDWELL COUNTY'S DEVELOPMENT ORDINANCE IN EFFECT AT THE TIME OF DEVELOPMENT.

## LEGEND

•	PROPERTY CORNER FOUND AS NOTED	SITE BOUNDARY
0	SET 1/2" IRON ROD WITH CAP STAMPED	 ADJOINER PARCEL LINE
	"ACKLAM INC."	 RIGHT OF WAY LINE
O.P.R.C.C.	OFFICIAL PUBLIC RECORDS OF   CALDWELL COUNTY. TEXAS	

SCALE: 1"=100'			CLIE	NT NAME: CDANICH OAK ACDEC II C	SHEET:				
DATE: 8/24/2023			CLIEI	NT NAME: SPANISH OAK ACRES, LLC					
JOB NO.: 237006			REV.#	REVISION DATE	Acklam, Inc.	]			
JOB NAME: SPANISH	I OAK ACRI	≣S			133 S. 27th Avenue	1	OF	2	
DRAWN: TEC	CHK:	CA			Brighton, CO 80601				
REV:			·		11713 Shoreview Overlook Austin, TX 78732				
AFE NO:					Texas Firm#10194171				

### SPANISH OAK ACRES

FINAL PLAT

#### FIELD NOTES:

BEING A 20.027 ACRE PARCEL LAND SITUATED IN THE MOSES GAGE SURVEY, ABSTRACT NO. 8, BEING ALL OF THAT 20.14 ACRE PARCEL DESCRIBED AS SECOND TRACT IN THAT DEED FILED FOR RECORD IN VOLUME 440, AT PAGE 611, OFFICIAL PUBLIC RECORDS OF CALDWELL COUNTY (O.P.R.C.C.), MORE PARTICULARLY DESCRIBED BY METES AND BOUNDS AS FOLLOWS:

BEGINNING AT A 3" STEEL FENCE CORNER POST FOUND AT THE INTERSECTION OF THE NORTH RIGHT-OF-WAY LINE OF OLD COLONY LINE ROAD (C.R. 160) AND THE EAST RIGHT-OF-WAY LINE OF SPANISH OAK ROAD (C.R.252), NEAR THE WEST CORNER OF SAID MOSES GAGE SURVEY, FOR THE MOST SOUTHERLY WEST CORNER HEREOF:

THENCE WITH FENCE, ALONG AN ANGLE INTERSECTION, NORTH 06°39'15" EAST A DISTANCE OF 15.27 FEET TO A 3" STEEL FENCE CORNER POST FOUND AT SAID INTERSECTION OF THE NORTH RIGHT-OF-WAY LINE OF OLD COLONY LINE ROAD (C.R. 160) AND SAID EAST RIGHT-OF-WAY LINE OF SPANISH OAK ROAD (C.R.252), NEAR THE WEST CORNER OF SAID MOSES GAGE SURVEY, FOR THE MOST NORTHERLY WEST CORNER HEREOF;

THENCE WITH SAID EAST RIGHT OF WAY LINE OF SPANISH OAK ROAD, NORTH 27°02'02" EAST A DISTANCE OF 1065.46 FEET TO A 3" STEEL FENCE CORNER POST FOUND FOR THE SOUTHWEST CORNER OF THAT CALLED FIRST TRACT CONVEYED TO LEROY F. WILHELM, AND WIFE BETTY WILLHELM IN VOLUME 322, PAGE 375 OF THE DEED RECORDS OF CALDWELL COUNTY, TEXAS;

THENCE WITH THE SOUTH LINE OF SAID TRACT ONE, SOUTH 54°24'10" EAST A DISTANCE OF 786.89 FEET TO A 3" STEEL FENCE CORNER POST FOUND IN SAID SOUTH LINE, FOR THE NORTHWEST CORNER OF THAT CALLED SECOND TRACT CONVEYED TO LEROY F. WILHELM, AND WIFE BETTY WILLHELM IN VOLUME 322. PAGE 375 OF THE DEED RECORDS OF CALDWELL COUNTY, TEXAS:

THENCE LEAVING THE SOUTH LINE OF SAID FIRST TRACT, WITH THE WEST LINE OF SAID SECOND TRACT, SOUTH 27°35'02" WEST A DISTANCE OF 1178.12 FEET TO A 25" OAK TREE WITH 60D NAIL FOUND IN SAID NORTH RIGHT OF WAY LINE OF OLD COLONY LINE ROAD (C.R. 160), FOR THE SOUTHWEST CORNER OF SAID SECOND TRACT, AND THE SOUTHEAST CORNER HEREOF;

THENCE WITH SAID NORTH RIGHT OF WAY LINE OF OLD COLONY LINE ROAD (C.R. 160) NORTH 47°10'04" WEST A DISTANCE OF 791.38 FEET TO THE **POINT OF BEGINNING**. CONTAINING 20.027 ACRES (87,2373 SQUARE FEET) OF LAND, MORE OR LESS.

STATE OF TEXAS:

CALDWELL COUNTY:

KNOW ALL MEN BY THESE PRESENTS, THAT SPANISH OAK ACRES, LLC, THE UNDERSIGNED OWNER OF THAT 20.027 ACRE PARCEL OF LAND SHOWN ON THIS PLAT AND DESCRIBED AND DESIGNATED HEREON AS SPANISH OAK ACRES, DO HEREBY SUBDIVIDE SAID 20.027 ACRE PARCEL OF LAND AND DEDICATE TO THE USE OF THE PUBLIC FOREVER, THE STREETS AND ALLEYS SHOWN HEREON, AND FURTHER RESERVE TO THE PUBLIC ALL EASEMENTS FOR THE MUTUAL USE OF ALL PUBLIC UTILITIES DESIRING TO USE THE SAME; THAT ANY PUBLIC UTILITY SHALL HAVE THE RIGHT TO REMOVE AND KEEP REMOVED ALL OR ANY PART OF ANY GROWTH OR CONSTRUCTION FOR MAINTENANCE OR EFFICIENT USE OF ITS RESPECTIVE SYSTEM IN SUCH EASEMENTS.

BY: TRENTON B. HORTER, MANAGER AND MEMBER SPANISH OAK ACRES, LLC 5701 W SLAUGHTER LANE, BLDG A130 AUSTIN, TX 78749

BEFORE ME, THE UNDERSIGNED AUTHORITY, PERSONALLY APPEARED KNOWN TO ME TO BE THE PERSON WHOSE NAME IS SUBSCRIBED TO THE FOREGOING DOCUMENT, AND ACKNOWLEDGED TO ME THAT HE EXECUTED THE SAME FOR THE PURPOSE AND CONSIDERATIONS STATED HERON.

SEAL MY COMMISSION EXPIRES

NOTARY PUBLIC STATE OF TEXAS

#### SURVEYORS CERTIFICATE:

I, THOMAS CARGILL, DO HEREBY CERTIFY THAT THIS SURVEY IS TRUE AND CORRECT, AND THAT I PREPARED THIS PLAT FROM AN ACTUAL AND ACCURATE ON THE-GROUND SURVEY OF THE LAND AND THAT THE CORNER MONUMENTS SHOWN WERE PROPERLY PLACED UNDER MY PERSONAL SUPERVISION, IN ACCORDANCE WITH THE SUBDIVISION REGULATIONS OF THE COUNTY OF CALDWELL.

REGISTERED PROFESSIONAL LAND SURVEYOR NO. 5835

11713 SHOREVIEW OVERLOOK AUSTIN, TX 78732 720-685-5900



#### **ENGINEERS CERTIFICATION:**

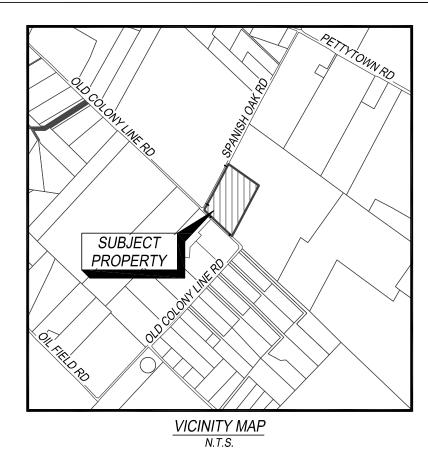
I, MIGUEL GONZALES, P.E., AM AUTHORIZED TO PRACTICE THE PROFESSION OF ENGINEERING IN THE STATE OF TEXAS AND DO HEREBY CERTIFY THAT THIS PLAT SATISFIES THE ENGINEERING REQUIREMENTS CALDWELL COUNTY DEVELOPMENT ORDINANCE."

MIGUEL GONZALES, P.E. No. 95681 SOUTHWEST ENGINEERS, INC. REGISTERED ENGINEERING FIRM TBPE No. F-1909 205 CIMARRON PARK LOOP, SUITE B BUDA. TX 78610

#### CALDWELL COUNTY ON-SITE WASTEWATER PROGRAM NOTES:

- NO STRUCTURES IN THIS SUBDIVISION SHALL BE OCCUPIED UNTIL CONNECTED TO A PUBLIC SEWER SYSTEM OR UNTIL A PRIVATE ON SITE SEWAGE DISPOSAL SYSTEM HAS BEEN INSTALLED, INSPECTED, AND PERMITTED IN ACCORDANCE WITH THE RULES AND REGULATIONS OF THE TEXAS DEPARTMENT OF STATE HEALTH SERVICES AND/OR THE TEXAS COMMISSION ON ENVIRONMENTAL QUALITY, AND THE CALDWELL COUNTY COUNTY ON-SITE WASTEWATER PROGRAM.
- NO STRUCTURE IN THIS SUBDIVISION SHALL BE OCCUPIED UNTIL CONNECTED TO A MUNICIPAL WATER DISTRIBUTION SYSTEM OR AN APPROVED ONSITE WATER WELL.
- 3. NO ON-SITE WASTEWATER DISPOSAL SYSTEM MAY BE INSTALLED WITHIN 100 FEET OF A PRIVATE WATER WELL NOR AN ON-SITE WASTEWATER DISPOSAL SYSTEM BE INSTALLED WITHIN 150 FEET OF A PUBLIC WATER WELL.
- 4. NO CONSTRUCTION MAY BEGIN ON ANY LOT IN THIS SUBDIVISION UNTIL PLANS FOR THE PRIVATE ON-SITE WASTEWATER DISPOSAL SYSTEM ARE SUBMITTED AND APPROVED BY THE CALDWELL COUNTY ON-SITE
- 5. THESE RESTRICTIONS ARE ENFORCEABLE BY THE CALDWELL COUNTY ON-SITE WASTEWATER PROGRAM AND /

KASI MILES	DATE	
DIRECTOR OF SANITATION		



FOREGOING INSTRUMENT W	/ITH ITS CERTIFICATES OF A	AUTHENTICATION WAS FIL	.ED FOR RECORD	
IN MY OFFICE THE M., AND	DAY OF	, 2023 AT_	O'CLOCK	
DULY RECORDED ON THE_	DAY OF	, 20	, IN THE PLA	T RECORDS OF
CALDWELL COUNTY, TEXAS	IN PLAT CABINET	, AT SLIDE	<u></u> :	
TERESA RODRIGUEZ CALDWELL COUNTY CLERK				
I, TERESA RODRIGUEZ, COU ORDER THAT THIS PLAT BE I		LDWELL COUNTY, TEXAS,	DO HEREBY CERT	ΓΙFY THAT THE
THE DAY OF		, 202 ATO'C	LOCKM.,	AND
DULY RECORDED IN CABINE COUNTY, TEXAS.	T, PAGE	IN THE COMMISSIC	NER'S COURT MIN	IUTES OF CALDWELL
TERESA RODRIGUEZ CALDWELL COUNTY CLERK				

I, TERESA RODRIGUEZ, COUNTY CLERK IN AND FOR CALDWELL COUNTY, TEXAS, DO HEREBY CERTIFY THAT THE

SCALE: N/A CLIENT NAME: SPANISH OAK ACRES, LLC					SHEET:	
	DATE: 8/24/2023	CLIEI	VI NAME. SPANISH OAK ACKES, LLC			
	JOB NO.: 237006	REV.#	REVISION DATE	Acklam, Inc.		
	JOB NAME: SPANISH OAK ACRES			133 S. 27th Avenue	2	OF
	DRAWN: TEC CHK: CA			Brighton, CO 80601		
	REV:			11713 Shoreview Overlook Austin, TX 78732		
				7 Ausuii, 1A 10132	1	

# Caldwell County Development Application



Date Submitted	
12-11-2023	
Type of Application	
Preliminary Plat	
Final Plat (New)	
Short Form Final Plat	
Replat	
Subdivision Construction Plans	
Floodplain	
Commercial Development	
Application	on Contacts
1. Owner Information (i.e. Land owner name, address	s, contact name, phone, email)
Trenton Horter	
FM Land Holdings, LEC	
(512) 379-2338 trent@fmlandholdings.com	
2. Applicant Information (i.e. Developer name, address	ss, contact name, phone, email)
Southwest Engineers, Inc.	
Nathan Leija,E.I.T.	
205 Cimarron Park Loop, Suite B Buda, TX 78610	
(512) 312-4336	
nathan.leija@swengineers.com	

3. Designated Contact (i.e. Person County will coordi Include name, address, contact name, phone, email)	nate with in regards to comments/approvals.
Southwest Engineers, Inc.	
Nathan Leija, E.I.T.	
205 Cimarron Park Loop, Suite B	
Buda, TX 78610	
(512) 312-4336	
nathan.leija@swengineers.com	
4. Consultants (*If applicable)	
N/A	
Licensed Professional Engineer*:	
Southwest Engineers, Inc.	
Texas Firm No. F-1909	
205 Cimarron Park Loop, Suite B	
Buda, TX 78705	
Registered Professional Land Surveyor*:	
Thomas Cargill, RPLS	
Texas Firm No. 10194171	
Acklam, Inc.	
Registered Sanitarian*:	
Registered Sanitarian*:	
N/A  Geoscientists*:	
N/A	

## **Application Questionnaire**

Property Address (or approximate location)							
Old Colony Line Rd & Spanish Oaks Rd							
Survey Information (Survey/Abstract, Acreage, Records	ed Vol/Pg/Instrument):						
A008 Gage, Moses, Acres 20.14							
Parcel Tax ID Number							
79006	]						
Caldwell County Precinct Number							
Precinct 1							
✓ Precinct 2							
Precinct 3							
Precinct 4							
Located in City ETJ:							
Yes, City Name:							
☑ No							
Anticipated source of water in the development							
✓ Individual Wells							
Rainwater Collection System(s)							
From Groundwater							
From Surface Water							
Water Provider:							
Anticipated wastewater system in the development							
✓ Standard/Conventional On-Site Sewage Facility							
Advanced On-Site Sewage Facility							
Sewer Provider:							
Project Description							
Subdivision of 20.14-acres into 11 lots with							
associated right-of-way access and utilities							

## **Subdivision Plat Application Questionnaire**

Proposed Name of Subdivision:	
Spanish Oaks Acres	
If application is for a replat (list reason(s) for the replat)	
N/A	
Total Acreage of Subject Property	
20.03-acre	]
Total Proposed Residential Lots	
11	
Total Proposed Commercial Lots	
N/A	]
Type of Construction	
	]
Has Appropriate Application Checklist been attached?	
✓ Yes	
☐ No	
Owner's	Certification
I hereby certify that I have given permission for the belome in all matters affecting said Application. The below in	
Owner Name: Trenton Horter	Phone Number: <u>(512)</u> 379-2338
Applicant Name: Nathan Leija, E.I.T.	Phone Number: <u>(512)</u> 312-4336
Owner Email: trent@fmlandholdings.com	
Owner Signature: Trenton Horter	

FM LAND HOLDINGS, LLC 5701 W SLAUGHTER IN BLDG A130 AUSTIN, TX 78749	10-21	238 88-1810/11/19 2
Payto the Caldwell County Just thousand four hundred	and 180 -	\$ 2,400 -
FONGS Dak Acres Plat	SILVE	1 Lent
TOP STAND IN VALL FACED 1 (B)		M

CALDWELL COUNTY SANITATION DEPT.  1700 FM 2720  LOCKHART, TEXAS 78644  (512) 398-1803	09726 DATE 12 12 23
PROCEIVED FROM PM Land Addr DWO thousand four hindred	dollar + 100000
AMOUNT OF ACCOUNT CASH THIS PAYMENT 2 VW CO CHECK	Thank You



August 3, 2023

Lavanya Gade

Service of Availability

Re: Property ID # 79006 - Dale, TX 78616

To Whom It May Concern:

We have determined that the location of your inquiry in Caldwell County is in the certificated service territory of Bluebonnet Electric Cooperative, Inc. and we are therefore willing to provide electric service. Bluebonnet's promise to provide service is contingent upon the applicant fulfilling all the requirements of our Tariff including our Line Extension Policy.

If you have any questions regarding this request, please contact a new service coordinator at 800-842-7708, option 3 or email <a href="mailto:newservice@bluebonnet.coop">newservice@bluebonnet.coop</a>.

Sincerely,

Jennifer Martin

Manager, Member Services

CERTIFICATION OF GROUNDWATER AVAILABILITY FOR PLATTING FORM (30 TAC §230.3(c))

Use of this form: If required by a municipal authority pursuant to Texas Local Government Code, §212.0101, or a county authority pursuant to §232.0032, Texas Local Government Code, the plat applicant and the Texas licensed professional engineer or Texas licensed professional geoscientist shall use this form based upon the requirements of Title 30, TAC, Chapter 230 to certify that adequate groundwater is available under the land to be subdivided (if the source of water for the subdivision is groundwater under the subdivision) for any subdivision subject to platting under Texas Local Government Code, §212.004 and §232.001. The form and Chapter 230 do not replace state requirements applicable to public drinking water supply systems or the authority of counties or groundwater conservation districts under either Texas Water Code §35.019 or Chapter 36.

#### Administrative Information (30 TAC §230.4)

1. Name of Proposed Subdivision: Spanish Oak Acres

2. Any Previous Name Which Identifies the Tract of Land: None known. County parcel info cited below in Item 7. May have been a part of the adjacent (to west) C Bar C Ranch sometime in the past.

3. Property Owner's Name(s): Spanish Oak Acres, LLC (Managing Partners: Trent Horter, Mike Springer)

Address: 5701 W Slaughter Lane, Bldg. A-130, Austin, TX 78749

Phone: 512-379-2338

Fax:

4. Plat Applicant's Name: Chris Dringenberg, P.E., with Southwest Engineers

Address: 205 Cimarron Park Loop, Ste. 205 Buda, TX 78610

Phone: (512)312-4336

Fax:

5. Licensed Professional Engineer or Geoscientist:

Name: John K. Mikels, PG d/b/a GEOS Consulting

Address: 7205 Towering Oaks Dr., Austin, TX 78745

Phone: (512)445-3433, (512)924-1805

Fax: (512)445-5005

License Number: 14

6. Location and Property Description of Proposed Subdivision: Northeast corner of Old Colony Line Road (CR-160) & Spanish Oaks Road (CR-252) intersection

7. Tax Assessor Parcel Number(s).

Book: : Abstract No. 8, Vol. 440, Page 611

Мар:

Parcel: Caldwell County Appraisal District Parcel# 79006

#### Proposed Subdivision Information (30 TAC §230.5)

8. Purpose of Proposed Subdivision (single family/multi-family residential, non-residential, commercial): Single family residential

9. Size of Proposed Subdivision (acres): 20.14 per County records; 20.027 per April, 2023 tract survey

10. Number of Proposed Lots: 11

11. Average Size of Proposed Lots (acres): 1.82

12. Anticipated Method of Water Distribution.		
Expansion of Existing Public Water Supply System?	Yes	NO
New (Proposed) Public Water Supply System?	Yes	NO
Individual Water Wells to Serve Individual Lots?	YES	No
Combination of Methods?	Yes	NO

Description (if needed): One well per lot. Wells will be located to meet State and Plum Creek Conservation District well spacing and setback requirements (from other wells, property lines, septic systems, etc.). Lot owners will be strongly encouraged to include rainwater collection, grey-water reuse, xeriscaping, and other water conservation measures in the development and use of their home.

13. Additional Information (if required by the municipal or county authority): None requested by County.

Note: If public water supply system is anticipated, written application for service to existing water providers within a 1/2-mile radius should be attached to this form (30 TAC §230.5(f) of this title). NA

#### Projected Water Demand Estimate (30 TAC §230.6)

14. Residential Water Demand Estimate at Full Build Out (includes both single family and multi-family residential).

Number of Proposed Housing Units (single and multi-family): 11, single family

Average Number of Persons per Housing Unit: 4

Gallons of Water Required per Person per Day: 105gpd/person = 420gpd/unit = 0.0013ac-ft/day/unit

Water Demand per Housing Unit per Year (acre feet/year): 0.47ac-ft/yr/unit

Total Expected Residential Water Demand per Year (acre feet/year): 5.2 ac-ft/yr

15. Non-residential Water Demand Estimate at Full Build Out. None anticipated.

Type(s) of Non-residential Water Uses: None planned.

Water Demand per Type per Year (acre feet/year): Residential = 5.2 ac-ft/yr

16. Total Water Demand Estimate at Full Build Out (acre feet/year): 5.2 ac-ft/yr

17. Sources of Information Used for Demand Estimates: **Previous GWAC studies done in nearby counties (e.g.:** Kendall County)

#### General Groundwater Resource Information (30 TAC §230.7)

18. Identify and describe, using Texas Water Development Board names, the aquifer(s) which underlies the proposed subdivision. Wilcox Group & Aquifer. Estimated thickness of Wilcox beneath the Site is 800± feet, based on regional geologic data. The Wilcox is predominantly fine to medium grained sands & sandstone with beds of sandy clay, silty shale, and minor limestone.

Note: Users may refer to the most recent State Water Plan to obtain general information pertaining to the state's aquifers. The State Water Plan is available on the Texas Water Development Board's Internet website at: www.twdb.state.tx.us

Obtaining Site-Specific Groundwater Data (30 TAC §230.8)		
19. Have all known existing, abandoned, and inoperative wells within the proposed subdivision been located, identified, and shown on the plat as required under §230.8(b) of this title? Only identified wells on site are the 2 wells installed in Lots 5 & 6, for this study.	YES	No

20. Were the geologic and groundwater resource factors identified under §230.7(b) of this title considered in planning and designing the aquifer test required under §230.8(c) of this title?	YES	No
21. Have test & observation wells been located, drilled, logged, completed, developed, & shown on the plat as required by §230.8(c)(1) - (4) of this title?	YES	No
22. Have all reasonable precautions been taken to ensure that contaminants do not reach the subsurface environment and that undesirable groundwater has been confined to the zone(s) of origin (§230.8(c)(5) of this title)?	YES	No
23. Has an aquifer test been conducted which meets the requirements of §230.8(c)(1) and (6) of this title?	YES	No
24. Were existing wells or previous aquifer test data used?	Yes	NO
25. If yes, did they meet the requirements of §230.8(c)(7) of this title? N/A	Yes	No
26. Were additional observation wells or aquifer testing utilized?	Yes	NO

Note: If expansion of an existing public water supply system or a new public water supply system is the anticipated method of water distribution for the proposed subdivision, site-specific groundwater data shall be developed under the requirements of 30 TAC, Chapter 290, Subchapter D of this title (relating to Rules and Regulations for Public Water Systems) and the applicable information and correspondence developed in meeting those requirements shall be attached to this form pursuant to §230.8(a) of this title. NA

Determination of Groundwater Quality (30 TAC §230.9)	1	
27. Have water quality samples been collected as required by §230.9 of this title?	YES	No
28. Has a water quality analysis been performed which meets the requirements of §230.9 of this title?	YES	No

Determination of Groundwater Availability (30 TAC §230.10)		
29. Have the aquifer parameters required by §230.10(c) of this title been determined?	YES	No
30. If so, provide the aquifer parameters as determined.		
Rate of yield and drawdown: Nominal sustained Q = 10.2 gpm; 80ft of drawdown after 35.3 ho	urs of pu	mping
Specific capacity: 0.13±gpm/ft		
Efficiency of the pumped well: 90%		
Transmissivity: Varied by well & analytical method. Average = 300gpd/ft		
Coefficient of storage: 0.00003		
Hydraulic conductivity: $T = 300$ gpd/ft = $40$ ft <sup>2</sup> /d; $K = T/h = (40$ ft <sup>2</sup> /d)/135ft = $0.3$ ft/d		
Were any recharge or barrier boundaries detected?	Yes	NO
If yes, please describe:		
Thickness of aquifer(s): Regionally the Wilcox is 2,000±ft thick. Site wells penetrated 135±ft o Wilcox.	f saturate	d
31. Have time-drawdown determinations been calculated as required under §230.10(d)(1) of this title?	YES	No
32. Have distance-drawdown determinations been calculated as required under §230.10(d)(2) of this title?		No
33. Have well interference determinations been made as required under §230.10(d)(3) of this title? Indicated on the 10 & 30 year model results (Figures 4 & 5)	YES	No

<u> </u>		
34. Has the anticipated method of water delivery, the annual groundwater demand estimates at full build out, and geologic and groundwater information been taken into account in making these determinations?	YES	No
35. Has the water quality analysis required under §230.9 of this title been compared to primary & secondary public drinking water standards as required under §230.10(e) of this title? Table 2	YES	No
Does the concentration of any analyzed constituent exceed the standards?	Yes	NO
If yes, please list the constituent(s) and concentration measure(s) which exceed standards: None ex	kceed sta	ndards.
Groundwater Availability and Usability Statements (30 TAC §230.11(a) and (b))		IIV J
36. Drawdown of the aquifer at the pumped well(s) is estimated to be	ear period	d and
37. Drawdown of the aquifer at the property boundary is estimated to be feet over a l and feet over a 30-year period.	0-year p	eriod
38. The distance from the pumped well(s) to the outer edges of the cone(s)-of-depression is estimated 10.000± feet over a 10-year period and 12.000± feet over a 30-year period. See Figure 10.000±		ort.
39. The recommended minimum spacing limit between wells is feet with a recommended 5-7 gallons per minute per well.	well yiel	ld of
40. Available groundwater <b>IS</b> / <b>is not</b> (circle one) of sufficient quality to meet the intended use of subdivision.	f the platt	ed
41. The groundwater availability determination does not consider the following conditions (identify assumptions or uncertainties that are inherent in the groundwater availability determination): in this assessment were the potential effects of pumping by other (current & future) wells in the not considered are: spatial variability in the hydraulic properties (T, S) of the Wilcox Aquifer recharge to this Aquifer. Per the TWDB's online interactive well database, there are 18 wells within 1 mile of the Site. One is an Oil/Gas well. The others are for domestic or livestock use.	Not cons the area. r and fut of recor	Also ure
Certification of Groundwater Availability (30 TAC §230.11(c)). Must be signed by a Texas L Professional Engineer or a Texas Licensed Professional Geoscientist.	icensed	
42. I,	groundwa	ater
Date: 7/8/23  (affix seal)  JOHN K. MIKELS  Gerlagy  14  CENSE  A COENSE  A		

#### TAX CERTIFICATE

Certificate #

Issued By:

Caldwell County Appraisal District

211 Bufkin Ln. P.O. Box 900

Lockhart, TX 78644

**Property Information** 

Property ID: 79007 Geo ID: 0200008-105-000-20

Legal Acres: 20.1400

Legal Desc: A008 GAGE, MOSES, ACRES 20.14, Undivided Interest

50.0000000000%

Situs: OLD COLO

OLD COLONY LINE RD LOCKHART, TX 78644

DBA:

Exemptions:

Owner ID: 122965 50.00%

CHRISTIE WILLIAM III DR 6500 S FLORES ST

SAN ANTONIO, TX 78214

For Entities	Value Informa	ation
Caldwell County Farm to Market Road FLORES FELICIANO ESTATE Lockhart ISD Plum Creek Conservation District Plum Creek Underground Water	Improvement HS: Improvement NHS: Land HS: Land NHS: Productivity Market: Productivity Use:	0 0 0 0 137,380 735

Property is receiving Ag Use

Assessed Value

#### **Current/Delinquent Taxes**

This is to certify that, after a careful check of the tax records of this office, the following delinquent taxes, penalties, interest and any known costs and expenses as provided by Tax Code §33.48, are due on the described property for the following taxing unit(s):

Year Entity	Taxable	Tax Due	Disc./P&I	Attorney Fee	Total Due
Totals:		0.00	0.00	0.00	0.00

Effective Date: 08/10/2023

Total Due if paid by: 08/31/2023

0.00

735



Tax Certificate Issued for:	Taxes Paid in 2022	POSSIBLE ROLLBACK
Lockhart ISD	8.17	
Plum Creek Underground Water	0.12	
Plum Creek Conservation District	0.12	
Farm to Market Road	0.00	
Caldwell County	4.06	

if applicable, the above-described property has/is receiving special appraisal based on its use, and additional rollback taxes may become due based on the provisions of the special appraisal (Comptroller Rule 9.3040) or property omitted from the appraisal roll as described under Tax Code Section 25.21 is not included in this certificate [Tax Code Section 31.08(b)].

Pursuant to Tax Code Section 31.08, if a person transfers property accompanied by a tax certificate that erroneously indicates that no delinquent taxes, penalties or interest are due a taxing unit on the property or that fails to include property because of its omission from an appraisal roll, the unit's tax lien on the property is extinguished and the purchaser of the property is absolved of liability to the unit for delinquent taxes, penalties or interest on the property or for taxes based on omitted property. The person who was liable for the tax for the year the tax was imposed or the property was omitted remains personally liable for the tax and for any penalties or interest.

A tax certificate issued through fraud or collusion is void.

This certificate does not clear abuse of granted exemptions as defined in Section 11.43 Paragraph(1) of the Texas Property Tax Code.

May Be Subject to Court Costs if Suit is Pending

Date of Issue:

08/10/2023

Requested By:

SOUTHWEST ENGINEERS INC

Fee Amount: 10.00

Reference #:

Page: 1

Signature of Authorized Officer of Collecting Office

735

0.00

#### TAX CERTIFICATE

Certificate # 7193

Issued By:

Caldwell County Appraisal District 211 Bufkin Ln. P.O. Box 900

Lockhart, TX 78644

Property Information

Geo ID: 0200008-105-000-10 Property ID: 13527

Legal Acres: 20.1400

Legal Desc: A008 GAGE, MOSES, ACRES 20.14, Undivided Interest

50.0000000000%

OLD COLONY LINE RD LOCKHART, TX 78644 Situs:

DBA:

Exemptions:

50.00% Owner ID: 239210

SPANISH OAKS ACRES LLC

5701 W SLAUGHTER LN BLDG A130

AUSTIN. TX 78749-6532

Value Information **For Entities** 

Improvement HS: Ô Caldwell County Farm to Market Road Improvement NHS: 0 FLORES FELICIANO ESTATE Land HS: 0 Lockhart ISD Land NHS: 0 Plum Creek Conservation District **Productivity Market:** 137.380 Plum Creek Underground Water

Productivity Use: Assessed Value 735

Property is receiving Ag Use

#### **Current/Delinquent Taxes**

This is to certify that, after a careful check of the tax records of this office, the following delinquent taxes, penalties, interest and any known costs and expenses as provided by Tax Code §33.48, are due on the described property for the following taxing unit(s):

Year Entity	Taxable	Tax Due	Disc./P&I	Attorney Fee	Total Due
Totals:		0.00	0.00	0.00	0.00

Total Due if paid by: 08/31/2023 Effective Date: 08/10/2023



Tax Certificate Issued for:	Taxes Paid in 2022	POSSIBLE ROLLBACK
Lockhart ISD	8.17	
Plum Creek Underground Water	0.12	
Plum Creek Conservation District	0.12	
Farm to Market Road	0.00	<u>_</u>
Caldwell County	4.06	

If applicable, the above-described property has/is receiving special appraisal based on its use, and additional rollback taxes may become due based on the provisions of the special appraisal (Comptroller Rule 9.3040) or property omitted from the appraisal roll as described under Tax Code Section 25.21 is not included in this certificate [Tax Code Section 31.08(b)].

Pursuant to Tax Code Section 31.08, if a person transfers property accompanied by a tax certificate that erroneously indicates that no delinquent taxes, penalties or interest are due a taxing unit on the property or that fails to include property because of its omission from an appraisal roll, the unit's tax lien on the property is extinguished and the purchaser of the property is absolved of liability to the unit for delinquent taxes, penalties or interest on the property or for taxes based on omitted property. The person who was liable for the tax for the year the tax was imposed or the property was omitted remains personally liable for the tax and for any penalties or interest.

A tax certificate issued through fraud or collusion is void.

This certificate does not clear abuse of granted exemptions as defined in Section 11.43 Paragraph(1) of the Texas Property Tax Code.

May Be Subject to Court Costs if Suit is Pending

Date of Issue:

08/10/2023

Requested By:

SOUTHWEST ENGINEERS INC

Fee Amount: 10.00

Reference #:

Page: 1

Signature of Authorized Officer of Collecting Office

#### **Caldwell County Agenda Item**

**AGENDA DATE:** January 23, 2024

**Type of Agenda Item:** Contract/ILA

**Subject:** To consider approval of an interlocal cooperation agreement

between the County and the Capital Area Council of Governments (CAPCOG), a signatory agent for the South Central Planning and Development Commission (SCPDC), for the County's use of MyGovernmentOnline software to enable

online permitting for development services.

**Costs:** \$3,125.04

**Agenda Speakers:** Commissioner Theriot/Chase Goetz

Backup Materials: Attached

**Total # of Pages:** 18

#### **Caldwell County Agenda Item**

**AGENDA DATE:** January 23, 2024

**Type of Agenda Item:** Donation

**Subject:** To consider approval of a donation agreement between the

County and Sagada Dos LLC, for the donation of \$100,000.00 to construct, maintain, and repair a concrete road within the Sagada Dos subdivision located at Aguila Road off 1950

Homannville Trail, Lockhart, Texas 78644.

**Costs:** \$0.00

**Agenda Speakers:** Commissioner Theriot/Chase Goetz

Backup Materials: Attached

**Total # of Pages:** 3

#### AGREEMENT CONCERNING THE DONATION

#### OF

#### FUNDS FOR THE MAINTENANCE AND IMPROVEMENT OF A PUBLIC ROADWAY

THE STATE OF TEXAS	§	
	§	
COUNTY OF CALDWELL	§	KNOW ALL MEN BY THESE PRESENTS:

WHEREAS, this Agreement is made between Caldwell County, a political subdivision of the State of Texas, hereinafter called the "County", and Sagada Dos, LLC, hereinafter called the "Donor";

WHEREAS, for the public benefit, the Donor desires to donate and dedicate funds to the County (the "Donation") for the maintenance and improvement of a concrete road (the "Road") within the Sagada Dos subdivision, located at <u>Aguila Road off of 1950 Homannville Trail</u>, <u>Lockhart</u>, Tx 78644\_;

WHERAS, acceptance of the donated funds will further the County's ability to construct, maintain, and repair public roadways within the County;

WHEREAS, although the Donor may be subject to County regulation or oversight, or interested in or likely to become interested in any contract, purchase, payment, or claim with or against the County, acceptance of the donation will provide a significant public benefit and will not influence or reasonably appear to influence the County in the performance of its duties;

NOW, THEREFORE, in consideration of the agreements of the parties hereto, to be by them respectively kept and performed as hereinafter set forth, it is agreed as follows:

#### Article I Donation and Use of the Funds

- Section 1.01. The Donor has executed cashier's check payable to the County in the amount of \$100,000.00 to be used for the improvement, repair, and maintenance of the Road, including any costs incidental to said improvement, repair, and maintenance, for a period of 10 years, said period to begin on dedication of the Road to the County.
- Section 1.02. The County, at any time during the 10-year donation period, in its sole discretion, will determine whether the Road exists in a condition authorizing the use of the Donation, and the extent to which improvement, repair, and maintenance of the Road will be conducted.
- Section 1.03. On expiration of the 10-year donation period, any unused portion of the Donation will be returned to Donor.
- Section 1.03. Acceptance of the donation herein described does not bind the County to a course of action or promise of performance other than the promises contained within this Agreement.

## Article II. Representations and Warranties

Section 2.01. The Donor represents and warrants that the below signatory is authorized to execute this agreement.

- Section 2.02. The County's warrants that its governing body have authorized the signatory official to enter into this Agreement.
- Section 2.03. The County does not approve and is not responsible for any representations made by the Donor for tax purposes.

#### Article III Miscellaneous

- Section 3.01. This Agreement, including any exhibits hereto, contains the entire agreement between the Parties. No other promises, consideration, or conditions have been signified or implied.
- Section 3.02. Any notice, statement, or communication required or permitted to be delivered hereunder shall be in writing and must be mailed by certified mail with return receipt requested, postage prepaid, or delivered by hand, and will be deemed delivered when received at the addresses of the parties set forth below, or at such other address furnished in writing to the other parties thereto:

Donor: Alan Shield Jr for Sagada Dos LLC

4107 Shoal Creek Blvd Austin, Texas 78756

The County: Caldwell County

Attn: Caldwell County Judge Caldwell County Courthouse 110 Main Street, Room 101 Lockhart, Texas 78644

With a courtesy copy to: Caldwell County Criminal District Attorney's Office

Attn: Civil Attorney

Caldwell County Justice Center 1703 S. Colorado Street, Box 5

Lockhart, Texas 78644

- Section 3.03. This Agreement is made and will be construed and interpreted under the laws of the State of Texas. Venue for any legal proceedings shall lie in the district courts located in Caldwell County, Texas. Venue for any matters in federal court will be in the United States District Court for the Western District of Texas
- Section 3.04. In the event any provision of this Agreement is illegal, invalid, or unenforceable under the applicable present or future laws, then, in that event, it is the intention of the County and Foundation that the remainder of this Agreement shall not be affected thereby, and it is also the intention of the parties to this Agreement that in lieu of each clause or provision that is found to be illegal, invalid, or unenforceable a provision be added to this Agreement which is legal, valid and enforceable and is as similar in terms as possible to the provision found to be illegal, invalid or unenforceable.
- Section 3.04. If any Section or provision of this Agreement is held to be invalid or void, the other Sections and provisions of this Agreement shall remain in full force and effect to the greatest extent as is possible, and all remaining Sections or provisions of this Agreement shall be construed so that they are as consistent with the parties' intents as possible.

## REMAINDER OF THIS PAGE LEFT INTENTIONALLY BLANK] [THIS AGREEMENT CONTINUES ON NEXT PAGE]

Section 3.05. This Agreement may be executed in multiple counterparts, each of which shall be considered an original, but all of which constitute one instrument.

This Agreement between Caldwell County and Donor is hereby executed in duplicate originals, to be effective as of the date of the latest signature below.

COUNTY:		
Hoppy Haden Caldwell County Judge	Date	
Attest:		
Teresa Rodriguez Caldwell County Clerk		
Donor: Man Ho		
Alan Shield Jr	Date	
Managing Member Sagada Dos LLC		

### **Caldwell County Agenda Item**

**AGENDA DATE:** January 23, 2024

**Type of Agenda Item:** Subdivision

**Subject:** To approve the Preliminary Plat for Sage Hills Estates

consisting of 12 residential lots on approximately 62.322 acres

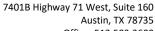
located on Tower Road.

**Costs:** \$0.00

**Agenda Speakers:** Commissioner Theriot/Kasi Miles

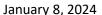
**Backup Materials:** Attached

Total # of Pages: 23



Office: 512.583.2600 Fax: 800.587.2817





DOUCET

Kasi Miles Caldwell County 1700 FM 2720 Lockhart, Texas 78644

Re: Sage Hills Subdivision Preliminary Plat

Project No. 1911-318-01

Dear Ms. Miles,

Doucet has completed our review of the preliminary plat application for Sage Hills, a 12-lot subdivision of +/-62.322 acres located at 595 Tower Road Lockhart, Texas 78644. The subdivision will be served by OSSF and water provided by Maxwell Water Supply.

The preliminary plat appears to be in general conformance with the rules and regulations of Caldwell County. Therefore, we recommend placing the plat on the Commissioners Court agenda for consideration.

It is our pleasure to be of assistance to the County on this project.

#### Kimberly Johnson-Hopkins

Kimberly Johnson-Hopkins Planner, Land Development

TBPE Firm # 3937
State of Texas Surveying Firm Certification # 10105800

#### SAGE HILLS ESTATES **SUBDIVISION**

BEING A TOTAL OF 13.824 ACRES TRACT OF LAND OUT OF WILLIAM BARBER SURVEY No. A-47, IN CALDWELL COUNTY, TEXAS.



X: 2363544.4510 Y: 13862689.0900

X: 2363575.8470 Y: 13862650.8900

30.00

MAXWELL WSC

EASEMENT

VOL. 326, PG, 680

10.00' - -

UTILITY

EASEMENT

#### RIO DELTA ENGINEERING

FIRM REGISTRATION No. F-7628 SURVEY FIRM No. 10194027 921 S. 10TH AVENUE EDINBURG, TEXAS 78539 (TEL) 956-380-5152 (FAX) 956-380-5083

L	E	
Line #	Direction	Length
LI	N77" 18" 09"E	50.00
L2	S77" 18" 09"W	14.29
L3	N58" 12" 56"E	12.07
L4	S29' 14' 48'E	518.10
L5	N29" 03" 51"W	513.50
L6	N13" 40" 29"E	21.97*
L7	N76" 19" 31"W	20.43

	CURVE TABLE						
ı	Ourve #	Length	Rodius	Delta	Chord Direction	Chord Length	
ı	C1	104.90	65.00	92.47	N67' 47' 04"E	93.88	
ı	C2	52.36	65.00	46.15	N1 31 32 W	50.96	
ı	C3	51.32	65.00	45.24	N47' 13' 15'W	50.00	
ı	C4	137.21	65.00	120.95	S49" 41" 19"W	113.12	

#### STATE OF TEXAS COUNTY OF CALDWELL

I (WE), 1839 GROUP, LLC, THE UNDERSIGNED, OWNER (S) OF THE LAND SHOWN ON THIS PLAT AND DESIGNATED HEREIN AS SAGE HILL ESTATES SUBDIMINATION AS SUBDIMINATION OF COLOMBEL COUNTY, TEXAS, AND WHOSE NAME IS SUBSCRIBED HERETO, HEREBY DEDICATE TO THE USE OF THE PUBLIC ALL STREETS, DARINS, EASEMENTS, AND PUBLIC PLACES WHICH ARE INSTALLED OR WHICH WE WILL CAUSE TO BE INSTALLED THEREON, SHOWN FOR THE PURPOSES THEREIN EXPRESSED.

DATE 1839 GROUP, LLC 305 RAILROAD, Ste. 100 BUDA, TEXAS 78610-3448

#### STATE OF TEXAS COUNTY OF CALDWELL

BEFORE ME, THE UNDERSIGNED AUTHORITY, ON THIS DAY PERSONALLY APPEARED 1839 CROUP LLC, KNOWN TO ME TO BE THE PERSON MIOSE NAME IS SUBSCRIBED TO THE FORECOME INSTRUMENT, AND ACKNOWLEDGED TO ME THAT HE EXECUTED THE SAME FOR PURPOSED AND CONSIDERATIONS THEREIN EXPRESSED AND IN THE CAPACITY

GIVEN UNDER MY HAND AND SEAL OF OFFICE THIS \_\_\_\_\_ DAY OF \_\_\_\_\_ A.D. 2023.

NOTARY PUBLIC IN AND FOR THE STATE OF TEXAS

#### STATE OF TEXAS COUNTY OF CALDWELL

I, TERESA RODRIGUEZ, COUNTY CLERK OF CALDWELL COUNTY, TEXAS DO HEREBY CERTIFY THAT THIS MAP OR PLAT HAS BEEN FULLY PRESENTED AND APPROVED BY THE COMMISSIONERS COURT OF CALDWELL COUNTY, TEXAS ON THE 2011 OF CALDWELL COUNTY THE PLAT RECORDS OF CALDWELL COUNTY.

TERESA RODRIGHEZ

CALDWELL COUNTY CLERK

#### STATE OF TEXAS COUNTY OF CALDWELL

I, TERES A RODRIGUEZ, COUNTY CLERK IN AND FOR CALDRELL COUNTY, TEAS ON HERROY CERTIFY THAT THE FOREGOING INSTRUMENT WITH ITS CERTIFICATES OF AUTHENTICATION WAS FILED FOR RECORD IN MY OFFICE THE DAY OF ON THE 20 AT 1... O'CLOCK 2M. AND DILLY REPORTS OF CALDRELL COUNTY, TEXAS IN PLAT CABINET 1... AT SLUE.

TERESA RODRIGUEZ

CALDWELL COUNTY CLERK

1-OF-2



LEGEND

- SET 1/2 INCH IRON ROD 0

- FOUND 1/2 INCH IRON ROD - FOUND 5/8 INCH IRON PIPE

0 - CAPPED IRON ROD SET

- COTTON-PICKER-SPINDLE SET

ROW - RIGHT-OF-WAY P.O.B. - POINT OF BEGINNING

P.O.C. - POINT OF COMMENCING

S.W.C. - SOUTHWEST CORNER

N.C.B. - NEW CITY BLOCK VOL. - VOLUME

PG. - PAGE(S)

D.P.R. - DEED AND PLAT RECORDS OF

BEXAR COUNTY, TEXAS

O.R.BC. - OFFICIAL RECORDS OF BEXAR COUNTY, TEXAS

- FARM TRACT

- FARM-TO-MARKE

U.E. - UTILITY EASEMENT

© - CENTER LINE

LOT LINE

- SETBACK LINE

#### STATE OF TEXAS COUNTY OF CALDWELL

I, HEREBY CERTIFY THAT PROPER ENGINEERING CONSIDERATION HAS BEEN GIVEN THIS PLAT TO THE MATTERS OF STREETS, LOTS, AND DRAINAGE LAYOUT. TO THE BEST OF MY KNOWLEDGE THIS PLAT CONFORMS TO ALL REQUIREMENTS OF THE UNITIED DEVELOPMENT CODE, EXCEPT FOR THOSE VARLANCES GRANTED BY THE SAN ANTION PLANNING COMISSION

THIS DOCUMENT IS
RELEASED FOR THE
PURPOSE OF INTERIM
REVIEW UNDER THE
AUTHORITY OF
GILBERT J. GUERRA,
P.E. 90156 ON
OCTOBER 20, 2023
IT IS NOT TO BE

THIS DOCUMENT IS

GILBERT J. GUERRA P.E., DATE REGISTERED PROFESSIONAL ENGINEER No. 90156

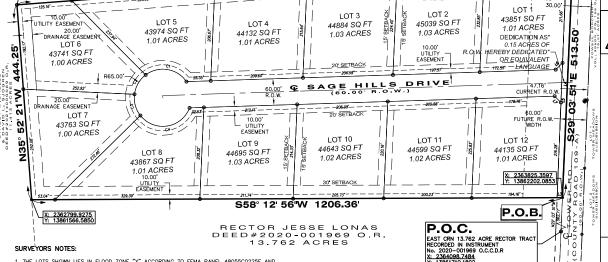
#### STATE OF TEXAS COUNTY OF CALDWELL

I, HEREBY CERTIFY THAT THE ABOVE PLAT CONFORMS TO THE MINIMUM STANDARDS SET FORTH BY THE TEXAS BOARD OF PROFESSIONAL LAND SURVEYING ACCORDING TO AN ACTUAL SURVEY MADE ON THE GROUND BY BIO DELTA ENDIFFERING.



IT IS NOT TO BE USED FOR CONSTRUCTION BIDDING OR PERMIT PURPOSES.

IVAN GARCIA P.E., R.P.L.S. DATE REGISTERED PROFESSIONAL LAND SURVEYOR No. 6469 SURVEY FIRM No. 10194027



TACK BEDWOOD PARTNERS

DEED#2022-006046 O.R. 149.979 ACRES

30 SETBACK

N54° 09' 37"E 1218.20

\_ 210.47· -

1. THE LOTS SHOWN LIES IN FLOOD ZONE "X" ACCORDING TO FEMA PANEL 48055C0225E AND 48055C0250E, DATED 06/19/2012. FLOOD ZONE "X" IS AREAS DETERMINED TO BE OUTSIDE THE 0.2% ANNUAL CHANCE FLOODPLAIN.

2. THIS SUBDIVISION IS LOCATED WITHIN CALDWELL COUNTY PRECINCT #1.

3. THIS SUBDIVISION IS SERVICED BY MAXWELL VOLUNTEER FIRE DEPARTMENT.

4. THE ORIGINAL DEEDED CALLS OF RECORD ARE THE SAME AS SHOWN ON THIS PLAT

5. THE PARCEL SHOWN DOES NOT LIE WITHIN THE ETJ OF ANY MUNICIPALITY.

6. THIS SUBDIVISION IS LOCATED WITHIN THE BOUNDARIES OF THE LOCKHART INDEPENDENT

7. STORM WATER FOR EACH LOT TO REMAIN AS SHEET FLOW. IF ANY LOT IS TO BE DEVELOPED SUCH THAT CONCENTRATED FLOWS ARE CREATED, DETENTION MAY BE REQUIRED.

8. IT IS UNDERSTOOD THAT ON APPROVAL THIS PLAT BY THE COMMISSIONERS COURT OF CALDWELL COUNTY, TEXAS, THE BUILDING AND MAINTENANCE OF ANY DRIVEWAYS OR STREETS (PRIVATE ROADS) DELINEATE ON THIS PLAT SHALL REMAIN THE RESPONSIBILITY OF THE LOT OWNERS. CALDWELL COUNTY ASSUMES NO OBLIGATION TO BUILD OR MAINTAIN ANY OF THE DRIVEWAYS OR STREETS, ON THIS PLAT.

9. UTILITIES PROVIDED BY ELECTRICITY: BLUEBONNET ELECTRIC CORP., INC. WATER: MAXWELL WATER SUPPLY, CORP.

X: 2362539.5888 Y: 13861926.6532

Lot 1: 1 in 82.784.00' Lot 2: 1 in 85.321.00'. Lot 3: 1 in 85.006.00'. Lot 4: 1 in 84,238.00', Lot 5: 1 in 35,321.00', Lot 6: 1 in 43,027.50', Lot 7: 1 in 29,394.00', Lot 8: 1 in 37,991.00', Lot 9: 1 in 42,325.00', Lot 10: 1 in 84,631.00', Lot 11: 1 in 84,680.00', Lot 12: 1 in 83,546.00', Boundary Closure: 1 in 214,808.00'

11 IVAN CARCIA PE PPIS REGISTERED PROFESSIONAL LAND SURVEYOR No. 6469 SURVEY FIRM No. 10194027 SEPTEMBER 27, 2023

#### CALDWELL COUNTY ON-SITE WASTEWATER PROGRAM NOTES:

NO STRUCTURES IN THIS SUBDIVISION SHALL BE OCCUPIED UNTIL CONNECTED TO A PUBLIC SEWER STRUCTURE OR A PRIVATE ON-SITE SEWAGE DISPOSAL SYSTEM APPROVED BY THE CALDWELL COUNTY ON-SITE WASTEWARTE PROGRAM.

NO STRUCTURE IN THIS SUBDIVISION SHALL BE OCUPPIED UNTIL CONNECTED TO A POTABLE WATER SUPPLY FROM AN APPROVED PUBLIC WATER SYSTEM.

. NO ON-SITE WASTEWATER DISPOSAL SYSTEM MAY BE INSTALLED WITHIN 100 FEET OF A PRIVATE WATER WELL NOR AN ON-SITE WASTEWATER DISPOSAL SYSTEM BE INSTALLED WITHIN 150 FEET OF A PUBLIC WATER WELL.

I. NO CONSTRUCTION MAY BEGIN ON ANY LOT IN THIS SUBIDIVISION UNTIL PLANS FOR THE PRIVATE ONOSITE WASTEWATER DISPOSAL SYSTEM ARE SUBMITTED AND APPROVAL BY THE CALDWELL COUNTY ON-SITE WASTEWATER PROGRAM. 5. THESE RESTRICTIONS ARE ENFORCEABLE BY THE CALDWELL COUNTY ON—SITE WASTEWATER PROGRAM

AND / OR LOT OWNERS

BEING A 13.824 ACRES TRACT OF LAND LYING AND SITUATED IN CALDWELL COUNTY, TEXAS SAID 13.824 ACRES TRACT BEING OUT OF AND FORMING A PART OF PORTION OF MILLAM BARBER SURVEY, ABSTRACT NO. 48, CALDWELL COUNTY TEXAS, SAID 13.824 ACRES TRACT BEING OUT OF AND FORMING A PART OF PORTION OF A CALLED 50.000 ACRES TRACT DESCRIBED IN A GENERAL WARRANTY DEED AND BILD OF SALE FROM DAVID MYERS TO DARTLAN HOTE AND GAIL HYDE, RECORDED IN INSTRUMENT NO. 2018-000576 OF THE OFFICIAL RECORDS OF CALDWELL COUNTY, TEXAS, AND SAID 13.824 ACRES TRACT BEING MORE PARTICULARLY DESCRIBED BY METES AND BOUNDS AS FOLLOWS:

METES AND BOUNDS DESCRIPTION:

COMMENCING AT A CONCRETE MONUMENT, FOR AN INNER CORNER OF THE SAID 50,000 ACRES HYDE TRACT, SAME BEING THE EAST CORNER OF A CALLED 13.762 ACRES TRACT DESCRIBED IN A WARRANTY DEED WITH THIRD PARTY VENDOR'S LIEN FROM DARTLAN HYDE AND GAIL HYDE TO JESSE LONAS RECORDED IN INSTRUMENT NO. 2020-001969 OF THE OFFICIAL RECORDS OF CALDWELL COUNTY, TEXAS, SAME BEING A POINT ON THE APPARENT SOUTHWEST RIGHT-OF-WAY LINE OF TOWER FOAD;

THENCE N 29'03'51" W ALONG THE NORTHEAST LINE OF THE SAID 50.000 ACRES HYDE TRACT, SAME BEING ALONG THE NORTHEAST LINE OF THE SAID 13.762 ACRES RECTOR TRACT, SAME BEING ACROSS THE APPARENT SOUTHWEST RIGHT-OF-WAY LINE OF TOWER ROAD, A DISTANCE OF 562.77 FEET TO A 1/2-INCH IRON ROD FOUND, FOR THE EAST CORNER OF THE HEREIN DESCRIBED TRACT AND THE POINT OF BEGINNING;

THENCE S 5812'56' W ACROSS THE SAID 50.000 ACRES HYDE TRACT, SAME BEING ALONG THE NORTHWEST LINE OF THE SAID 13.762 ACRES RECTOR TRACT, TO A POINT ON THE NORTHEAST LINE OF A CALLED 11.43 ACRES TRACT DESCRIBED IN A WARRANTY DEED WITH VENDOR'S LINE TROM DARTLAN HYDE AND GAIL HYDE TO STACEY MICHELLE SJOGREN AND DAVID L. SJOGREN, RECORDED IN INSTRUMENT NO. 2021—000069 O' THE OFFICIAL RECORDS OF CALDWELL COUNTY, TEXAS, A DISTANCE OF 1206.35 EVEN TO A 1/2-INCH IRON ROD FOUND, FOR THE SOUTH CORNER OF THE HEREIN DESCRIBED TRACT;

THENCE N 35'52'21' W ACROSS THE SAID 50.000 ACRES HYDE TRACT, SAME BEING ALONG THE NORTHEAST LINE OF THE SAID 11.413 ACRES SJOGREN TRACT, A DISTANCE OF 444.25 FEET TO A 1/2-INCH CAPPED IRON ROD SET, FOR THE WEST CORNER OF THE HEREIN DESCRIBED TRACT;

THENCE N 54'09'37' E ACROSS THE SAID 50.000 ACRES HYDE TRACT, SAME BEING ALONG AN INNER SOUTHEAST LINE OF THE SAID 11.413 ACRES SJOGREN TRACT, A DISTANCE OF 1218.20 FEET TO A 1/2-INCH CAPPED IRON ROD SET, FOR A CORNER OF THE HEREIN DESCRIBED TRACT;

THENCE N 77'18'09' E ACROSS THE SAID 50.000 ACRES HYDE TRACT, SAME BEING ALONG AN INNER SOUTHEAST LINE OF THE SAID 11.413 ACRES SJOGREN TRACT, A DISTANCE OF 50.00 FEET TO A 1/2-INCH IRON ROD FOUND, FOR THE NORTH CORNER OF THE HEREIN DESCRIBED TRACT:

THENCE S 29'03'51" E ALONG THE NORTHEAST LINE OF THE SAID 50,000 ACRES HYDE TRACT, SAME BEING ACROSS THE APPARENT SOUTHWEST RIGHT—OF-WAY LINE OF TOWER ROAD, A DISTANCE OF 513.50 FEET TO THE POINT AND PLACE OF BEGINNING, SAID TRACT CONTAINING 13.824 ACRES OF LAND, MORE

1. THE OWNER(S) OF THE SUBDIVISION SHALL CONSTRUCT THE SUBDIVISION'S STREET AND DRAINAGE IMPROVEMENTS (THE IMPROVEMENT) TO COUNTY STANDARDS IN ORDER FOR THE COUNTY TO ACCEPT THE PUBLIC IMPROVEMENTS FOR MAINTENANCE OR TO RELEASE FISCAL SECURITY POSTED TO SECURE PRIVATE IMPROVEMENTS. TO SECUPE THIS OBJUGATION, THE OWNE(S) MUST POST FISCAL SECURITY WITH THE COUNTY IN THE AMOUNT OF THE ESTIMATED COST OF THE MPROVEMENTS. THE OWNER(S) OBJUGATION TO CONSTRUCT THE IMPROVEMENTS TO COUNTY STANDARDS AND TO POST THE FISCAL SECURITY TO SECURE SUCH CONSTRUCTON IS A CONTINUING OBJUGATION BINDING ON THE OWNERS AND THEIR SUCCESSORS MAD ASSIGNS UNTIL THE PUBLIC IMPROVEMENTS HAVE BEEN ACCEPTED FOR MAINTENANCE BY THE COUNTY OR THE PRIVATE IMPROVEMENTS HAVE BEEN CONSTRUCTED AND ARE PERFORMING TO COUNTY STANDARDS.

DATE KASI MILES DIRECTOR OF SANITATION

#### STATE OF TEXAS COUNTY OF CALDWELL

I, TERESA RODRIGUEZ, COUNTY CLERK IN AND FOR CALDWELL COUNTY, TEXAS DO HEREBY CERTIFY THAT THE FOREGOING INSTRUMENT WITH ITS CERTIFICATES OF AUTHENTICATION WAS FILED FOR RECORD IN MY OFFICE THE DAY OF 20 AT OCCOR M. AND DULY RECORDED ON THE DAY OF A 20 N THE PLAT RECORDS OF CALDWELL COUNTY, TEXAS IN PLAT CABINET AT SLIDE.

TERESA RODRIGUEZ

CALDWELL COUNTY CLERK

- NOTES:

  1.NO COMMERCIAL CONSTRUCTION OR CONSTRUCTION OF RESIDENTIAL HOMES (INCLUDING INSTALLATION OF MOBILE HOMES MAY BEGIN UNTIL THE APPLICABLE RESIDENTIAL OR COMMERCIAL DEVELOPMENT PERMIT IS DETAINED FROM THE APPLICABLE JURISDICTION.

  2.IN ORDER TO FROMOTE SAFE USE OF ROADWAYS AND PRESERVE THE CONDITIONS OF PUBLIC ROADWAYS, NO DRIVEWAY CONSTRUCTED ON ANY LOT WHITIN THIS SUBDIVISION SHALL BE PERMITTED ACCESS ONTO A PUBLICLY DEDICATED ROADWAY ONLESS A DRIVEWAY PERMIT HAS BEEN ISSUED BY THE APPROPRIATE ENTITY HAVING JURISDICTION OVER THE ROADWAY.

- DRAINAGE EASEMENTS: 1.NO STRUCTURES SHALL BE PERMITTED WITHIN DRAINAGE EASEMENTS EXCEPT:
- A) STORM CONTROL STRUCTURES SPECIFICALLY DESIGNED AND APPROVED BY THE REGULATING BODY(IES) OR
- B) FENCES OF OPEN DESIGN TO ALLOW THE FREE FLOW OF WATER.
- 2.EACH OWNER OF ANY PORTION OF THE PROPERTY OVER WHICH A DRAINAGE EASEMENT IS LOCATED SHALL HAVE THE GOLGATION AND LIABILITY TO CONTINUOUSLY MAINTAIN THE FACILITIES LOCATED ON THAT OWNER'S PROPERTY IN ACCORDANCE WITH REQUIREMENTS OF THE COUNTY AND IN A GOOD AND FUNCTIONING CONDITION, AT THAT OWNERS COST AND EXPENSE. RESPONSIBILITY FOR MAINTAINING IMPROVEMENTS IN THE COMDITION, AT THAT OWNERS COST AND EXPENSE. RESPONSIBILITY FOR MAINTAINING IMPROVEMENTS IN THE DRAINAGE LASEMENTS SHOWN HERON IS LOT OWNER [MODIFY AS A PPROPRIATE FOR PLATS VS. SEPARATE INSTRUMENT EASEMENTS]. BLOCKING, FILLING, OBSTRUCTING FLOW, OR ALTERING OF A DRAINAGE EASEMENT IS PROHIBITED WHITHOUT EXPRESS APPROVAL OF [MICLIDE REFERENCE TO RELEVANT CITY IF INSIDE AN ETJ] AND CALDWELL COUNTY. THE COUNTY AND OTHER COVERNMENTAL AUTHORITIES SHALL HAVE THE RIGHT TO, AND CALDWELL OWNEY AND ADDRESS ASSEMENT AND RIGHT OF ENTRY TO, INSPECT, MODIFY, AND OTHERWISE ACCESS IN, UPON AND ACROSS ALL DRAINAGE EASEMENTS DEDICATED BY THIS PLAT [MODIFY FOR SEPARATE INSTRUMENT EASEMENTS]. IN THE EVENT OF THE FAILURE OF LOT OWNER [EASEMENT] OF THE ADDRESS OF AN EASEMENT OF THE ADDRESS OF THE ADDRESS OF AN EASEMENT OF THE ADDRESS OF AN EASEMENT OF THE ADDRESS OF THE ADDRESS OF AN EASEMENT OF THE ADDRESS OF AN EASEMENT OF THE ADDRESS OF THE COSTS AND EXPRESSES INCURRED BY THE COUNTY OR OTHER COVERNMENTAL AUTHORITY.

#### CALDWELL COUNTY ON-SITE WASTEWATER PROGRAM NOTES:

- 1. NO STRUCTURES IN THIS SUBDIVISION SHALL BE OCCUPIED UNTIL CONNECTED TO A PUBLIC SEWER SYSTEM OR A PRIVATE ON-SITE SEWAGE DISPOSAL SYSTEM APPROVED BY THE CALDWELL COUNTY COUNTY ON-SITE WASTEWATER PROGRAM.
- NO STRUCTURE IN THIS SUBDIVISION SHALL BE OCUPPIED UNTIL CONNECTED TO A POTABLE WATER SUPPLY FROM AN APPROVED PUBLIC WATER SYSTEM.
- 3. NO ON-SITE WASTEWATER DISPOSAL SYSTEM MAY BE INSTALLED WITHIN 100 FEET OF A PRIVATE WATER WELL NOR AN ON-SITE WASTEWATER DISPOSAL SYSTEM BE INSTALLED WITHIN 150 FEET OF A
- 4. NO CONSTRUCTION MAY BEGIN ON ANY LOT IN THIS SUBIDIVISION UNTIL PLANS FOR THE PRIVATE ONOSITE WASTEWATER DISPOSAL SYSTEM ARE SUBMITTED AND APPROVAL BY THE CALDWELL COUNTY ON-SITE WASTEWATER PROGRAM.
- 5. THESE RESTRICTIONS ARE ENFORCEABLE BY THE CALDWELL COUNTY ON-SITE WASTEWATER PROGRAM AND / OR LOT OWNERS.

KASI MILES	 DATE

# Caldwell County Development Application



Date Submitted
Type of Application
Preliminary Plat
Final Plat (New)
Short Form Final Plat
Replat
Subdivision Construction Plans
Floodplain
Commercial Development
Application Contacts
1. Owner Information (i.e. Land owner name, address, contact name, phone, email)
1839 Group, LLC
305 Railroad, Ste. 100
Buda, Texas 78610-3448
Dustin Inderman
Ph: 512-567-7709
email: dustin.inderman@gmail.com
2. Applicant Information (i.e. Developer name, address, contact name, phone, email)
1839 Group, LLC
305 Railroad, Ste. 100
Buda, Texas 78610-3448
Dustin Inderman
Ph: 512-567-7709

3. Designated Contact (i.e. Person County will coordinate with in regards to comments/approvals. Include name, address, contact name, phone, email)

Gilbert J. Guerra, P.E. Rio Delta Engineering 921 S. 10th Ave. Edinburg, Texas 78539

Ph: 956-624-8510

email: gilbert@riodeltaengineering.com

#### 4. Consultants (\*If applicable)

#### Licensed Professional Engineer\*:

Gilbert J. Guerra, P.E. Texas P.E. # 90156

Rio Delta Engineering

921 S. 10th Ave. Edinburg, Texas 78539

Texas Eng. Firm # 7628

Ph: 956-624-8510

email: gilbert@riodeltaengineering.com

#### Registered Professional Land Surveyor\*:

Jose Ivan Garcia, P.E., RPLS Texas RPLS #6496

Rio Delta Engineering

921 S. 10th Ave. Edinburg, Texas 78539

Texas Surveying Firm # 115662

Ph: 956-380-5152

email: ivan@riodeltaengineering.com

#### Registered Sanitarian\*:

Brian K. Wendland, R.S., Texas # 3331

P.O. Box 81

Rockdale, Texas 76567

#### Geoscientists\*:

\*Not contracted yet

## **Application Questionnaire**

Property Address (or approximate location)
595 Tower Rd. Lockhart, Texas 78644
Survey Information (Survey/Abstract, Acreage, Recorded Vol/Pg/Instrument):
13.824 ac. out of the William Barber Survey, Abs. # 48, Caldwell County
Parcel Tax ID Number
118870
Caldwell County Precinct Number
Precinct 1
Precinct 2
Precinct 3
Precinct 4
Located in City ETJ:
Yes, City Name:
✓ No
Anticipated source of water in the development
Individual Wells
Rainwater Collection System(s)
From Groundwater
From Surface Water
✓ Water Provider: Maxwell SUD
Anticipated wastewater system in the development
Standard/Conventional On-Site Sewage Facility
Advanced On-Site Sewage Facility
Sewer Provider:
Project Description
12 lot, 1 ac+, Single-family residential development out of 13.824 ac. out of the William Barber Survey, Abs. #48, located at 595 Tower Rd. Lockhart, Tx 78644

# **Subdivision Plat Application Questionnaire**

Proposed Name of Subdivision:	
Sage Hills Estates Subdivision	
If application is for a replat (list reason(s) for the replat)	
Total Acreage of Subject Property	
13.824	
Total Proposed Residential Lots	
12	
Total Proposed Commercial Lots	
0	
Type of Construction	
Single-family Residential	
Has Appropriate Application Checklist been attached?	
✓ Yes	
□ No	
Owner's	Certification
I hereby certify that I have given permission for the below me in all matters affecting said Application. The below 1839 Group, LLC	ow applicant to submit this Application and to represent individual will be known as the "Applicant"
Owner Name: Dustin Inderman	Phone Number: 512-567-7709
1839 Group, LLC  Applicant Name: Dustin Inderman	Phone Number: 512-567-7709
Owner Email: dustin.inderman@gmail.com	
Owner Signature:	

RIO DELTA ENGINEERING 921 South 10th Avenue Edinburg, TX 78539

Lone Star National Bank 117 South 10th Avenue Edinburg, TX 78539

09-08-23

13128

AYTO THE PRDER OF

**Caldwell County** 

\$ 2,550.00

DOLLAR

Caldwell County 110 South Main Lockhart, TX 78644

/EMO

Subdivision application (Sage Hills Estates - SUB23.007)





CALDWELL COUNTY SANITATION DEPT.	9548
LOCKHART, TEXAS 78644 (512) 398-1803	DATE 9-12-23
RECEIVED FROM, KUD VOLTA LENG	mering \$ 2500 00
the flat - Sing I	de for destinant nox
AMOUNT OF ACCOUNT	Thank Frou
THIS PAYMENT 2,550, 07 CHECK	$V \sim V m.U_{\star}$



RE; Sage Hills Estates (12 Lots)

**Tower Road** 

"Will Serve Letter"

08-25-2023

To whom it may concern,

After review of the proposed 12 new tracts located on Tower Rd, Maxwell determines that adequate supply and capacity exists in the water main located on the properties. The property owners have followed the District's Rules and Regulation regarding the 12 new tracts. Water service to the new tracts is pending the execution of a Non-Standard Service Agreement and payment of all associated fees.

Justin Ivicic

**General Manager** 




## RIO DELTA ENGINEERING

CIVIL ENGINEERING • PROJECT MANAGEMENT • LAND DEVELOPMENT TEXAS REGISTERED ENGINEERING FIRM F-7628 TEXAS LICENSED SURVEYING FIRM #10194027

## SAGE HILLS ESTATES SUBDIVISION

Summary Engineering report

Prepared By: Gilbert Guerra, P.E.



#### SUMMARY ENGINEERING REPORT

# SAGE HILLS ESTATES SUBDIVISION CALDWELL COUNTY, TEXAS

#### **PROPERTY**

SAGE HILLS ESTATES SUBDIVISION is a 12-lot single-family residential subdivision. All proposed lots are larger than one acre. The property consists of a 13.824 acres tract out of the William Barber Survey, A-47 Caldwell County, Texas. This development is out of any flood hazard areas in CALDWELL COUNTY "UNINCORPORATED AREAS 480094" according to FEMA' Flood Insurance Rate Map Community Panel No. 48055C0210F, revised date: December 30, 2020.

#### WATER AND SEWER SERVICE

Sage Hills Estates will be provided potable water service by Maxwell SUD. The water system will consist of approximately 1,000 lf. of 8" C-900, DR-18 water line, three (3) fire hydrants and various related valves, fittings, and appurtenances. This 8" proposed water line will take water from an existing Maxwell SUD 8" water line that runs along the south side of Tower Road. Please refer to the proposed water line layout provided in the submittal.

Sage Hills Estates does not have access to municipal wastewater collection services. The proposed residential lots will be serviced by On-Site Sewer Facilities (OSSF) Please refer to the submitted soils analysis and report provided by Mr. Brian K. Wendland, R.S.

#### **ELECTRICAL SERVICE**

Sage Hills Estates will be provided electrical service by Bluebonnet Electric Coop.

#### PAVING AND DRAINAGE

Sage Hills Estates will be provided access onto Tower Rd. by Sage Hills Drive, a Local Street, by Caldwell County standards. Sage Hills Drive will consist of a 28 ft. edge-to-edge paved street. The proposed street section consists of 38ft. wide, 12in. thick, lime-treated subgrade, a 36ft. wide, 10in. thick section of flexible base, and a topping of a 28ft. wide, 2in. thick, HMAC paved surface. The 28ft. width allows for 20ft. of driving surface with additional 4ft. paved shoulders on both sides. The lime treatment application proposed is 7% by weight of hydrated lime. The final amount applied will be determined by a geotechnical investigation and recommendation. Drainage will be overland sheet flow as described in the Drainage Report. Please refer to the submitted plans and drainage report for additional information.

#### **SOIL PROPERTIES**

According to the Soil Survey Report prepared for Caldwell County by the U.S.D.A. Soil Conservation Service, the net area consists of 50.1% of Heiden-Ferris Complex (HhF3) soil, and Queeny gravelly loam (QuF) soil both consisting with a slopes range of 5 to 20 %. The remaining 20.6 % consists of Heiden Clay (HeC2) with a slope range of 3 to 5%. This soil is considered well drained. The Heiden and Heiden-Ferris soils have an average Plasticity Index (PI) of 40-44 while the Quenny soils have an average Pl of 21. Please refer to the Engineering Properties Table in the submitted Drainage Report for additional information.

#### STORMWATER RUNOFF

Existing runoff flows sheet flows overland in two directions, basically split in half to the northwest and southwest. All runoff flows to naturally occurring drainages that route these water to Martindale Lake, approximately 1800 ft. West of this property. Using the Rational Method, we have determined that a 5-yr rainfall event will generate approximately 9.77 CFS of storm runoff on Area 1-7.569 acres and 8.07 CFS of storm runoff on Area 2-6.254 acres. We have also used the Rational Method to determine that the improved subdivision will generate an estimated of 26.64 CFS for Area 1-7.569 acres and 22.60 CFS for Area 2-6.254 acres of runoff for the same 100-yr rainfall event. We have calculated that approximately 15,381 CFT or 0.353 AC-FT of storm runoff will need to be detained onsite in the undeveloped green areas of the proposed lots. Tables and calculations are included in the submitted Drainage Report.

#### **SUBDIVISION REVIEW**

CALDWELL COUNTY SUBDIVISION REVIEW AUTHORITY

Via: Rio Delta Engineering, 921 S. 10th Ave. Edinburg, TX

Brian K. Wendland, R.S. #3331 TX P.O. Box 81 Rockdale, TX 76567

Re: Subdivision Review

NOTE: THIS DOCUMENT CONTAINS A TOTAL OF TEN PAGES

Date of subdivision review: 07/03/23

Name of Subdivision: Sage Hills Estates

**Lot description within subdivision:** This subdivision is comprised of twelve lots and each lot is  $\sim$  1.0 acres.

Location of subdivision: Caldwell County, Texas on Tower Rd. (Caldwell County, Precinct 1)

Physical address of the Subdivision: No physical address (911 address) has been assigned for this subdivision and/or residences are not yet located at this subdivision location. For a location, please see the location map on the attached subdivision plat.

**Edwards Aquifer Recharge Zone:** no part of this subdivision is located within the Edwards Aquifer Recharge Zone.

100 Year Floodplain: no part of this subdivision is located within the 100-year floodplain.

**Drainage patterns:** positive drainage does exist in this subdivision (please see contour lines on subdivision map for more information). Also, the existing drainage patterns should not affect the operation of septic systems that may be installed within the subdivision. However, if drainage problems become apparent, improvements will have to be made.

Potable Water Supply: Maxwell SUD services this subdivision

**Bodies of water:** There is a body of water (pond) located within this subdivision. Please see attached plat of subdivision for the location.



**Soil borings / profile holes:** The subdivision consists of twelve lots and each lot is ~ 1.0 acres. Six profile holes were dug for viewing by a licensed site evaluator for determination of suitability of OSSF types. (Please see attached site /soil profile description / analysis for more information). Also, please see attached subdivision plat showing location of the soil borings viewed for OSSF suitability purposes.

TYPE OF OSSF TO BE CONSIDERED: based upon the soil profiles viewed during site evaluation, the following OSSF types are to be considered:

	Mound disposal Soil sub disposal	Proprietary treatment X non-standard treatment
Spray disposal_X_	<del></del>	ET-Bed disposal X

PLEASE SEE ATTACHED SOIL EVALUATION FORMS AND/OR ATTACHED DOCUMENTS FOR FURTHER INFORMATION.

The observations contained herein were observed using the best abilities of site evaluator on the stated date at the stated property and is valid for the site stated herein on the date stated herein. Site evaluator cannot be held responsible for features that may not have been visible or on the property on stated date.

SEWER SERVICE: Sewer Service for this subdivision will be provided by On-Site Sewage Facilities

Presence of Upper Water Shed in the subdivision: No

Presence of ponds, streams, water impoundments in the subdivision: YES

Existing or proposed water wells in the subdivision: No

Organized Sewage service available to the subdivision: No

Evidence of weeds, grasses, vegetation, etc., located on native grade in subdivision: YES



#### LEGEND

- O 907 1/2 NGH NGH 400
- · POUND 1/2 DICH INOV NOD — FOLKO 1 BOX BOX PAPE
- O DIPPED BOX BYD BY
- A -- COTTON-PICKEN-SPHISLE SET
- RAE RIDIT-OF-MAY
- P.O.B. POWT OF DESIGNA
- P.O.C. PURT OF COMMUNICAL R.W.C. - SOUTHWEST COUNTY
- MARK MER CITY ILLOOK
- VOL VELSE
- PR PAGETED
- OFAL DEED AND PLAT RECORDS OF SECURE COLUMNY, TEXAS
- S.E.S. OFFICIAL RECOFES OF BOOK COUNTY, TOWN
- F.L. FARM BACT
- FAL PARM-TO-MARKET
- U.E. UNITY CARDIT
- € CONTRR LINE
- 107 UNE - CONTROL LINES

COMMENT OF THE PROPERTY OF THE



PERSONAL PROPERTY OF THE PERSONAL PROPERTY IN SECURIOR

#### STATE OF TEXAS

RECEIVED PROFESSION UND SURVIVE DE SANS



TACK REDWOOD PARTNERS DEED#2022-006046 O.R. N54' 09' 37'E 1218.20' S COLUMN TO THE STATE OF THE ST I ISCADI VIRGINI E CSEMENT 43851.33 SQ FT 1.01 ACRES 43973.79 SQ FT 3 344131.75 SQ FT 3 44884.11 SQ FT 46039.33 SQ FT 1.03 ACRES 1.03 ACRES ADDITIONAL R.C.WI 43740.60 SQ FT / 1.00 ACRES ITBLOOT ITBLITY EASEMENT uniti 35. 52. 21 DESIGNATION OF THE PLATE 7-4376291 SQ FT-, 1.00 ACRES 1- 212 A 155 ////// 858' 12' 56'W 1206.36' P.O.B. RECTOR JESSE LONAS DEED#2020-001969 O.A. P.O.C. CAST CHI 12702 ACM HETER YOUT 5 σį 21

#### CENTRAL MOTES

1. THE LITE THOUGH LESS IN PLOTO TEME "X" ACCORDING TO FEMA PANEL. GROSCOPPER AND GROSCOPPOR, DANDO ON/18/2013. PLOTO TOME "X" IN ARRAS DELEMBER TO BE OFFICE THE RES MARKAL CHANGE PLOTOPLANE.

- 2. THE SUPPLEMENT IS LOCATED WINDS CALEBRAL COUNTY PRECINCY AL
- 3. THIS SUBDIVISION IS SERVICED BY MAJNELL VOLUMBER FIRE DEPARTMENT.
- 4. THE CHICAGA, DECORD CALLS OF RECORD ARE THE SAME AS IMPOSE ON THES PLAT. B. THE FARCEL SHOWN COES NOT LIE WINDS THE ELD OF ANY MANUFACTY.
- S. THE SAREPHEND IS LOCATED WHISH THE BOUNDARIES OF THE LOCIDIARY MODPLEMENT SONOL DISTRICT.
- 7. STORE WHICH FOR EACH LET TO REMAIN AS SHEET FLOW, IF ANY LOT IS TO BE SEVELEPED SHOW WHAT CONCENTRATED FLOWS AND CHARGE, CETERISM MAY BE

R. IT IS INDUSTRIBUD THAT ON APPROVAL THE PLAY BY THE CHAMBEROUSES COURT OF CALIFIEL COUNTY, EXACT THE BELLING AND MANIMAKED OF EATY DIMENNING OR STREETS PROVINCE REMODED CHARLEST OF THE PLAY EXPANDING TO RESPONDED TO OF THE LOT CHAMBER CALIFORNIA OR THE PLAY BERLD OR MANIMARY ANY OF THE DIMENSIONS OR STREETS, OR THE PLAY.

B. STREETS PROVIDED BY: ELECTROPIC ELECTRIC COMP., BIC. BATER, MARKELL MARKE SUPPLY, COMP.,

#### PLAT HOTES:

), NO STRUCTURE OF THE SERBINGTON SHALL BY COLUMN UNITE CONNECTED TO A PURILE SERIES STRUCK OR A PRIVATE CHI-STRE SERBICE DESPOSAL STRUCK APPROVED BY THE CHIMELL COLUMN CHI-STRE SERVICEARIES PROGRAMS.

2. NO STRUCTURE IN THIS SUBMISSION SHALL BE GOLLPED UNTIL CONCECNED TO A POTABLE WATER SUPPLY FROM AR APPROXED PUBLIC MATER SUITED.

3. NO ON-STE WASHERAUR OUPOSAL SYSTEM MAY BE SUSTRILLD WHEN IND FIRST CY-PRIVATE WINER WILL HOM MAY AN ON-SITE INSURANCE UNPOSAL SYSTEM BE SOURCED WIND THE FEET OF A PAGE OF MINER WILL.

A. NO CONSTRUCTION MAY SECON ON ANY LOT IN THE SESSIONNESS WITE. PLANS FOR THE PRIVATE ON-SITE WISSESSIAM DESPISED, SYSTEM ARE SUMMETED AND APPROXICE BY NEC CAMPAILL COUNTY ON-SITE SECTIONERS PROCESS.

S. WEST RESIDENCE AND DEGREEABLE BY SR CALDWELL COUNTY ON-SITE WASTENBLING PROGRAM AND ARE LOT COMPANY.

ENDREL COUNTY, DIRECTOR OF BANKATON

#### HETES AND BOLLIDS DESCRIPTION:

BEING A 11804 ACRES TRACT OF LAWD LYING AND STRAED IN CASTROLL CREMITY, TEXAS, BANG 11820 ACRES TRACT SONG CUTY OF AND FORMING A PART OF PERSONS OF WILLIAM BANGES BRIVEL, ARSTRONG TO, 48 CHESPELL COUNTY TRACES SONG LIGHT ACRES ACRES TRACT EDITION OF OF AND TOWNING A PART OF POWERS OF A CHILD STAND TOWNING OF A CHILD AND SELL OF ACCUSED AND SELLOW SELLOW ADDRESS OF ACCUSED AND SELLOW ADDRESS TRACT SECURIOR SERVICES AND SELLOW ASSETT ACCUSED AND SELLOW ADDRESS AND SELLOW ADDRESS TRACT SECURIOR SERVICES AND SELLOW ASSETT ACCUSED.

COMMENCING AT A CONCRETE MOMEMBRY, FOR AN ABORN COPMER OF THE EACH SUBSECTION ACRES MICE
TRACT, TAMES BEING THE EAST COURSE OF A CALLED 13.762 ACRES TRACT CHECKED IN A THROUGHT COCCUS WITH MINES PARTY FOR CONTROL TO A CONTROL CONTROL THE CONTROL AND GREEN THOSE OF CALSONS SECTION, RECORDED IN TEXTAMERICAL TAME, SECTION OF CALSONS CONTROL COUNTRY, TEXAS,
SAME SEMAN A POINT ON THE APPROPRIES TOUTHWEST SHORT-OF-UNITY OF OTTORIS SHORT,

THERMS IN SPECIFIC WALKING THE HOST-HEAST LIME OF THE SAME BLOOD ACRES STORE THACT, SAME BLOOD ACROSS THE HOST-HEAST LIME OF THE MAD LIVES ACRES RECTOR THACE, SAME BESTS ACROSS THE APPRAISE SOUTHERS. THOST-OF-HEN'S LIKE OF THOSE ROAD, A GENERACY OF THE TO A 1/A-HOLD HOLD ROOD FOUND, FOR THE EAST CORNER OF THE HOREM DESIGNED THACT AND THE POINT OF RECORDING

THENCE S SETTING IF ACRESS THE SAID DRICKD ACRES INTO TRACT, SAIR BEING ALONG BIE NORTHWEST LIFE OF THE SAID 13.702 ACRES RECTUR BOACT, BY A PUBLIC ON THE HOSTIFEAST LIFE OF A CALLED TLATE AGREE TRACT DESCRIPTION OF A THOMBASTY DEED WITH VENDOUTS (THE PRINT DARKET WITH A WARD CAM, WHITE TO STACKEY WHORLED SAGRET AND DARK ILL, EXCEPTIVE ADDRESS OF RECORDER OF THE OFFICIAL RECORDED OF CHARBELL COUNTY, TOUS, A DESTRUCT OF TROOLS PRET TO A 1/2-decil mion fact provide, por the SUDIC CONTROL OF THE MERSON DESCRIPTION.

THERET IN JUTIE'S ' ACROSS WE SAID BOODS ADRES BYDE TRACT, SAME MEMO ALCOH WAS REALLY OF THE SAID SLASS ADRESS SACRED TRACT, A DESTRICT OF 0.425 FELL 90 A 1/2-Month Computer of 0.425 FELL 90 A 1/2-Month Computer of 0.025 FELL

THEMES IN ACCOUNTS: A CARREST THE SAID RELEASE RELEASE THACK, THAT BETT ALONG AN ROUGH STATISHEST THE OF THE SAID TILAS ACRES SLOWEN THACK, A DISTRICT OF TENANS FOLL TO A 1/2-465/ CAPTER HER RED SEL FOR A CONNER OF THE HEREST DECEMBED THACK,

THEMEX IN TYTHYOU'S ACROSS THE SHEE BLOOD ACRES MINDS WART, SHAP BERNU ALONG AN INDUST SECUREDIST LINE OF THE SAD IT AND ACRES SCIONIN THAT, A DISTANCE OF SLOOP FEXT TO A 1/2-book ment stop follow, for the control of the control of the control of the

DEDICE S SPOTSO" E ALONG THE NOTIFICAST USE OF THE SHO SELECT ADMES HITE THACT, SHE BEEN ADMINISTRE APPROPRI SOUTHERST HEAT-OF-SILVENC OF TOWER BOAR, A RESINENCE OF DELICE PRET, TO THE PORT AND FLACE OF SECONDIC, SHO THACK COTTORNOUS INDIA ACCESS OF LANS, ANDE

LAND PLAT CP 2023XX

SUBDIVISION PLAT ESTABLISHING

#### SAGE HILLS ESTATES SUBDIVISION

BEING A TOTAL OF 13.82 ACRES TRACT OF LAND OUT OF WILLIAM BARBER SURVEY No. A-47, IN CALDWELL COUNTY, TEXAS.



RIO DELTA ENGINEERING



CURVE TABLE Term 2 (regil | Regil | State | State | State | Regil | Regil

#### STATE OF TEXAS

A STATE OF THE STA

ACRE CHICAGO, STA. 100

#### STATE OF TEXAS

OPEN CHEST MY MAD AND MEN, OF OTHER THE ....

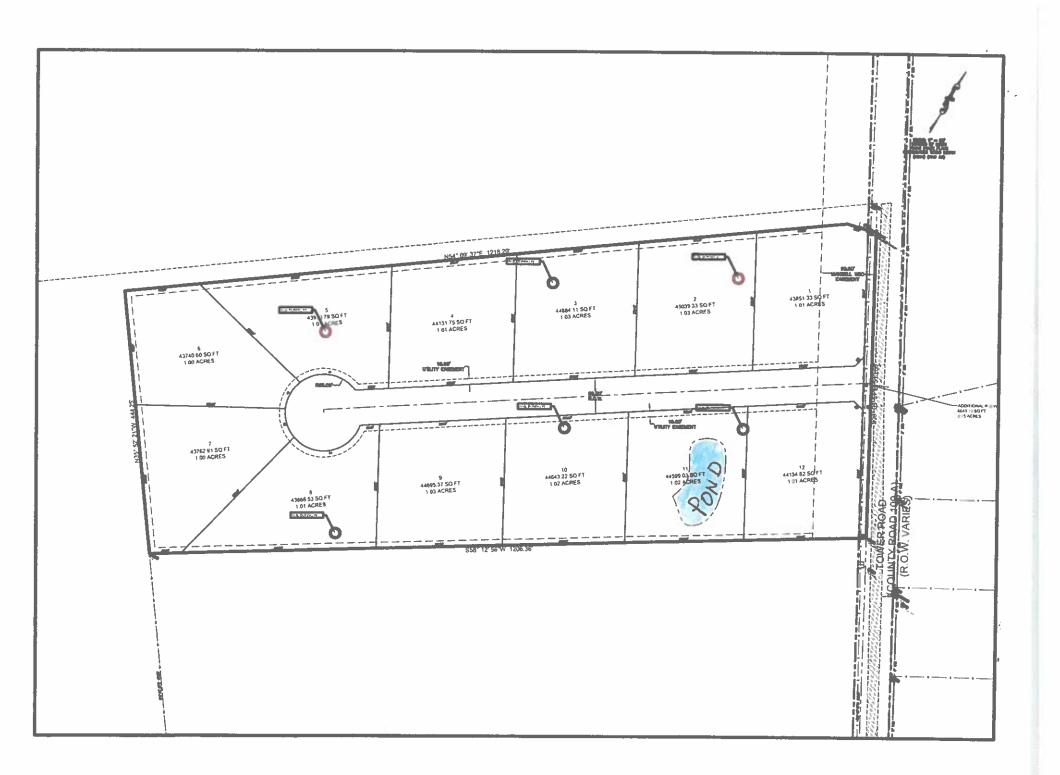
STATE OF THE BY AND PUR BE

#### 

#### COLUMN OF CHILDREN

COMMANDATION CONTROL OF MAN PAR CHARMA COUNTY TO SELECT AND THE CHARMA COUNTY TO THE CONTROL OF THE COUNTY TO THE COUNTY THE COUNTY

CALENDAL COUNTY CLERK



	Signature_	GAR WE	11/1/100	S 8638	
	DEPTH	ING NUMBER: TEXTURAL CLASS	EVIDENCE OF GROUNDWATER	RESTRICTIVE HORIZON	OBSERVATIONS/COMMENTS
		W	None	No	DANKGRAY CLAY WITH NO GRAVEL OF EVILENCE OF groundward
48"	V		1/020	11	
Ø"		I	Nore	No	TANCLAY With no gravefor Evidence of grownluster

	Signature_	ING NUMBER:	2		
	DEPTH	TEXTURAL CLASS	EVIDENCE OF GROUNDWATER	RESTRICTIVE HORIZON	OBSERVATIONS/COMMENTS
38"		TV	None	No	TAN Clay with No evidence of grownwater or grav
		II	Nove	No	TAN Clay with Ca CO3 deposits No gravel or gravelwarer evidence observed
Lu					grewlusser Evisione

	PROPERT	LUATOR: Brian I	ee locator map on survey p	DRAINFIELD EXC. lat (Sage Hills Estates S 8638	AVATION DEPTH: N/A—Subdivision review s Subdivision)
		ING NUMBER:	3		
	DEPTH	TEXTURAL CLASS	EVIDENCE OF GROUNDWATER	RESTRICTIVE HORIZON	OBSERVATIONS/COMMENTS
26"		10	usine	No	DARK GRAY CLAY NO GRAVE ( OF Growawater evilence Observed
		TV	Morse	No	Yellowish Gray Clay Nogravelor grandwater observed
Cot "	V				

	PROPERT SITE EVA Signature	LUATOR: Brian I	ee locator map on survey p	DRAINFIELD EXC. lat (Sage Hills Estates ) 8638	AVATION DEPTH: N/A—Subdivision review s Subdivision)
	SOIL BOR	NG NUMBER: 4	EVIDENCE OF	RESTRICTIVE	OBSERVATIONS/COMMENTS
		CLASS	GROUNDWATER	HORIZON	
		1	None	No	Black Clay with 10% graved graved greater than 2mm). No evidence of Groundwater
	1	W	Nove	No	light TAN C/44 with Job 96 Gravel Gravel greater than JMM) No evidence of Growdwater
60"	V				Medidence

	PROPERT SITE EVA Signature_	LUATOR: Brian I	Wendland R.S	DRAINFIELD EXCA lat (Sage Hills Estates S 8638	AVATION DEPTH: N/A—Subdivision review s Subdivision)
	SOIL BOR	ING NUMBER: : TEXTURAL CLASS	EVIDENCE OF GROUNDWATER	RESTRICTIVE HORIZON	OBSERVATIONS/COMMENTS
34"		11/	Nove	No	Black Clay with no Grand or grownewster Observed
605"		IV	None	No	Vellowish GRAY Clay Nogravelor growdwarer observed
		2 4 500			

	Signature_	LUAROR: Brian K	Woulder /	S 8638	
	SOIL BOR DEPTH	ING NUMBER: 6 TEXTURAL	EVIDENCE OF	RESTRICTIVE	OBSERVATIONS/COMMENTS
18"	1	CLASS	NO NO Observed	HORIZON	DATK Gray Clay with No gravel or gravelunter Observed
AD"		TV	None Observed	No	DATK TAN Clay No grand or grownwher observed

Through Tax Year 2022

#### TAX CERTIFICATE

Certificate # 7205

Issued By:

Caldwell County Appraisal District 211 Bufkin Ln. P.O. Box 900 Lockhart, TX 78644

Owner ID: 237679 1839 GROUP LLC 305 RAILROAD STE 100 BUDA, TX 78610-3448 100.00%

Property Information
Property ID: 118870 Geo ID: 0200048-103-110-10
Legal Acres: 13.8250

Legal Desc: A048 BARBER, WILLIAM, ACRES 13.825 Situs: 595 TOWER RD LOCKHART, TX 78644

D8A: Exemptions:

For Entities	Value Informa	ition
Caldwell County Caldwell County ESD #3 Farm to Market Road FLORES FELICIANO ESTATE Lockhart ISD Plum Creek Conservation District Plum Creek Underground Water	Improvement HS: Improvement NHS: Land HS: Land NHS: Productivity Market: Productivity Use: Assessed Value	0 0 0 0 240,370 1,330 1,330

Property is receiving Ag Use

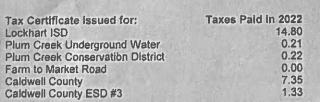
#### **Current/Delinquent Taxes**

This is to certify that, after a careful check of the tax records of this office, the following delinquent taxes, penalties, interest and any known costs and expenses as provided by Tax Code §33.48, are due on the described property for the following taxing unit(s):

Year Entity	Taxable	Tax Due	Disc./P&i	Attorney Fee	Total Due
Totals:		0.00	0.00	0.00	0.00

Effective Date: 08/28/2023 Total Due if paid by: 08/31/2023

0.00



POSSIBLE ROLLBACK

if applicable, the above-described property has/is receiving special appraisal based on its use, and additional rollback taxes may become due based on the provisions of the special appraisal (Comptroller Rule 9.3040) or property omitted from the appraisal roll as described under Tax Code Section 25.21 is not included in this certificate [Tax Code Section 31.08(b)].

Pursuant to Tax Code Section 31.08, if a person transfers property accompanied by a tax certificate that erroneously indicates that no delinquent taxes, penalties or interest are due a taxing unit on the property or that fails to include property because of its omission from an appraisal roll, the unit's tax lien on the property is extinguished and the purchaser of the property is absolved of liability to the unit for delinquent taxes, penalties or interest on the property or for taxes based on omitted property. The person who was liable for the tax for the year the tax was imposed or the property was omitted remains personally liable for the tax and for any penalties or interest.

A tax certificate issued through fraud or collusion is vold.

This certificate does not clear abuse of granted exemptions as defined in Section 11.43 Paragraph(1) of the Texas Property Tax Code.

May Be Subject to Court Costs if Sult is Pending

Date of Issue: Requested By: Fee Amount: 08/28/2023 1839 GROUP LLC

Fee Amount: 10.00

Signature of Authorized Officer of Collecting Office

Page 1

## **Caldwell County Agenda Item**

**AGENDA DATE:** January 23, 2024

**Type of Agenda Item:** Bond

**Subject:** To approve the construction bond in the amount of

\$1,463,356.73 for Lively Stone Subdivision, Phase 13.

**Costs:** \$0.00

**Agenda Speakers:** Judge Haden/Commissioner Thomas/Donald Leclerc

Backup Materials: Attached

**Total # of Pages:** 3



MERCHANTS NATIONAL BONDING, INC. P.O. BOX 14498. DES MOINES, IOWA 50306-3498 PHONE: (800) 678-8171 FAX: (515) 243-3854

	20BDIAI2ION BOND	Dand No. 400004005
KNOW ALL PERSONS BY TH	HESE PRESENTS:	Bond No. <u>100264905</u>
THAT we, Lively Stone Investme	ents, LLC	
•		(hereinafter called
the Surety) are held and firmly box	und unto the <u>Hoppy Haden, Caldwel</u>	l County Judge
as Obligee, in the penal sum of		
One Million Four Hundred Sixty-Th	nree Thousand Three Hundred Fifty-	Six and 73/100
be made, the Principal herein firm	ly binds himself (themselves), their h lf, its successors, assigns, execute	yment of which sum well and truly to eirs, executors, and administrators, ors and administrators, jointly and
	IS OBLIGATION IS SUCH, THAT, w	hereas the above bounden Principal
is platting certain lots entitled Live	ly Stone Phase 1 of 4	
being an official plat lying within the	· · · · · · · · · · · · · · · · · · ·	
County of <u>Caldwell</u>	, State ofTexas	100
WHEREAS, the above bour improvements:	nden Principal has agreed with	the Obligee to install the following
Lively Stone Phase 1 - Site,	Drainage, Erosion Control	
,		
ALL such improvements to be the Obligee.	e completed in accordance with an a	agreement between the Principal and
_		
shall satisfy all claims and dema Obligee from all costs and dam reimburse and repay the Obligee	nds incurred for same, and shall fu ages which it may suffer by reason	n according to the terms thereof, and lly indemnify and save harmless the n of failure to do so and shall fully may incur in making good any such remain in full force and effect.
-	e hereunto set our hands and seals this	
	, 20 <u>23</u>	1 86 57 1
ady of Boothise.		
5, 9 T. C. S. S. S.	Lively Otens Investment III O	
	Lively Stone Investments, LLC	
	_	Principal
	Ву ————	
6 mm 7 22	Merchants National Bonding	Ine.
3249	4 Among	
CON 0303 (2/15)	By Yamillec Ramos, Attorney-in-F	inet .
and a strong (are they	arrivec Ramos, Attorney-in-F	acı



Know All Persons By These Presents, that MERCHANTS BONDING COMPANY (MUTUAL) and MERCHANTS NATIONAL BONDING, INC., both being corporations of the State of Iowa, d/b/a Merchants National Indemnity Company (in California only) (herein collectively called the "Companies") do hereby make, constitute and appoint, individually,

Blaine Allen, Brady K Cox, Brent Baldwin; Brock Baldwin; Chandler Nazzal, Cynthia A Alford; John A Aboumrad; Keith Rogers; Kristen Ortiz; Lorena Gutierrez; Michael B Hill; Neira Hernandez; Russ Frenzel; Samuel Freireich; Sylvia Thomas; Veronica Ramos; William D Baldwin; Yamillec Ramos

their true and lawful Attorney(s)-in-Fact, to sign its name as surety(ies) and to execute, seal and acknowledge any and all bonds, undertakings, contracts and other written instruments in the nature thereof, on behalf of the Companies in their business of guaranteeing the fidelity of persons, guaranteeing the performance of contracts and executing or guaranteeing bonds and undertakings required or permitted in any actions or proceedings allowed by law.

This Power-of-Attorney is granted and is signed and sealed by facsimile under and by authority of the following By-Laws adopted by the Board of Directors of Merchants Bonding Company (Mutual) on April 23, 2011 and amended August 14, 2015 and adopted by the Board of Directors of Merchants National Bonding, Inc., on October 16, 2015.

"The President, Secretary, Treasurer, or any Assistant Treasurer or any Assistant Secretary or any Vice President shall have power and authority to appoint Attorneys-in-Fact, and to authorize them to execute on behalf of the Company, and attach the seal of the Company thereto, bonds and undertakings, recognizances, contracts of indemnity and other writings obligatory in the nature thereof."

"The signature of any authorized officer and the seal of the Company may be affixed by facsimile or electronic transmission to any Power of Attorney or Certification thereof authorizing the execution and delivery of any bond, undertaking, recognizance, or other suretyship obligations of the Company, and such signature and seal when so used shall have the same force and effect as though manually fixed."

In connection with obligations in favor of the Florida Department of Transportation only, it is agreed that the power and aut hority hereby given to the Attorney-in-Fact includes any and all consents for the release of retained percentages and/or final estimates on engineering and construction contracts required by the State of Florida Department of Transportation. It is fully understood that consenting to the State of Florida Department of Transportation making payment of the final estimate to the Contractor and/or its assignee, shall not relieve this surety company of any of its obligations under its bond.

In connection with obligations in favor of the Kentucky Department of Highways only, it is agreed that the power and authority hereby given to the Attorney-in-Fact cannot be modified or revoked unless prior written personal notice of such intent has been given to the Commissioner-Department of Highways of the Commonwealth of Kentucky at least thirty (30) days prior to the modification or revocation.

In Witness Whereof, the Companies have caused this instrument to be signed and sealed this 23rd day of January , 2023 .

TIONA/ BOUNG COM NO RPO A 1933

MERCHANTS BONDING COMPANY (MUTUAL)
MERCHANTS NATIONAL BONDING, INC.
d/b/a MERCHANTS NATIONAL INDEMNITY COMPANY

President

STATE OF IOWA COUNTY OF DALLAS ss.

On this 23rd day of January 2023 , before me appeared Larry Taylor, to me personally known, who being by me duly sworn did say that he is President of MERCHANTS BONDING COMPANY (MUTUAL) and MERCHANTS NATIONAL BONDING, INC.; and that the seals affixed to the foregoing instrument are the Corporate Seals of the Companies; and that the said instrument was signed and sealed in behalf of the Companies by authority of their respective Boards of Directors.

Kim Lee
Commission Number 702737
My Commission Expires
April 14, 2024

Notary Public

(Expiration of notary's commission does not invalidate this instrument)

I, William Warner, Jr., Secretary of MERCHANTS BONDING COMPANY (MUTUAL) and MERCHANTS NATIONAL BONDING, INC., do hereby certify that the above and foregoing is a true and correct copy of the POWER-OF-ATTORNEY executed by said Companies, which is still in full force and effect and has not been amended or revoked.

In Wilness Whereof, I have hereunto set my hand and affixed the seal of the Companies on this 12th day of December , 2023 .



William Marner Js.



MERCHANTS BONDING COMPANY (MUTUAL) • MERCHANTS NATIONAL BONDING, INC. 2100 FLEUR DRIVE · DES MOINES, IOWA 50321-1158 · (800) 678-8171 · (515) 243-3854 FAX

### IMPORTANT NOTICE

To obtain information or make a complaint:

You may contact your insurance agent at the telephone number provided by your insurance agent.

You may call

Merchants Bonding Company (Mutual) toll-free telephone number for information or to make a

complaint at:

1-800-678-8171

You may contact the Texas Department of Insurance to obtain information on companies, coverages, rights or complaints at:

1-800-252-3439

You may write the Texas Department of Insurance at:

P. O. Box 149104 Austin, TX 78714-9104 Fax: (512) 475-1771

Web: http://www.tdj.state.tx.us

E-mail: ConsumerProtection@tdi.texas.gov

PREMIUM AND CLAIM DISPUTES: Should you have a dispute concerning your premium or about a claim you should contact the agent first. If the dispute is not resolved, you may contact the Texas Department of Insurance.

ATTACH THIS NOTICE TO YOUR POLICY: This notice is for information only and does not become a part or condition of the attached document.

#### **Caldwell County Agenda Item**

**AGENDA DATE:** January 23, 2024

**Type of Agenda Item:** Subdivision

**Subject:** To approve the Final Plat for Sandy Creek Estates consisting of

8 residential lots on approximately 27.410 acres located on

Sandy Creek Road.

**Costs:** \$0.00

**Agenda Speakers:** Commissioner Thomas/Kasi Miles

**Backup Materials:** Attached

Total # of Pages: 22



7401B Highway 71 West, Suite 160 Austin, TX 78735

Office: 512.583.2600 Fax: 800.587.2817

Doucetengineers.com

January 2, 2024

Kasi Miles Caldwell County 1700 FM 2720 Lockhart, Texas 78644

Re: Sandy Creek Final Plat

Project No. 1911-245-02

Dear Ms. Miles,

Doucet has completed our review of the final plat application for Sandy Creek Subdivision, a 8-lot subdivision of a +/-8.911 acres located at 1840 Sandy Creek Road, Dale, Texas 78616. The subdivision will be served by OSSF and water provided by Individual Wells.

The final plat appears to be in general conformance with the rules and regulations of Caldwell County. Therefore, we recommend placing the plat on the Commissioners Court agenda for consideration.

It is our pleasure to be of assistance to the County on this project.

#### Kimberly Johnson-Hopkins

Kimberly Johnson-Hopkins Planner, Land Development

TBPE Firm # 3937
State of Texas Surveying Firm Certification # 10105800

#### LEGAL DESCRIPTION

#### SANDY CREEK ROAD SUBDIVISION PHASE 1 - FINAL PLAT CALDWELL COUNTY, TEXAS

FIFLD NOTES FOR A TRACT OF LAND CONTAINING 8.408 ACRE TRACT NET (366,270 SQUARE FEET)
8.911 ACRE TRACT GROSS (388,171 SQUARE FEET)

A 8.911 ACRE GROSS (388.171.09 SQUARE FEET) TRACT OF LAND SITUATED IN THE ISAAC ALLEN SURVEY, ABSTRACT NUMBER 29. THE A BUT INCHE WICKS (1886) (TILDO SOUR E TELL) INCLL OF LIVING STUDIES IN THE EXAMPLE SOURCE, MASTRICH MOMBER MS, IN STEPHEN GOODWAN, SURVEY, MADERE Z. ABSTRACT, NUMBER 111, MULM LECTO, SURVEY, ABSTRACT, MUMBER 325 AND THE AMES I GORMAN SURVEY, MSCTOCKTON MUMBER 114 IN OLDWELL COUNTY, TEMS, SHID, 8.911—ACRE GROSS TRACT, BOX A PORTION OF A 27-434 ADER TROCKTON OF THE MOMENT AND AND SERVEY AND SERVEY A PORTION OF A SOLODO ACRE TRACT AS COWEYED TO GLEMEN WITH SURVEY SERVEY AND SERVEY AND SERVEY AND SERVEY AS ADDRESS TRACT, BOX COWEYED TO LIK CLEMENTS AND JUNE CLEMENTS BY MARRANTY DEED WITH MEMORYS LIKEN AS RECORDED IN VOLUME 248, PAGE 624, A REFERENCED IN A BOUNDARY LINE AGREEMENT AND SPECIAL WARRANTY DEED BETWEEN HENRY L. PAYTON AND JUNE CLEMMENTS AS RECORDED IN VOLUME 387, PAGE 90, ALL OF THE OFFICIAL PUBLIC RECORDS OF CALDWELL COUNTY, TEXAS, SAID 8.911 ACRE GROSS (388,171 SQUARE FEET) TRACT OF LAND BEING MORE PARTICULARLY DESCRIBED AS FOLLOWS:

NG AT A FOUND 1/2" IRON ROD ON THE SOUTHEAST RIGHT OF WAY LINE OF COUNTY ROAD NUMBER 168 (ALSO KNOWN AS SANDY CREEK ROAD) REING ROTH THE NORTH CORNER OF THE AROVE MENTIONED ROLINDARY LINE AGREEMENT AND OF SAID 50 000 ACRE TRACT AND BEING THE WEST CORNER OF SAID OF THE HEREIN DESCRIBED TRACT;

THENCE, WITH A SOUTHEASTERLY AND A SOUTHWESTERLY RIGHT OF WAY LINES OF SAID SANDY CREEK ROAD, BEING A NORTHWESTERLY AND A NORTHEASTERLY BOUNDARY OF THE HEREIN DESCRIBED TRACT, THE FOLLOWING FIVE (5) COURSES:

- (1) NORTH 28'03'01" EAST, A DISTANCE OF 301.63 FEET TO A FOUND 5" DIAMETER TREATED FENCE POST;
- (2) NORTH 40'06'53" EAST, A DISTANCE OF 31.57 FEET TO A FOUND 5" DIAMETER TREATED FENCE POST:
- (3) NORTH 49'42'10' EAST, A DISTANCE OF 30.82 FEET TO A FOUND 5' DIAMETER TREATED FENCE POST;
- (4) NORTH 75'28'01' EAST, A DISTANCE OF 11.80 FEET TO A FOUND 5' DIAMETER TREATED FENCE POST, AND BEING THE NORTH
- (5) SOUTH 46'41'39" EAST, A DISTANCE OF 1,248.14 FEET TO A FOUND 1/2" IRON ROD, BEING AN ANGLE POINT IN THE HEREIN

THENCE, WITH A SOUTHEASTERLY RIGHT OF WAY LINE OF SAID SANDY CREEK ROAD, BEING A NORTHWESTERLY BOUNDARY OF THE HEREIN DESCRIBED TRACT, THE FOLLOWING THREE (3) COURSES:

- (1) SOUTH 66'47'50"EAST, A DISTANCE OF 122.90 FEET TO A FOUND 1/2" IRON ROD WITH A PINK PLASTIC CAP STAMPED "HINKLE", BEING AN ANGLE POINT IN THE HEREIN DESCRIBED TRACT;
- (2) NORTH 61'47'55' EAST, A DISTANCE OF 64.79 FEET TO A FOUND 1/2" IRON ROD, BEING AN ANGLE POINT IN THE HEREIN

BEING A WEST CORNER OF A 25.133 ACRE TRACT AS CONVEYED TO ANN LUMLEY AND MICHAEL LUMLEY, WIFE AND HUSBAND BY WARRANTY DEED WITH VENDOR'S LIEN AS RECORDED IN DOCUMENT NUMBER 2016005931 OF THE OFFICIAL PUBLIC RECORDS OF CALDWELL COUNTY, TEXAS, AND BEING THE NORTH CORNER OF THE HEREIN DESCRIBED TRACT;

THENCE, LEAVING THE SOUTHEASTERLY RIGHT OF WAY LINE OF SAID SANDY CREEK ROAD, WITH THE SOUTHWESTERLY BOUNDARY OF SAID 28.133 ACRE TRACT, BEING A NORTHEASTERLY MID A SOUTHEASTERLY BOUNDARY OF THE HEREIN DESCRIBED TRACT, SOUTH 4822/30 EST, DASTANCE OF 10.01 FEET TO A 55° J6/8" RION ROD WITH AN ORANGE PLASTIC CAP STAMPED TAG 10194593" BEING THE EAST CORNER OF THE HEREIN DESCRIBED TRACT;

THENCE, LEAVING THE SOUTHWESTERLY BOUNDARY OF SAID 25.133 ACRE TRACT, OVER AND ACROSS SAID 27.434 ACRE TRACT, THE

- (1) SOUTH 44'23'07" WEST, A DISTANCE OF 225.07 FEET TO A SET 5/8" IRON ROD WITH AN ORANGE PLASTIC CAP STAMPED "TAG 10194593" BEING AN ANGLE POINT IN THE HEREIN DESCRIBED TRACT:
- (2) SOUTH 61'47'55" WEST, A DISTANCE OF 71.14 FEET TO A SET 5/8" IRON ROD SET IN 18" CONCRETE WITH AN ORANGE PLASTIC CAP STAMPED "TAG 10194593" BEING AN ANGLE POINT OF THE HEREIN DESCRIBED TRACT;
- (3) NORTH 66'47'50' WEST, A DISTANCE OF 129.18 FEET TO A SET 5/8" IRON ROD WITH AN ORANGE PLASTIC CAP STAMPED "TAG
- 10194593" BEING AN ANGLE POINT OF THE HEREIN DESCRIBED TRACT; (4) NORTH 46'41'39' WEST. A DISTANCE OF 152.40 FEET TO A SET 5/8" IRON ROD WITH AN ORANGE PLASTIC CAP STAMPED "TAG
- 10194593" BEING AN INTERIOR CORNER IN THE HEREIN DESCRIBED TRACT;
- (5) SOUTH 43"18'28" WEST. A DISTANCE OF 370.15 FEET TO A SET 5/8" IRON ROD WITH AN ORANGE PLASTIC CAP STAMPED "TAG 10194593" ON THE AFOREMENTIONED ROUNDARY LINE AGREEMENT, BEING THE SOUTH CORNER OF THE HEREIN DESCRIBED TRACE-THENCE, WITH THE AFOREMENTIONED BOUNDARY LINE AGREEMENT, BEING THE SOUTHWESTERLY BOUNDARY OF THE HEREIN DESCRIBED TRACT THE FOLLOWING FOUR (4) COURSES:
- (1) NORTH 43'29'29' WEST, A DISTANCE OF 293.67 FEET TO A FOUND 1/2" IRON ROD WITH A PINK PLASTIC CAP STAMPED "HINKLE", BEING AN ANGLE POINT IN THE HEREIN DESCRIBED TRACT;
- (2) NORTH 46"43"50" WEST, A DISTANCE OF 364.82 FEET TO A FOUND 1/2" IRON ROD WITH A PINK PLASTIC CAP STAMPED "HINKLE". BEING AN ANGLE POINT IN THE HEREIN DESCRIBED TRACT;
- (3) NORTH 22'13'50' WEST. A DISTANCE OF 137.13 FEET TO A FOUND 1/2' IRON ROD WITH A PINK PLASTIC CAP STAMPED "HINKLE". BEING AN INTERIOR ANGLE POINT IN THE HEREIN DESCRIBED TRACT;
- (4) NORTH 59'39'01" WEST, A DISTANCE OF 249.59 FEET TO THE POINT OF BEGINNING, CONTAINING 8.911 ACRE GROSS TRACT
- NOTE: BASIS OF BEARING WAS ESTABLISHED FROM THE STATE PLANE COORDINATE SYSTEM, NORTH AMERICAN DATUM OF 1983, TEXAS SOUTH CENTRAL ZONE. A PLAT OF SAME DATE WAS PREPARED FOR THIS DESCRIPTION.

CIVIL ENGINEER

DOUG FRANKLIN THE ALTUM GROUP 10421 GULFDALE STREET SAN ANTONIO, TX 78216 PHONE: (210) 964-4495 EMAIL: DOUG.FRANKLIN@THEALTUMGROUP.COM

#### SURVEYOR

RICK LANTIS THE ALTUM GROUP 10421 GULFDALE STREET SAN ANTONIO, TX 78216 PHONE: (210) 964-4495 EMAIL: RICK.LANTIS@THEALTUMGROUP.COM

#### OWNER/DEVELOPER

GREG GIBSON 16759 MARSALA SPRINGS ROAD ROUND ROCK, TEXAS 78681 PHONE: (512) 423-8264 EMAIL: DIRECTEFFECTHOMES@GMAIL.COM

STATE OF TEXAS

I, BROOKS D. FRANKLIN, DO HEREBY CERTIFY THAT THE STREET AND DRAINAGE DESIGN, AS SHOWN HEREON, COMPLIES WITH THE DRAINAGE DESIGN, AS SHOWN HEREON, COMPLES WITH THE SUBDIVISION REGULATIONS FOR CALDWELL COUNTY, AND THAT THE 100 YEAR FLOOD PLAIN IS AS SHOWN AND WILL BE CONTAINED WITHIN THE DRAINAGE EASEMENTS, AS SHOWN HEREON.

BROOKS D. FRANKLIN P.E. NO. 139072 10421 GULFDALE STREET TEXAS FIRM NO. F-22130

COUNTY OF CALOWELL

I, RICHARD G. LANTIS, DO HEREBY CERTIFY THAT I PREPARED THIS PLAT FROM AN ACTUAL AND ACCUPATE ON-THE-GROUND SURVEY OF THE LAND, AND THAT THE COMPREM MONIMENTS SHOWN WERE PROPERLY PLACED, UNDER MY PERSONAL SUPERVISION, IN COUNTY, TEXAS.

RICHARD G LANTIS DATE

REGISTERED PROFESSIONAL LAND SURVEYOR 10421 GULFDALE STREET SAN ANTONIO. TX 78216

STATE OF TEXAS COUNTY OF CALDWELL

KNOW ALL MEN BY THESE PRESENTS

THAT GREG GIBSON, OWNER OF A 27,410 ACRE GROSS (1.193,960 SQUARE FEET) TRACT OF LAND SITUATED IN THE ISAAC ALLEN SURVEY, ABSTRACT NUMBER 29, THE STEPHEN GOODMAN SURVEY NUMBER 2, ABSTRACT NUMBER 114 AND THE WILLIAM LEECH SURVEY ABSTRACT NUMBER 23,5 IN CALDWELL COUNTY, TEXAS, SAID 27.410—ACRE GROSS TRACT, BEING ALL OF A 27.434 ACRE TRACT (DESIGNATED AS TRACT 2) AS CONVEYED TO GIBBY CREEK, LLC. BY GENERAL WARRANTY DEED WITH VENDOR'S LIEN AS RECORDED IN DOCUMENT NUMBER 202126094 AND BEING A PORTION OF A 50.000 ACRE TRACT AS CONVEYED TO L.H. CLEMMENTS AND JUNE CLEMMENTS BY WARRAN DEED WITH VENDOR'S LIEN AS RECORDED IN VOLUME 248, PAGE 624, AS REFERENCED IN A BOUNDARY LINE AGREEMENT AND SPECIAL WARRANTY DEED BETWEEN HENRY L. PAYTON AND JUNE CLEMMENTS AS RECORDED IN VOLUME 387 PAGE 90 ALL OF THE OFFICIAL PURILC RECORDS OF CALDWELL COLINTY 397, PMGE 90, ALL OF THE OFFICIAL PUBLIC RECORDS OF CALIMELL COUNTY, TEXAS, AND WHOSE NAME IS SUBSCRIBED HERETO, HEREBY OEDICATE FOR THE USE OF THE PUBLIC FOREVER ALL STREETS, ALLEYS, PARKS, WATER COURSES, FORMIS, EASEWENTS AND PUBLIC PLACES THEREON SHOWN FOR THE PURPOSE AND CONSIDERATION THEREIN EXPRESSED AND DOES HEREBY SUBDINDE SAID 8.911 ACRE GROSS (388,171 SQUARE FEET) IN ACCORDANCE WITH THE PLAT SHOWN HEREON, TO BE KNOWN AS:

SANDY CREEK ROAD SUBDIVISION PHASE 1 WITNESS MY HAND THIS \_\_\_\_\_\_ DAY OF \_\_\_\_\_, 20\_\_\_ AD. 6759 MARSALA SPRINGS ROAD ROUND ROCK, TEXAS 78681 BEFORE ME, IN AND FOR SAID COUNTY AND STATE, ON THIS DAY PERSONALLY APPEARED GREG GIBSON KNOWN TO ME TO BE THE PERSON WHOSE NAME IS SCRIBED HERETO AND ACKNOWLEDGED THAT HE EXECUTED THE SAME FOR THE

GIVEN UNDER MY HAND AND SEAL OF THIS OFFICE, THIS \_\_\_\_\_ DAY OF

I TERESA RODRIGUEZ COUNTY CLERK IN AND FOR CALDWELL COUNTY TEXAS , TELLES NORTHOUSE COUNTY, TELLES NORTH OF COLUMNIC COUNTY, TELLES ON HEREBY CERTIFY THAT THIS MAP OR PLAT HAS BEEN FULLY PRESENTED AND APPROVED BY THE COMMISSIONERS COURT OF CALDWELL COUNTY, TEXAS ON THE DAY OF ... 20..., TO BE RECORDED IN THE PLAT RECORDS OF CALDWELL COUNTY, TEXAS.

CALDWELL COUNTY CLERK

PURPOSE AND CONSIDERATION HEREIN EYRRESSED

NOTARY PUBLIC IN AND FOR THE STATE OF TEXAS

STATE OF TEXAS

TERESA RODRIGUEZ, COUNTY CLERK IN AND FOR CALDWELL COUNTY, TEXAS 

TERESA RODRIGUEZ CALDWELL COUNTY CLERK WATER SERVICE PROVIDED BY: SHARED WATER WELL SEWER SERVICE PROVIDED BY: INDIVIDUAL ON-SITE SEWAGE FACILITIES ELECTRIC SERVICE PROVIDED BY: BLUEBONNET ELECTRIC COOPERATIVE

- NO COMMERCIAL CONSTRUCTION OR CONSTRUCTION OF RESIDENTIAL HOMES (INCLUDING INSTALLATION OF MOBILE HOMES MAY BEGIN WINTL THE APPLICABLE RESIDENTIAL OR COMMERCIAL DEVELOPMENT PERMIT IS OFFICIAL OR TO THE APPLICABLE JURISDICTION.
- IN ORDER TO PROMOTE SAFE USE OF ROADWAYS AND PRESERVE THE CONDITIONS OF PUBLIC ROADWAYS, NO DRIVEWAY CONSTRUCTED ON ANY LOT WITHIN THIS SUBDIVISION SHALL BE PERMITTED ACCESS ONTO A PUBLICLY DEDICATED ROADWAY UNLESS A DRIVEWAY PERMIT HAS BEEN ISSUED BY THE APPROPRIATE ENTITY HANNIG JURISDICTION OVER THE ROADWAY.

#### DRAINAGE FASEMENTS:

- NO STRUCTURES SHALL BE PERMITTED WITHIN DRAINAGE EASEMENTS EXCEPT:
   O STORM CONTROL STRUCTURES SPECIFICALLY DESIGNED AND APPROVED BY THE REGULATING RODY(IES) OR
- b) FENCES OF OPEN DESIGN TO ALLOW THE FREE FLOW OF WATER.
- EACH OWNER OF ANY PORTION OF THE PROPERTY OVER WHICH A DRAINAGE EASEMENT IS LOCATED SHALL HAVE THE OBLIGATION AND LUBBLITY TO CONTINUOUSLY MANTAIN THE FACILITIES LOCATED ON THAT OWNER'S PROPERTY IN ACCOMMENCE WITH THE REQUIREMENTS OF THE COLUMY AND IN A GOOD AND FUNCTIONING CONDITION, AT THAT OWNERS COST AND EXPENSE. RESPONSIBILITY FOR MAINTAINING IMPROVEMENTS IN THE DRAINAGE FASEMENTS SHOWN HERON IS LOT OWNER (MODIEY MINIATING MEMOREMIS IN THE DIBINATION EASEMENTS SHOWN HERON IS LOT OWNER MODIFY AS APPROPRIATE FOR PLATS VS. SEPRAPET INSTRUMENT EASEMENTS], BLOCKING, FILLING, SEA OBSTRUCTING FLOW, OR ALTERING OF A DIMINISE MISSEMENT IS PROHIBED WITHOUT OF APPROVAL OF TIMELINE REFERENCE TO RELEVANT OFFY IN MISSE AN ETJ, AND OLLOWELL COUNTY. THE COUNTY AND OTHER GOVERNMENTAL AUTHORITIES SHALL HAVE THE RIGHT TO, AND ARE HEREBY GRANTED AN EASEMENT AND RIGHT OF ENTRY TO, INSPECT, MONITOR, AND OTHERWISE ACCESS IN, UPON AND ACROSS ALL DRAINAGE EASEMENTS DEDICATED BY THIS PLAT (MODIFY FOR SEPARATE INSTRUMENT EASEMENTS). IN THE EVENT OF THE FAILURE OF LOT OWNER [EASEMENT OWNER IN THE CASE OF AN EASEMENT] TO MEET ITS OBLIGATIONS UNDER THE PRECEDING PARAGRAPH, THE COUNTY OR OTHER GOVERNMENTAL AUTHORITY SHALL HAVE THE RIGHT TO PERFORM THE OBLICATIONS OF SUCH OWNER AND THE OWNER DEFAULTING IN SUCH OBLIGATION SHALL BE LIABLE AND OBLIGATED FOR THE COSTS AND EXPENSES INCURRED BY THE COUNTY OR
- LOTS WITHIN 300 FEET OF THE FEMA FLOODPLAIN NEED A MINIMUM FINISHED FLOOR ELEVATION 2 FEET ABOVE THE BASE FLOOD ELEVATION.

CALDWELL COLINTY ON-SITE WASTEWATER PROGRAM NOTES:

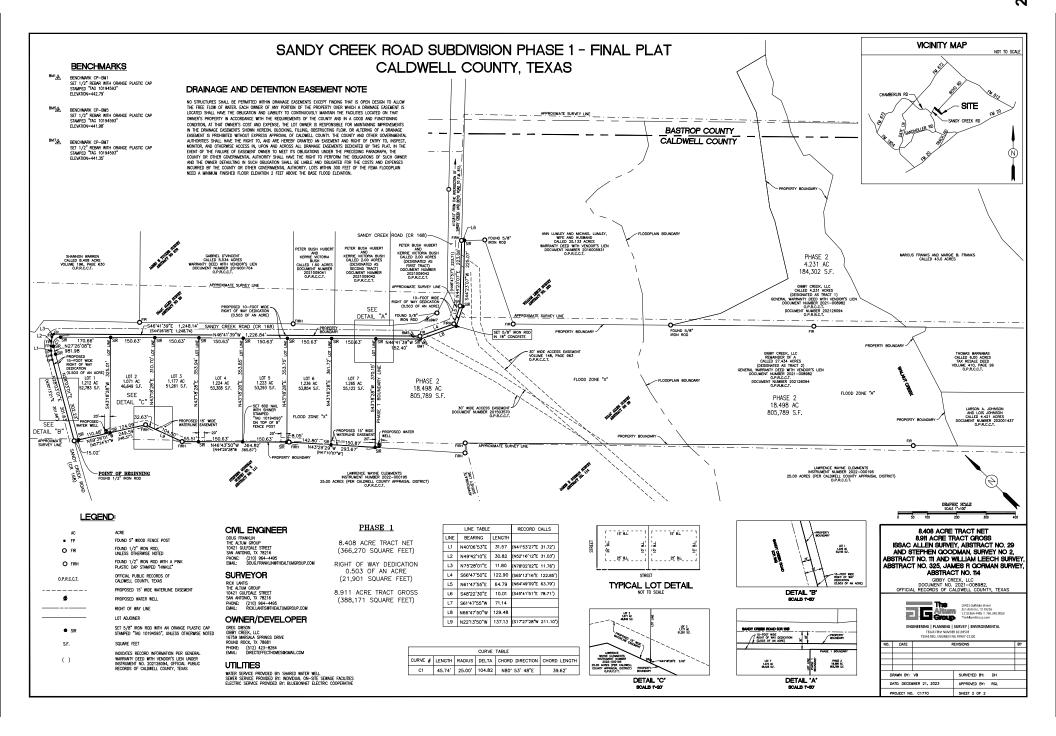
- 1 NO STRUCTURES IN THIS SURDIVISION SHALL BE OCCUPIED UNTIL CONNECTED TO A PUBLIC SEWER NO STRUCTURES IN THIS SOBUNISON STRUCT BE OCCUPIED ONLY CONNECTED TO A PUBLIC SEMI-SYSTEM OF A PRIVATE ON SITE SEWAGE DISPOSAL SYSTEM APPROVED BY THE CALDWELL COUNTY COUNTY ON-SITE WASTEWATER PROGRAM.
- NO STRUCTURE IN THIS SUBDIVISION SHALL BE OCCUPIED UNTIL CONNECTED TO A POTABLE WATER SUPPLY FROM AN APPROVED UBLIC WATER SYSTEM.
- NO ON-SITE WASTEWATER DISPOSAL SYSTEM MAY BE INSTALLED WITHIN 100 FEET OF A PRIVATE WATER WELL NOR AN ON-SITE WASTEWATER DISPOSAL SYSTEM BE INSTALLED WITHIN 150 FEET OF A PUBLIC WATER WELL.
- NO CONSTRUCTION MAY BEGIN ON ANY LOT IN THIS SUBDIVISION UNTIL PLANS FOR THE PRIVATE ON-SITE WASTEWATER DISPOSAL SYSTEM ARE SUBMITTED AND APPROVAL BY THE CALDWELL COUNTY ON-SITE WASTEWATER PROGRAM
- 5. THESE RESTRICTIONS ARE ENFORCEABLE BY THE CALDWELL COUNTY ON-SITE WASTEWATER

KASI MILES	DATE
DIRECTOR OF SANITATION	

8408 ACRE TRACT NET 8.911 ACRE TRACT GROSS ISSAC ALLEN SURVEY, ABSTRACT NO. 29 AND STEPHEN GOODMAN, SURVEY NO 2, ABSTRACT NO. 111 AND WILLIAM LEECH SURVEY, ABSTRACT NO. 325, JAMES R GORMAN SURVEY, ABSTRACT NO. 114 GIBBY CREEK, LLC DOCUMENT NO. 2021-008982, OFFICIAL RECORDS OF CALDWELL COUNTY, TEXAS The

		TEXAS REG. ENGINEER	ING FIRM F-22130	
NO.	DATE	REVISIONS		
DF	ZAWN BY:	VB	SURVEYED BY: DH	
DATE: DECEMBER 21, 2023		IBER 21, 2023	APPROVED BY: RGL	
PF	PROJECT NO. C1770		SHEET 1 OF 2	

Altum San Antonio, TX 78216
GPOUD The Altum Group.com ENGINEERING | DI ANNING | SURVEY | ENVIRONMENTAL



# Caldwell County Development Application



Date Submitted
June 10th, 2022
Type of Application
✓ Preliminary Plat
Final Plat (New)
Short Form Final Plat
Replat Replat
Subdivision Construction Plans
Floodplain
Commercial Development
Application Contacts
1. Owner Information (i.e. Land owner name, address, contact name, phone, email)
Gibby Creek, LLC 16759 Marsala Springs RD, Round Rock, TX-78681 Greg Gibson 512-423-8264 Directeffecthomes@gmail.com
2. Applicant Information (i.e. Developer name, address, contact name, phone, email)
Gibby Creek, LLC - Greg Gibson 16759 Marsala Springs RD, Round Rock, TX-78681 Greg Gibson 512-423-8264 Directeffecthomes@gmail.com

3. Designated Contact (i.e. Person County will coordi Include name, address, contact name, phone, email)	nate with in regards to comments/approvals.
Doug Franklin PO Box 6493 Round Rock, TX 78683 760-851-8832	
4. Consultants (*if applicable)	
Licensed Professional Engineer*:	
Doug Franklin	
Registered Professional Land Surveyor*:	
Doug Frankin	
Registered Sanitarian*:	
Registered Sallitarian .	]
Geoscientists*:	7

# **Application Questionnaire**

Property Address (or approximate location)
1840 Sandy Creek Rd, Dale, TX 78616
Survey Information (Survey/Abstract, Acreage, Recorded Vol/Pg/Instrument):
A029 ALLEN, ISAAC, ACRES 26.567
Parcel Tax ID Number
10533
Caldwell County Precinct Number
Precinct 1
Precinct 2
Precinct 3
Precinct 4
Located in City ETJ:
Yes, City Name:
☑ No
Anticipated source of water in the development
Individual Wells
Rainwater Collection System(s)
From Groundwater
From Surface Water
Water Provider: Shared Well
Anticipated wastewater system in the development
Standard/Conventional On-Site Sewage Facility
Advanced On-Site Sewage Facility
Sewer Provider:
Project Description
Rural residential subdivsion

# **Subdivision Plat Application Questionnaire**

Proposed Name of Subdivision:
Sandy Creek Estates
If application is for a replat (list reason(s) for the replat)
Total Acreage of Subject Property
26.567
Total Proposed Residential Lots
7
Total Proposed Commercial Lots
0
Type of Construction
Single Family Residence
Has Appropriate Application Checklist been attached?
▼ Yes
□ No
Owner's Certification
I hereby certify that I have given permission for the below applicant to submit this Application and to represent me in all matters affecting said Application. The below individual will be known as the "Applicant"
Owner Name: Gibby Creek, LLC Phone Number: 512-423-8264
Applicant Name: Gibby Creek, LLC Phone Number:
Owner Email: Directeffecthopres@gg/ail.com
Owner Signature:
Alahari (

Note:

In addition to the above, owner/applicant also grants limited permission to the project engineer/surveyor, The Altum Group, to make submittals, coordinate with County staff, etc. in an effort to obtain County approval of any submitted applications for the project.

#### FIRST UNITED BANK AND TRUST CO. 88-1132/1119

50010

GIBBY CREEK LLC P.O. BOX 669 ROUND ROCK, TX 78680

07/07/2022

PAY TO THE ORDER OF

Caldwell County

\$ ...1.800.00

One thousand eight hundred and 00/100\*

DOLLARS



Caldwell County 1700 FM 2720 Lockhart, TX 78644

VOID AFTER 90 DAYS



Prelim Plat Intake - Sandy Creek Estates

CALDWELL COUNTY SANITATION DEPT.  1700 FM 2720 LOCKHART, TEXAS 78644 (512) 398-1803	8663 1-8-22
DIO HIDEOARD Dight kindred	Cree estates
AMOUNT OF ACCOUNT  AMOUNT OF ACCOUNT  THIS PAYMENT  BALANCE DUE  CASH  CHECK  CREDIT CARD  BY  MONEY ORDER	Kasi I Miller

# SANDY CREEK ROAD PHASE 1 ISSAC ALLEN SURVEY, ABSTRACT NO. 29 AND STEPHEN GOODMAN SURVEY NO. 2, ABSTRACT NO. 111

**CALDWELL COUNTY, TEXAS** 

# **ENGINEERING SUMMARY REPORT**

PREPARED FOR: GIBBY CREEK, LLC

**PREPARED BY:** 

The **Aitum** Group PO Box 6493 Round Rock, TX 78683 (760) 346-4750

MAY 12, 2022

Prepared Under the Supervision of:

Brooks D. Franklin, PE

P.E. No. 139072

BROOKS DOUGLAS FRANKLIN

9 139072

CENSE DONAL ELIGINATION

F-22130

#### **BACKGROUND**

This Engineering Summary Report was prepared as part of the Preliminary Plat submittal for the proposed Sandy Creek Road Phase 1 Subdivision. The proposed subdivision is approximately 8.77 acres with 7 residential lots, averaging 1.2 acres in size. The project site is located in an unincorporated area of north Caldwell County and near the Caldwell/Bastrop County line. The site is not located within an extra-territorial jurisdiction (EJT) of any municipality.

#### **SITE CHARACTERISTICS**

The existing site is generally rectangular in shape. It is undeveloped with moderate tree coverage. The proposed land plan includes seven (7) residential lots, each with access off existing County Road (CR) 168, also known as Sandy Creek Road. No internal roads are proposed. Phase 1 includes a subdivision of the seven lots, with two of the proposed lots featuring small, existing ponds.

#### **ROADWAYS AND DRAINAGE**

CR 168 abuts the project and will provide access to each lot. The Preliminary Plat does not identify any internal roads. The plat does identify a right-of-way dedication (half-width) to meet the County's standard right-of-way for rural county roads. Said right-of-way dedication was based on a site survey of property abutting CR 168.

Existing ground cover consists of mildly sloping light woods with fair grass cover. The site is divided into two separate drainage areas: Drainage Area 1 = 3.69 and Drainage Area 2 = 5.08 acres. The site is bounded to the north and west by Sandy Creek Road, and to the south and east by undeveloped terrain with sparsely populated dwellings. Drainage Area 1 drains to the south and Drainage Area 2 drains to the east, both generally towards Walnut Creek.

A formal drainage report (or analysis) was performed by The Altum Group for this subdivision. Said report is a "stand-alone" document, but included as part of this summary and the County submittal. The proposed design includes up to 4,000 sf of new impervious cover (residence, paving, etc.) per lot. A Preliminary Drainage Plan identifying the existing and proposed conditions is included as part of the Preliminary Plat submittal.

The project site is not within the 100-year flood limits. The proposed drainage design consists generally of open swales and culverts (if required) at driveways. Based on the proposed land use and our preliminary calculations, it can be shown that the Time of Concentration (Tc) and Runoff Curve Number (CN) will not change significantly under the

developed condition. Therefore, we are not recommending individual or common detention facilities for this subdivision.

Minimal site grading is anticipated during construction, primarily for building pads and driveways, which should reduce additional storm water runoff and maintain the rural feel of the subdivision. Erosion control will be required during construction of each residence.

#### **UTILITIES**

Water will be provided via a shared water well system. Said system is currently being designed by others. There is no public sewer available to serve the project at this time. Therefore, the proposed lots will be served by individual on-site sewage facilities (OSSF). A Facility Planning Report was prepared by WillCo Engineering for this project. Said report is included with this submittal. Finally, electricity will be provided by Bluebonnet Electric Coop which serves most of Caldwell County and has facilities nearby.

# SANDY CREEK ROAD PHASE 1 ISSAC ALLEN SURVEY, ABSTRACT NO. 29 AND STEPHEN GOODMAN SURVEY NO. 2, ABSTRACT NO. 111

**CALDWELL COUNTY, TEXAS** 

### PRELIMINARY HYDROLOGIC SUMMARY REPORT

PREPARED FOR: GIBBY CREEK, LLC

**PREPARED BY:** 

The Altum Group PO Box 6493 Round Rock, TX 78683 (760) 346-4750

MAY 12, 2022

Prepared Under the Supervision of:

Brooks D. Franklin, PE

P.E. No. 139072

BROOKS DOUGLAS FRANKLIN

9 139072

CENSE
CONAL ENGINEERS

F-22130

### PRELIMINARY HYDROLOGIC SUMMARY REPORT

# **TABLE OF CONTENTS:**

- PROJECT DESCRIPTION
- II METHODOLOGY
- III CN AND Tc COMPARISON
- IV HYDROLOGIC SUMMARY TABLE
- V APPENDIX

#### I. PROJECT DESCRIPTION

This summary report includes the drainage calculations for the proposed Sandy Creek Road Phase 1 Subdivision, an 8.77 acre tract with 7 single-family lots, averaging 1.2 acres in size. The project site is located in an unincorporated area of north Caldwell County and near the Caldwell/Bastrop County line. Existing ground cover consists of mildly sloping light woods with fair grass cover. The site is divided into two separate Drainage Areas, with Drainage Area 1 totaling 3.69 acres and Drainage Area 2 totaling 5.08 acres. The site is bounded to the north and west by Sandy Creek Road (CR 168), and to the south and east by undeveloped terrain with sparsely populated dwellings. Drainage Area 1 drains to the south and Drainage Area 2 drains to the east, both generally towards Walnut Creek.

#### II. METHODOLOGY

Site analysis was conducted using the NRCS Method and Technical Release 55 (TR-55) using WinTR-55 software based on topography and boundary data in CAD format generated digitally. Point Precipitation Rainfall totals were obtained from NOAA Atlas 14. Weighted Runoff Curve Numbers (CN) and Time of Concentration (Tc) values were calculated using WinTR-55 software.

On-site soil consists of Crockett Gravelly Sandy Loam (CgC) and Crockett Fine Sandy Loam (CfB) which are both classified as Hydrologic Soil Group D. The project site is subject to Rainfall Distribution Type II based on NRCS map data.

#### III. CN AND Tc COMPARISON

Based on the size of the size of the on-site drainage areas and low density type of proposed use, it can be shown that the Time of Concentration (Tc) and Runoff Curve Number (CN) will not change significantly under the developed condition. Under the existing condition, ground cover type is Light Woods, Grass in Fair Condition and the corresponding CN is 82. Assuming 4,000 s.f of impervious cover for dwellings and driveways per lot and lawn (grass) cover for the remainder, the per-lot ratio of impervious to pervious cover under the developed condition is 9%/92% which also corresponds to a CN of 82. Time of Concentration is calculated for each drainage area under the existing and developed conditions using WinTR-55. Since length of travel, slope and roughness coefficient (n) are largely unchanged under both existing and developed conditions, it follows that Time of Concentration also does not change.

Since the existing aggregate Curve Number and Time of Concentration calculated for this project do not change based on the anticipated development, the amount of runoff and runoff volume are not expected to change due to the proposed residential development of the proposed lots.

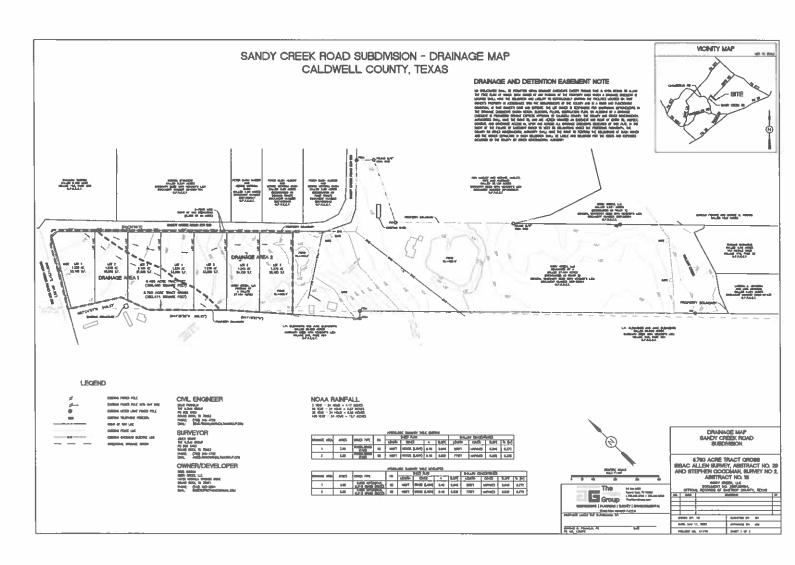
#### HYDROLOGIC SUMMARY TABLE EXISTING

ACTO TOTAL				<b>0</b> 11	SHEET FLOW				SHALLOW CONCENTRATED			
	DRAINAGE AREA	ACRES COVER TYPE		CN	LENGTH	COVER	n	SLOPE	LENGTH	COVER	SLOPE	Tc (hr)
ĺ	1	3.69	WOODS,GRASS (FAIR)	82	100FT	WOODS (LIGHT)	0.40	0.046	590FT	UNPAVED	0.046	0.272
	2	5.08	WOODS,GRASS (FAIR)	82	100FT	WOODS (LIGHT)	0.40	0.032	775FT	UNPAVED	0.032	0.335

#### HYDROLOGIC SUMMARY TABLE DEVELOPED

20111105 1051		ACT TO THE	011		SHEET FLOW			SHALLOW CO	NCENTRATED		
DRAINACE AREA	ACRES	COVER TYPE	CN	LENGTH	COVER	П	SLOPE	LENGTH	COVER	SLOPE	Tc (hr)
1	3.69	0.09% IMPERVIOUS, 0.91% GRASS (GOOD)	82	100FT	GRASS (LAWN)	0.40	0.046	590FT	UNPAVED	0.046	0.272
2	5.08	0.09% IMPERVIOUS, 0.91% GRASS (GOOD)	82	100FT	GRASS (LAWN)	0.40	0.032	775FT	UNPAVED	0.032	0.272

V APPENDIX – REFERENCE MATERIAL





#### NOAA Atlas 14, Volume 11, Version 2 Location name: Dale, Texas, USA\* Latitude: 29.9611°, Longitude: -97.5277° Elevation: 463.13 ft\*\* \* source: ESRI Maps \*\* source: USGS



#### **POINT PRECIPITATION FREQUENCY ESTIMATES**

Sanja Perica, Sandra Pavlovic, Michael St. Laurent, Carl Trypaluk, Dale Unruh, Orlan Wilhite NOAA, National Weather Service, Silver Spring, Maryland

PF\_tabular | PF\_graphical | Maps & aerials

#### PF tabular

			ation frequ		recurrence					
Duration	1	2	5	10	25	50	100	200	500	1000
5-min	<b>0.451</b> (0.341-0.595)	<b>0.535</b> (0.408-0.698)	<b>0.672</b> (0.512-0.883)	0.788 (0.591-1.05)	<b>0.948</b> (0.689-1.30)	1 <b>.07</b> (0.758-1.51)	<b>1.20</b> (0.827-1.74)	1.34 (0.898-1.99)	<b>1.52</b> (0.990-2.35)	1.67 (1.06-2.64)
10-min	0.716 (0.542-0.945)	<b>0.852</b> (0.650-1.11)	1.07 (0.816-1.41)	<b>1.26</b> (0.943-1.67)	1.51 (1.10-2.08)	1.72 (1.22-2.42)	1.92 (1.32-2.78)	2.13 (1.43-3.17)	2.41 (1.56-3.71)	2.62 (1.66-4.14)
15-min	0.906 (0.686-1.20)	1.07 (0.819-1.40)	1.35 (1.02-1.77)	1.57 (1.18-2.10)	<b>1.89</b> (1.37-2.59)	<b>2.13</b> (1.51-3.01)	2.38 (1.64-3.46)	2.65 (1.78-3.95)	3.02 (1.96-4.65)	3.31 (2 09-5 22)
30-min	1.29 (0.975-1.70)	<b>1.52</b> (1.16-1.99)	1.90 (1.45-2.49)	2.21 (1.66-2.95)	<b>2.65</b> (1.92-3.63)	<b>2.98</b> (2.10-4.20)	<b>3.32</b> (2.29-4.81)	3.70 (2.49-5.51)	<b>4.23</b> (2.75-6.52)	4.66 (2.95-7.36)
60-min	1.68 (1.27-2.22)	<b>2.00</b> (1.52-2.60)	<b>2.51</b> (1.91-3.29)	2.94 (2.20-3.91)	3.53 (2.56-4.84)	3.99 (2.82-5.62)	<b>4.47</b> (3.08-6.48)	5.01 (3.37-7.47)	<b>5.80</b> (3.77-8.95)	6.44 (4.08-10.2)
2-hr	2.02 (1.54-2.66)	<b>2.47</b> (1.87-3.17)	3.16 (2.41-4.11)	3.76 (2.83-4.99)	<b>4.63</b> (3.38-6.31)	5.32 (3.78-7.47)	<b>6.08</b> (4.21-8.76)	<b>6.95</b> (4.69-10.3)	<b>8.21</b> (5.35-12.6)	<b>9.27</b> (5.89-14.5)
3-hr	2.21 (1.68-2.89)	<b>2.74</b> (2.08-3.49)	3.55 (2.71-4.61)	<b>4.28</b> (3.23-5.66)	<b>5.35</b> (3.92-7.29)	<b>6.23</b> (4.44-8.72)	<b>7.20</b> (5.00-10.3)	<b>8.32</b> (5.62-12. <b>2</b> )	<b>9.97</b> (6.51-15.2)	11.4 (7.23-17.7)
6-hr	<b>2.53</b> (1.93-3.30)	<b>3.22</b> (2.42-4.03)	<b>4.22</b> (3.24-5.45)	<b>5.16</b> (3.92-6.80)	<b>6.58</b> (4.84-8.93)	<b>7.77</b> (5.57-10.8)	<b>9.12</b> (6.36-13.0)	10.7 (7.24-15.6)	13.0 (8.53-19.7)	15.0 (9.58-23.2)
12-hr	2.85 (2.19-3.70)	3.68 (2.77-4.56)	4.87 (3.74-6.24)	<b>6.00</b> (4.57-7.86)	<b>7.72</b> (5.72-10.4)	<b>9.21</b> (6.63-12.8)	10.9 (7.64-15.5)	12.9 (8.79-18.7)	16.0 (10.5-24.0)	18.6 (11.9-28.5)
24-hr	3.20 (2.47-4.14)	<b>4.17</b> (3.14-5.12)	<b>5.54</b> (4.28-7.07)	<b>6.87</b> (5.26-8.95)	8.90 (6.62-12.0)	10.7 (7.72-14.7)	<b>12.7</b> (8.94-17.9)	15.1 (10.3-21.8)	18.8 (12.4-28.1)	<b>22.0</b> (14.2-33.5)
2-day	3.60 (2.79-4.63)	<b>4.72</b> (3.56-5.75)	<b>6.29</b> (4.88-7.98)	<b>7.82</b> (6.01-10.1)	<b>10.2</b> (7.61-13.6)	<b>12.2</b> (8.90-16.8)	<b>14.6</b> (10.3-20.4)	<b>17.4</b> (11.9-24.8)	<b>21.5</b> (14.3-31.8)	<b>25.1</b> (16.2-37.8)
3-day	3.89 (3.03-4.99)	<b>5.09</b> (3.86-6.20)	<b>6.79</b> (5.28-8.60)	<b>8.43</b> (6.50-10.9)	10.9 (8.22-14.6)	13.2 (9.60-18.0)	15.7 (11.1-21.8)	18.6 (12.8-26.4)	<b>22.9</b> (15.2-33.6)	<b>26.5</b> (17.2-39.8)
4-day	<b>4.14</b> (3.23-5.31)	<b>5.39</b> (4.11-6.58)	<b>7.17</b> (5.59-9.07)	<b>8.88</b> (6.86-11.5)	11.5 (8.63-15.3)	13.8 (10.1-18.8)	<b>16.4</b> (11.6-22.7)	19.3 (13.3-27.3)	<b>23.6</b> (15.7-34.6)	<b>27.3</b> (17.7-40.8)
7-day	4.75 (3.72-6.07)	<b>6.09</b> (4.68-7.45)	8.02 (6.28-10.1)	9.83 (7.62-12.6)	12.6 (9.47-16.6)	14.9 (10.9-20.2)	<b>17.5</b> (12.5-24.2)	<b>20.5</b> (14.1-28.9)	<b>24.8</b> (16.5-36.1)	<b>28.4</b> (18.5-42.2)
10-day	<b>5.26</b> (4.13-6.70)	<b>6.66</b> (5.16-8.18)	<b>8.71</b> (6.84-11.0)	10.6 (8.24-13.6)	13.4 (10.1-17.7)	15.8 (11.6-21.3)	<b>18.4</b> (13.1-25.3)	<b>21.4</b> (14.8-30.0)	25.6 (17.1-37.1)	<b>29.2</b> (19.0-43.1)
20-day	<b>6.84</b> (5.39-8.67)	<b>8.36</b> (6.59-10.4)	<b>10.7</b> (8.48-13.5)	<b>12.8</b> (9.97-16.3)	<b>15.7</b> (11.9-20.6)	18.1 (13.3-24.2)	20.6 (14.7-28.2)	23.4 (16.3-32.7)	<b>27.4</b> (18.4-39.3)	<b>30.6</b> (20.0-44.9)
30-day	8.15 (6.44-10.3)	<b>9.76</b> (7.77-12.2)	<b>12.4</b> (9.82-15.5)	14.5 (11.4-18.5)	17.6 (13.3-22.9)	<b>19.9</b> (14.7-26.5)	<b>22.4</b> (16.1-30.5)	<b>25.1</b> (17.5-34.8)	<b>28.8</b> (19.4-41.2)	<b>31.8</b> (20.8-46.4)
45-day	10.00 (7.92-12.6)	11.8 (9.43-14.7)	14.7 (11.7-18.4)	17.1 (13.4-21.7)	<b>20.4</b> (15.4-26.4)	22.8 (16.8-30.3)	<b>25.3</b> (18.2-34.3)	<b>27.9</b> (19.5-38.6)	<b>31.3</b> (21.2-44.6)	<b>34.0</b> (22.3-49.3
60-day	11.6 (9.24-14.7)	13.6 (10.9-17.0)	16.8 (13.4-21.0)	19.4 (15.2-24.5)	22.9 (17.4-29.6)	25.5 (18.8-33.7)	28.0 (20.2-37.9)	<b>30.5</b> (21.4-42.1)	33.8 (22.8-47.8)	<b>36.1</b> (23.8-52.2)

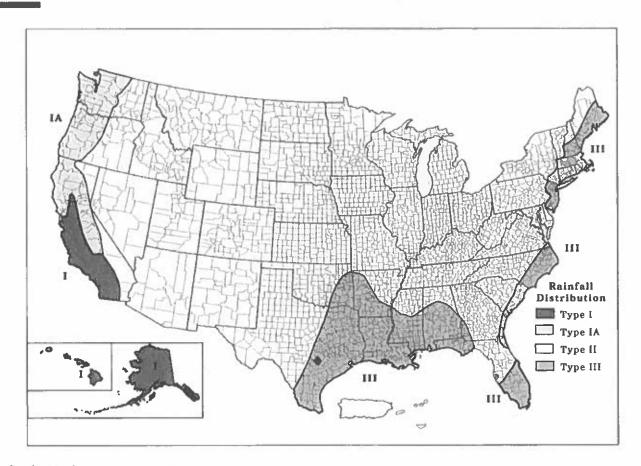
Precipitation frequency (PF) estimates in this table are based on frequency analysis of partial duration series (PDS).

Numbers in parenthesis are PF estimates at lower and upper bounds of the 90% confidence interval. The probability that precipitation frequency estimates (for a given duration and average recurrence interval) will be greater than the upper bound (or less than the lower bound) is 5%. Estimates at upper bounds are not checked against probable maximum precipitation (PMP) estimates and may be higher than currently valid PMP values. Please refer to NOAA Atlas 14 document for more information.

Back to Top

PF graphical

Figure B-2 Approximate geographic boundaries for NRCS (SCS) rainfall distributions



#### Rainfall data sources

This section lists the most current 24-hour rainfall data published by the National Weather Service (NWS) for various parts of the country. Because NWS Technical Paper 40 (TP-40) is out of print, the 24-hour rainfall maps for areas east of the 105th meridian are included here as figures B-3 through B-8. For the area generally west of the 105th meridian, TP-40 has been superseded by NOAA Atlas 2, the Precipitation-Frequency Atlas of the Western United States, published by the National Ocean and Atmospheric Administration.

#### East of 105th meridian

Hershfield, D.M. 1961. Rainfall frequency atlas of the United States for durations from 30 minutes to 24 hours and return periods from 1 to 100 years. U.S. Dept. Commerce, Weather Bur. Tech. Pap. No. 40. Washington, DC. 155 p.

#### West of 105th meridian

Miller, J.F., R.H. Frederick, and R.J. Tracey. 1973. Precipitation-frequency atlas of the Western United States. Vol. I Montana; Vol. II, Wyoming; Vol III, Colorado; Vol. IV, New Mexico; Vol V, Idaho; Vol. VI, Utah; Vol. VII, Nevada; Vol. VIII, Arizona; Vol. IX, Washington; Vol. X, Oregon; Vol. XI, California. U.S. Dept. of

Commerce, National Weather Service, NOAA Atlas 2. Silver Spring, MD.

#### Alaska


Miller, John F. 1963. Probable maximum precipitation and rainfall-frequency data for Alaska for areas to 400 square miles, durations to 24 hours and return periods from 1 to 100 years. U.S. Dept. of Commerce, Weather Bur. Tech. Pap. No. 47. Washington, DC. 69 p.

#### Hawaii

Weather Bureau. 1962. Rainfall-frequency atlas of the Hawaiian Islands for areas to 200 square miles, durations to 24 hours and return periods from 1 to 100 years. U.S. Dept. Commerce, Weather Bur. Tech. Pap. No. 43. Washington, DC. 60 p.

#### Puerto Rico and Virgin Islands

Weather Bureau. 1961. Generalized estimates of probable maximum precipitation and rainfall-frequency data for Puerto Rico and Virgin Islands for areas to 400 square miles, durations to 24 hours, and return periods from 1 to 100 years. U.S. Dept. Commerce, Weather Bur. Tech. Pap. No. 42. Washington, DC. 94 P.



SOIL SURVEY

48

Table 5.—Estimates of soil properties

[An asterisk in the first column indicates that at least one mapping unit in this series is made up of two or more kinds of soil, fully the instructions for referring to other series that appear in the first column of this table. The symbol

					Classifi	cation	Percent passing 8	
Soil series and map symbols	Hydro- logic group	Depth to bedrock	Depth from surface	Dominant USDA texture	Unified	AASHTO	Coarse fraction greater than 3 inches	No. 4 (4.7 mm)
		In	In				Pet	
*Arenosa: APC For Patilo part of APC, see Patilo series.	A	>72	0-84	Fine sand	SM, SP-SM	A-2-4		100
Behring: BeB, BeC2, BeD2	D	>72	0-8 8-24 24-49 49-60	Clay loamClayClayShaly clay	CH, CL CH, CL CH CH	A-7-6 A-7-6		100 100 90-100 85-100
Bosque: Bo, Bp	В	>72	0-25 25-60	Clay loamClay loam		A-7-6, A-6 A-6		100 100
Branyon: SrA, SrB	מ	>72	0-72 72 <b>-</b> 96	Clay Clay, silty clay, clay loam, loam, gravelly clay, gravelly loam, gravel.	CH CH, CL, GC, SC	A-7 A-2, A-4, A-6, A-7	0-10	95-100 40-100
Brazos variant: Bs	A	>72	0-60	Fine sand	SP, SP-SM	A-2-4, A-3		100
Burleson: 80A, 808	D	>72	0-4 4-24 24-54 54-60	Clay Clay Clay Clay Clay	CH CH	A-7-6 A-7-6 A-7-6 A-7-6		85-95 90-100 95-100 95-100
Chaney: CaC, Cb8, CcC2,	C	>72	0-12	Loamy fine sand, fine sandy loam.	SM, SM-SC	A-2-4	0-8	85-100
C:D3.			12-20 20-30 30-60	Clay	CH, CL	A-7-6 A-7-6 A-2, A-6, A-7-6		90-100 90-100 90-100
Crockett: Cf3, CrC2, CrD3	D	>72	0-12 12-54	Fine sandy loam Clay, sandy clay loam,	ML, SM CH, CL	A-2-4, A-4 A-7-6		95-100 95-100
			54-60	clay loam. Clay, sandy clay loam, clay loam, and weakly cemented shaly clay loam.	CH, CL	A-7-6		95-100
CgC	D	>72	0-12 12-60	Fine sandy loam Clay, sandy clay loam		A-2-4 A-7-6		55-80 95-100
Demona: DeC	- C	>72	0-26 26-50 50-60	Loamy fine sand Clay Sandy clay loam	CH, CL	A-2-4 A-7-6 A-2-6, A-6		90-100 90-100 90-100
Perris  Mapped only in a complex with Heiden soils.	D	>72	0-60	Clay, shaly clay	_ СН	A-7-6	1900 1000 1000 face 6444 Ann 1000 1000	95-100
Fett: fet	D	>72	0-14	Gravelly or very gravelly sandy loam	GP, GP-GM	A-1, A-2-4	0-10	12-22
			14-30	or loamy sand. Very gravelly or gravelly clay or	GC	A-2-7	0-10	30-45
			30-84	Sandy clay. Sandy clay, clay, gravelly clay.	CII	A-7-6	0-5	90-10

**Through Tax Year** 2021

## TAX CERTIFICATE

Certificate # 6996

Issued By:

Caldwell County Appraisal District 211 Bufkin Ln. P.O. Box 900

Owner ID: 234357

GIBBY CREEK LLC

16759 MARSALA SPRINGS DR

**ROUND ROCK, TX 78681** 

Lockhart, TX 78644

**Property Information** 

Property ID: 10533 Geo ID: 0100029-106-000-00

Legal Acres: 26.5670

Legal Desc: A029 ALLEN, ISAAC, ACRES 26.567

1840 SANDY CREEK RD DALE, TX 78616 Situs:

DBA:

Lockhart ISD

Exemptions: HS

For Entities Caldwell County Farm to Market Road

Value Information Improvement HS: 245,710

Improvement NHS: 15,310 Land HS: 26,390 Land NHS: 0 Productivity Market: 258,400 Productivity Use: 1.580 Assessed Value 288,990

Property is receiving Ag Use

**Current/Delinquent Taxes** 

This is to certify that, after a careful check of the tax records of this office, the following delinquent taxes, penalties, interest and any known costs and expenses as provided by Tax Code §33.48, are due on the described property for the following taxing unit(s):

Disc./P&I **Total Due** Year Entity Tax Due **Attorney Fee** Taxable 0.00 0.00 0.00 0.00 Totals:

Total Due if paid by: 06/30/2022 Effective Date: 06/08/2022

100.00%

0.00



Tax Certificate Issued for: Lockhart ISD

Taxes Paid in 2021 2.982.29 POSSIBLE ROLLBACK

Farm to Market Road Caldwell County

0.29 1,941.43

If applicable, the above-described property has/is receiving special appraisal based on its use, and additional rollback taxes may become due based on the provisions of the special appraisal (Comptroller Rule 9.3040) or property omitted from the appraisal roll as described under Tax Code Section 25.21 is not included in this certificate [Tax Code Section 31.08(b)].

Pursuant to Tax Code Section 31.08, if a person transfers property accompanied by a tax certificate that erroneously indicates that no delinquent taxes, penalties or interest are due a taxing unit on the property or that fails to include property because of its omission from an appraisal roll, the unit's tax lien on the property is extinguished and the purchaser of the property is absolved of liability to the unit for delinquent taxes, penalties or interest on the property or for taxes based on omitted property. The person who was liable for the tax for the year the tax was imposed or the property was omitted remains personally liable for the tax and for any penalties or interest.

A tax certificate issued through fraud or collusion is void.

This certificate does not clear abuse of granted exemptions as defined in Section 11.43 Paragraph(1) of the Texas Property Tax Code.

May Be Subject to Court Costs if Suit is Pending

Date of Issue: Requested By: 06/08/2022 GIBBY CREEK LLC

Fee Amount: 10.00 Reference #:

Signature of Authorized Officer of Collecting Office

Page: 1

# **Caldwell County Agenda Item**

**AGENDA DATE:** January 23, 2024

**Type of Agenda Item:** Subdivision

**Subject:** To discuss the development agreement for the Lantana

Subdivision located on FM 2720.

**Costs:** \$0.00

**Agenda Speakers:** Commissioner Westmoreland/Kasi Miles/Devin Lee

Kleinfelder

Backup Materials: Attached

**Total # of Pages:** 26

#### DEVELOPMENT AGREEMENT

This Development Agreement (the "Agreement") is by and between Caldwell County, a political subdivision of the state of Texas ("County"), and Continental Homes of Texas, Inc. (hereinafter "Declarant"), a \_\_\_\_\_ corporation ("Declarant"). The effective date of this Agreement ("Effective Date") shall be the date that it is executed by all parties.

**WHEREAS**, Declarant intends to acquire approximately 143.798 acres of real property, which is more particularly described in **Exhibit A-1** and **Exhibit A-2**, attached hereto (the "Property"); and

**WHEREAS**, Declarant desires to subdivide and develop the property as a single-family residential subdivision with an outparcel swing tract that may be developed with non-single family development (the "Project"); and

**WHEREAS**, the County and Declarant desire to design, engineer and construct the Project pursuant to the terms and conditions stated herein; and

**WHEREAS**, This Agreement delineates the conditions for the Project under which variances to the technical requirements of the Caldwell County Development Ordinance will be granted in exchange for a mutually agreeable alternate standard which meets the intent of the Ordinance and is in the interest of both parties.

**NOW, THEREFORE**, for and in consideration of the promises and mutual agreements set forth herein, the County and Declarant agree as follows:

#### 1. General Terms and Conditions

- a. The "Project" is defined as the subdivision and development of the Property, together with all related construction, drainage, detention and other improvements to be constructed or implemented on the Property.
- b. Declarant desires to subdivide and develop a portion of the Property as depicted on **Exhibit D** ("Concept Plan"), attached hereto and incorporated by reference, to be known as **Lantana**, consisting of up to **448** lots or residential units and an outparcel swing tract allowing for non-single family development.
- c. The benefit to the Parties set forth in this Agreement which exceed the minimum requirements of State law and Caldwell County Development Ordinance are good and valuable consideration for this Agreement, the sufficiency of which is hereby acknowledged by both Parties.

#### 2. Declarant Obligations

- a. Declarant will implement, at a minimum, Deed Restrictions and/or Restrictive Covenants that encumber each lot, tract or parcel, to include the following terms and conditions:
- b. All construction within the Project will consist of site-built structures, specifically excluding mobile homes, manufactured homes, and recreational vehicles. Temporary manufactured homes and recreation vehicles are allowed on the property for the sole purpose of establishing a resident to meet TCEQ requirements for creating a Municipal Utility District ("MUD"), for the purpose of supporting construction activities, and for sales activities directly related to selling homes. These temporary structures shall be removed from the property upon completion of these temporary activities.
- c. The deed restrictions shall include the following Dark Sky provision:

"Any light fixture used for exterior illumination must be fully shielded, pointed downward and placed in a manner so that the light source is not directly visible from any other properties or public roadways. In order to reduce glare and light trespass into neighboring lands and to reduce negative impacts to wildlife, exterior illumination shall be restricted to light sources with a Correlated Color Temperature of 2,700K or less. As used herein, "Fully Shielded" means no direct uplight (i.e., no light emitted above the horizontal plane running through the lowest point on the fixture where light is emitted). The use of streetlights should be held to a minimum. The use of reflective surfaces should always be considered as an alternative to streetlights."

- d. Approximately 20 acres of open space or parkland shall be provided within the Project Limits. All open space and parkland facilities will be maintained by the Home Owners Association, Property Owners Association, or another entity approved by County (ie., MUD). Declarant is required to provide open space improvements including trails, playscapes, pavilions with a total valuation of no less than \$500,000 for the entire project.
- f. Any and all sidewalks, trails, street lighting, storm sewers, alleys, and detention facilities constructed by Declarant shall be dedicated and maintained by Home Owners Association, Property Owners Association, or another entity approved by the County (ie., MUD) established for the purpose of owning and managing the common land or amenities and whose documents have been accepted and/or approved by the County.
- g. The Residential designation shown on the Concept Plan shall allow for lot widths forty feet (40') or greater, with no more than 65% of the lots having a width of less than forty-five feet (45'). Specific development regulations for each proposed residential use is contained in Exhibit C-Lot Development Regulations. This development shall be limited to no more than 750 residential units across the subject area. Areas designated as Swing Tract in **Exhibit D** shall also allow single-family residential uses.
- h. All single-family detached homes shall contain a minimum of a 2-car garage.
- i. All single-family detached driveways shall be a minimum of twenty feet (20') in depth as measured from the right-of-way or alley and sixteen feet (16') in width.
- j. All single-family attached and multi-family units shall provide a minimum of 2 parking spaces per unit plus 1 additional spot every 4 dwelling units..
- k. All commercial uses will be required to follow parking requirements outlined in Chapter 64, Section VII, Appendix II of the City of Lockhart Code of Ordinances. Permitted commercial uses for this development are contained in **Exhibit E**.
- l. All commercial and multi-family uses shall comply with the 2018 or earlier version of the International Fire Code (IFC), including streets, private roads, access drives as it specifically relates to fire access and adequate fire flow supply per the IFC.
- m. A single shade tree shall be provided for each residential lot per the City of Austin preferred plant list. Existing trees above 3" can also be used to meet this requirement. These trees shall be planted within the ROW between sidewalk and back of curb for alley loaded lots and within the building setback for all non-alley loaded lots. Planting zones for local roads where trees are planted between the back of curb and sidewalk shall be a minimum of 12' wide. Planting zones for collector or arterial roads where trees are planted between the back of curb and sidewalk shall be a minimum of 12' wide. Residential lot owners will be responsible for maintenance of street trees along their Right of Way frontage.

- n. The Parties shall execute a license agreement to maintain all non-standard improvements within the rights-of-way.
- p. Residential structures shall have a minimum 20-foot building setback from hydrocarbon-carrying pipeline easements.
- q. Developer shall reimburse County for costs incurred in the County Engineer's review of this Development Agreement within forty-five (45) days of receiving notice of such cost.
- r. Declarant and County agree that development of the Project, if in phases, shall comply with all Caldwell County rules regulating subdivision of real property, development, and construction, except as modified by this Agreement. In the event of a conflict between this Agreement and a County ordinance, rule or regulation, the terms of this Agreement shall control.
- s. The Declarant will dedicate XX feet of Right-of-Way from the centerline of Jolley Road as shown on .**Exhibit D**.
- t. The Declarant recognizes that FM 2720 will be realigned in the future by TXDOT and is planning the appropriate Right-of-Way dedication with this project, as shown on Exhibit D.
- 3. County Obligations. Caldwell County Commissioners court has met to consider this agreement, including the variances detailed in Exhibit B, and after a public hearing held on DATE, has approved this agreement along with the variances detailed in Exhibit B. County hereby approves the variances contained in Exhibit B. attached hereto, and agrees to permit development and construction of the Project in accordance with the variances. Any other proposed or requested waiver or variance from the County's standards or technical requirements shall be subject to the administration and procedures of the Caldwell County Development Ordinance.
- 4. Concept Plan Amendment. Declarant may make major or minor amendments to the Concept Plan upon notification to the County. "Major amendments" are all amendments that (i) result in the total number of residential lots exceeding 500 lots, or (ii) a change in the alignment of County View Road. All major amendments must be approved by Commissioner's Court. "Minor amendments" are all amendments that are not major amendments, and may be made by Declarant without approval of the County upon providing notice of the revised Concept Plan.
- **5. Vested Rights**. The Project shall be governed by the ordinances, rules, regulations and requirements in effect on the Effective Date, as modified by this Agreement. Minor amendments to the Concept Plan shall not be deemed a change in project for purposes of Declarant's vested rights under Chapter 245 of the Texas Local Government Code.
- **4. Actions Performable.** The County and the Declarant agree that all actions to be performed under this Agreement are performable in Caldwell County, Texas. This Agreement is contingent up Declarant's closing on its purchase of the Property, and shall terminate automatically if no development has occurred by January 1, 2026.
- **Municipal Utility District**. The County acknowledges that Declarant intends to seek approval from the Texas Commission on Environmental Quality for the creation of a MUD on the Property. The County supports and agrees to the creation of a MUD.
- **Default.** Notwithstanding anything herein to the contrary, no Party shall be deemed to be in default hereunder until the passage of ninety (90) calendar days after receipt by such party of notice of default from the other party. Upon the passage of ninety (90) calendar days without cure of the default, such party shall be deemed to have defaulted for purposes of this Agreement

- **7. Governing Law.** The County and Declarant agree that this Agreement has been made under the laws of the State of Texas in effect on this date, and that any interpretation of this Agreement at a future date shall be made under the laws of the State of Texas.
- **8. Changes in writing.** Any changes or additions or alterations to this Development Agreement must be agreed to in writing with signatures of both parties.
- **9. Severability**. If a provision hereof shall be finally declared void or illegal by any court or administrative agency having jurisdiction, the entire Agreement shall not be void, but the remaining provisions shall continue in effect as nearly as possible in accordance with the original intent of the parties.
- 10. Complete Agreement. This Agreement represents a complete agreement of the parties and supersedes all prior written and oral matters related to this Agreement. Any amendment to this Agreement must be in writing and signed by all parties.
- 11. Exhibits. All exhibits attached to this Agreement are incorporated by reference and expressly made part of this Agreement as if copied verbatim.
- 12. Notice. All notices, requests or other communications required or permitted by this Agreement shall be in writing and shall be sent by (i) email transmission, to the party to whom notice is given at the email address for such party set forth below, (ii) by overnight courier or hand delivery, or (iii) certified mail, postage prepaid, return receipt requested, and addressed to the parties at the following addresses:

To County: Caldwell County Judge

110 S. Main St., Rm. 101 Lockhart, TX 78644

With copy to:

Caldwell County Director of Sanitation

1700 FM 2720

Lockhart, Texas 78644

To Declarant: Continental Homes of Texas, Inc.

1306 E. McCarty Lane, Suite 100

San Marcos TX 78666

With copy to: Jackson Walker c/o Pam Madere

100 Congress Avenue, Suite #1100

Austin, TX 78701

- **13. Force Majeure**. Declarant and the County agree that the obligations of each party shall be subject to force majeure events such as natural calamity, fire, pandemic or strike.
- 14. Assignment. This Agreement may not be assigned by the Declarant without the written consent of the Caldwell County Commissioners Court, not to be unreasonably withheld, except that Declarant may assign this Agreement to a related or affiliated entity without the necessity of obtaining County approval. Since this agreement binds subsequent owners of the subject tract, the agreement should automatically be assigned to successor owners.
- 15. Signature Warranty Clause. The signatories to this Agreement represent and warrant that they have the authority to execute this Agreement on behalf of the County and Declarant, respectively.
- **16. Multiple Counterparts.** This Agreement may be executed in several counterparts, all of which taken together shall constitute one single agreement between the parties.

covenants running with the land comprising the Property and sh memorandum of this Agreement shall be recorded in the Off Texas.	_
IN WITNESS THEREOF, the parties have executed this, 20	agreement on the day of
COUNTY:	
Hoppy Haden Caldwell County Judge	
The State of Texas, County of Caldwell,	
Before me on this day personally to be the person whose name is subscribed to the foregoin that he executed the same for the purposes and consideration	g instrument and acknowledged to me
Given under my hand and seal of office this day of _	, A.D., 20
	Name:Notary Public

17. Agreement Binds Successors and Runs with the Land. This Agreement shall bind and inure to the benefit of the parties, their successors and assigns. The terms of this Agreement shall constitute

DECLARANT:		
By: Title: _		
The State of Texas, County of Caldwell,		
Before me on this proved to me through		
the foregoing instrument and acknowledged consideration therein expressed.	to me that he executed th	e same for the purposes and
Given under my hand and seal of office this	day of	, A.D., 20
	Name:	
	Notary Pu	

# Exhibit "A" Property Description

# Exhibit "B" Approved Variances

Ordinance #	<b>Current Code</b>	Proposed Variance				
A.3 (B)	The minimum lot is one quarter (1/2 apply to lots design drainage detention community uses.	The minimum lot size for residential tracts shall be 3,500 square feet.				
	Road Type		num Lot ontage	Building Setbacks		
	Local Streets	,	70'	20'		
A.3 (F)	Minor Collector	1	00'	25'	The minimum lot frontage for Local streets shall be 40'	
, ,	Major Collector	2	25'	30'	for Local streets shall be 40	
	Minor Arterial	3	00'	30'		
	Major Arterial	3	75'	30'		
	Road Type ed			am offset between adjacent driveways me side of the street 75'	The minimum offset between edges of adjacent driveways	
C.2	Local street (Rural		on the same side of the street			
	Local street (curb/gutter) 25'				shall be 10' for Local streets	
	Collector Road 150'				with curb and gutter.	
	Arterial			300'		
C.2.(6)	Driveways connect closer to the corner percent of parcel from Driveways connect located no closer to than 60 percent of parcent of parcel preater.	of intersection of intersectio	Driveways connecting to Local streets are to be located no closer to the corner of an intersecting right of way than 25 feet. Driveways connecting to all other street types are to be located no closer to the corner of an intersecting right of way than 50 feet.			

# Lot Standards

Exhibit "D"

Concept Plan

#### Exhibit E Permitted Commercial Uses

The following uses are allowed by-right:

- 1. Business service establishments.
- 2. Financial institutions and offices.
- 3. Furniture, appliance, and vehicle parts sales. All repair and storage areas shall be enclosed.
- 4. Wireless telecommunication facility
- 5. Indoor recreation, entertainment, and amusement facilities.
- 6. Mixed-use building.
- 7. Bingo parlor.
- 8. Parking lot or garage.
- 9. Telecommunication center or agency for customer service, technical support, or telemarketing operations.
- 10. Light assembly/fabrication or custom handicraft manufacturing
- 11.
- 12. Small engine repair.
- 13. Bar, tavern or lounge.
- 14. Cabinet or upholstery shop.
- 15. Hotel.
- 16. Retail stores, including sale of vehicle fuel and/or alcoholic beverages.
- 17. Parts, light equipment, and motor vehicle sales, rental, maintenance, and services. All repair activities shall be conducted within a fully enclosed building.
- 18. Eating establishments of any type, including on-premise consumption of alcoholic beverages.
- 19. Veterinary clinics. No outside stables or kennels.
- 20. Package sales of alcoholic beverages.
- 21.
- 22. Commercial outdoor recreation, entertainment and amusement.
- 23. Commercial indoor archery or firearms shooting range.
- 24. Limited industrial manufacturing.
- 25. Warehousing for local sales and distribution.

- 26. Self-storage warehouse facility.
- 27. Farm machinery and heavy equipment sales, service, rental and storage.
- 28. Veterinary hospitals and kennels.
- 29. Welding or machine shop.
- 30. Commercial outdoor recreation, entertainment and amusement.
- 31. Commercial outdoor archery range.
- 32. Limited industrial manufacturing.
- 33. Cabin resort.
- 34. Wild game processing.
- 35. Research and administrative facilities.
- 36. Sales, service and repair facilities
- 37. Light assembly/fabrication or custom handicraft manufacturing.
- 38. Service facilities and suppliers furnishing goods and services primarily within this district.
- 39. Restaurants and drive-in convenience stores which provide goods and services primarily within this district.
- 40. Educational facilities including school (public or private) and day care
- 41. Churches
- 42. Medical Office, Dentist Office, Medical Laboratory services, Minor Emergency Clinic

#### DEVELOPMENT AGREEMENT

This Development Agreement (the "Agreement") is by and between Caldwell County, a political subdivision of the state of Texas ("County"), and Continental Homes of Texas, Inc. (hereinafter "Declarant"), a \_\_\_\_\_ corporation ("Declarant"). The effective date of this Agreement ("Effective Date") shall be the date that it is executed by all parties.

**WHEREAS**, Declarant intends to acquire approximately 143.798 acres of real property, which is more particularly described in **Exhibit A-1** and **Exhibit A-2**, attached hereto (the "Property"); and

**WHEREAS**, Declarant desires to subdivide and develop the property as a single-family residential subdivision with an outparcel swing tract that may be developed with non-single family development (the "Project"); and

**WHEREAS**, the County and Declarant desire to design, engineer and construct the Project pursuant to the terms and conditions stated herein; and

**WHEREAS**, This Agreement delineates the conditions for the Project under which variances to the technical requirements of the Caldwell County Development Ordinance will be granted in exchange for a mutually agreeable alternate standard which meets the intent of the Ordinance and is in the interest of both parties.

**NOW, THEREFORE**, for and in consideration of the promises and mutual agreements set forth herein, the County and Declarant agree as follows:

#### 1. General Terms and Conditions

- a. The "Project" is defined as the subdivision and development of the Property, together with all related construction, drainage, detention and other improvements to be constructed or implemented on the Property.
- b. Declarant desires to subdivide and develop a portion of the Property as depicted on **Exhibit D** ("Concept Plan"), attached hereto and incorporated by reference, to be known as **Lantana**, consisting of up to **448** lots or residential units and an outparcel swing tract allowing for non-single family development.
- c. The benefit to the Parties set forth in this Agreement which exceed the minimum requirements of State law and Caldwell County Development Ordinance are good and valuable consideration for this Agreement, the sufficiency of which is hereby acknowledged by both Parties.

#### 2. Declarant Obligations

- a. Declarant will implement, at a minimum, Deed Restrictions and/or Restrictive Covenants that encumber each lot, tract or parcel, to include the following terms and conditions:
- b. All construction within the Project will consist of site-built structures, specifically excluding mobile homes, manufactured homes, and recreational vehicles. Temporary manufactured homes and recreation vehicles are allowed on the property for the sole purpose of establishing a resident to meet TCEQ requirements for creating a Municipal Utility District ("MUD"), for the purpose of supporting construction activities, and for sales activities directly related to selling homes. These temporary structures shall be removed from the property upon completion of these temporary activities.
- c. The deed restrictions shall include the following Dark Sky provision:

"Any light fixture used for exterior illumination must be fully shielded, pointed downward and placed in a manner so that the light source is not directly visible from any other properties or public roadways. In order to reduce glare and light trespass into neighboring lands and to reduce negative impacts to wildlife, exterior illumination shall be restricted to light sources with a Correlated Color Temperature of 2,700K or less. As used herein, "Fully Shielded" means no direct uplight (i.e., no light emitted above the horizontal plane running through the lowest point on the fixture where light is emitted). The use of streetlights should be held to a minimum. The use of reflective surfaces should always be considered as an alternative to streetlights."

- d. Approximately 20 acres of open space or parkland shall be provided within the Project Limits. All open space and parkland facilities will be maintained by the Home Owners Association, Property Owners Association, or another entity approved by County (ie., MUD). Declarant is required to provide open space improvements including trails, playscapes, pavilions with a total valuation of no less than \$500,000 for the entire project.
- f. Any and all sidewalks, trails, street lighting, storm sewers, alleys, and detention facilities constructed by Declarant shall be dedicated and maintained by Home Owners Association, Property Owners Association, or another entity approved by the County (ie., MUD) established for the purpose of owning and managing the common land or amenities and whose documents have been accepted and/or approved by the County.
- g. The Residential designation shown on the Concept Plan shall allow for lot widths forty feet (40') or greater, with no more than 65% of the lots having a width of less than forty-five feet (45'). Specific development regulations for each proposed residential use is contained in Exhibit C-Lot Development Regulations. This development shall be limited to no more than 750 residential units across the subject area. Areas designated as Swing Tract in **Exhibit D** shall also allow single-family residential uses.
- h. All single-family detached homes shall contain a minimum of a 2-car garage.
- i. All single-family detached driveways shall be a minimum of twenty feet (20') in depth as measured from the right-of-way or alley and sixteen feet (16') in width.
- j. All single-family attached and multi-family units shall provide a minimum of 2 parking spaces per unit plus 1 additional spot every 4 dwelling units..
- k. All commercial uses will be required to follow parking requirements outlined in Chapter 64, Section VII, Appendix II of the City of Lockhart Code of Ordinances. Permitted commercial uses for this development are contained in **Exhibit E**.
- l. All commercial and multi-family uses shall comply with the 2018 or earlier version of the International Fire Code (IFC), including streets, private roads, access drives as it specifically relates to fire access and adequate fire flow supply per the IFC.
- m. A single shade tree shall be provided for each residential lot per the City of Austin preferred plant list. Existing trees above 3" can also be used to meet this requirement. These trees shall be planted within the ROW between sidewalk and back of curb for alley loaded lots and within the building setback for all non-alley loaded lots. Planting zones for local roads where trees are planted between the back of curb and sidewalk shall be a minimum of 12' wide. Planting zones for collector or arterial roads where trees are planted between the back of curb and sidewalk shall be a minimum of 12' wide. Residential lot owners will be responsible for maintenance of street trees along their Right of Way frontage.

- n. The Parties shall execute a license agreement to maintain all non-standard improvements within the rights-of-way.
- p. Residential structures shall have a minimum 20-foot building setback from hydrocarbon-carrying pipeline easements.
- q. Developer shall reimburse County for costs incurred in the County Engineer's review of this Development Agreement within forty-five (45) days of receiving notice of such cost.
- r. Declarant and County agree that development of the Project, if in phases, shall comply with all Caldwell County rules regulating subdivision of real property, development, and construction, except as modified by this Agreement. In the event of a conflict between this Agreement and a County ordinance, rule or regulation, the terms of this Agreement shall control.
- s. The Declarant will dedicate XX feet of Right-of-Way from the centerline of Jolley Road as shown on .**Exhibit D**.
- t. The Declarant recognizes that FM 2720 will be realigned in the future by TXDOT and is planning the appropriate Right-of-Way dedication with this project, as shown on Exhibit D.
- 3. County Obligations. Caldwell County Commissioners court has met to consider this agreement, including the variances detailed in Exhibit B, and after a public hearing held on DATE, has approved this agreement along with the variances detailed in Exhibit B. County hereby approves the variances contained in Exhibit B. attached hereto, and agrees to permit development and construction of the Project in accordance with the variances. Any other proposed or requested waiver or variance from the County's standards or technical requirements shall be subject to the administration and procedures of the Caldwell County Development Ordinance.
- 4. Concept Plan Amendment. Declarant may make major or minor amendments to the Concept Plan upon notification to the County. "Major amendments" are all amendments that (i) result in the total number of residential lots exceeding 500 lots, or (ii) a change in the alignment of County View Road. All major amendments must be approved by Commissioner's Court. "Minor amendments" are all amendments that are not major amendments, and may be made by Declarant without approval of the County upon providing notice of the revised Concept Plan.
- **5. Vested Rights**. The Project shall be governed by the ordinances, rules, regulations and requirements in effect on the Effective Date, as modified by this Agreement. Minor amendments to the Concept Plan shall not be deemed a change in project for purposes of Declarant's vested rights under Chapter 245 of the Texas Local Government Code.
- **4. Actions Performable.** The County and the Declarant agree that all actions to be performed under this Agreement are performable in Caldwell County, Texas. This Agreement is contingent up Declarant's closing on its purchase of the Property, and shall terminate automatically if no development has occurred by January 1, 2026.
- **Municipal Utility District**. The County acknowledges that Declarant intends to seek approval from the Texas Commission on Environmental Quality for the creation of a MUD on the Property. The County supports and agrees to the creation of a MUD.
- **6. Default.** Notwithstanding anything herein to the contrary, no Party shall be deemed to be in default hereunder until the passage of ninety (90) calendar days after receipt by such party of notice of default from the other party. Upon the passage of ninety (90) calendar days without cure of the default, such party shall be deemed to have defaulted for purposes of this Agreement

- **7. Governing Law.** The County and Declarant agree that this Agreement has been made under the laws of the State of Texas in effect on this date, and that any interpretation of this Agreement at a future date shall be made under the laws of the State of Texas.
- **8. Changes in writing.** Any changes or additions or alterations to this Development Agreement must be agreed to in writing with signatures of both parties.
- **9. Severability**. If a provision hereof shall be finally declared void or illegal by any court or administrative agency having jurisdiction, the entire Agreement shall not be void, but the remaining provisions shall continue in effect as nearly as possible in accordance with the original intent of the parties.
- 10. Complete Agreement. This Agreement represents a complete agreement of the parties and supersedes all prior written and oral matters related to this Agreement. Any amendment to this Agreement must be in writing and signed by all parties.
- 11. **Exhibits**. All exhibits attached to this Agreement are incorporated by reference and expressly made part of this Agreement as if copied verbatim.
- 12. Notice. All notices, requests or other communications required or permitted by this Agreement shall be in writing and shall be sent by (i) email transmission, to the party to whom notice is given at the email address for such party set forth below, (ii) by overnight courier or hand delivery, or (iii) certified mail, postage prepaid, return receipt requested, and addressed to the parties at the following addresses:

To County: Caldwell County Judge

110 S. Main St., Rm. 101 Lockhart, TX 78644

With copy to:

Caldwell County Director of Sanitation

1700 FM 2720

Lockhart, Texas 78644

To Declarant: Continental Homes of Texas, Inc.

1306 E. McCarty Lane, Suite 100

San Marcos TX 78666

With copy to: Jackson Walker c/o Pam Madere

100 Congress Avenue, Suite #1100

Austin, TX 78701

- **13. Force Majeure**. Declarant and the County agree that the obligations of each party shall be subject to force majeure events such as natural calamity, fire, pandemic or strike.
- 14. Assignment. This Agreement may not be assigned by the Declarant without the written consent of the Caldwell County Commissioners Court, not to be unreasonably withheld, except that Declarant may assign this Agreement to a related or affiliated entity without the necessity of obtaining County approval. Since this agreement binds subsequent owners of the subject tract, the agreement should automatically be assigned to successor owners.
- **15. Signature Warranty Clause**. The signatories to this Agreement represent and warrant that they have the authority to execute this Agreement on behalf of the County and Declarant, respectively.
- **16. Multiple Counterparts.** This Agreement may be executed in several counterparts, all of which taken together shall constitute one single agreement between the parties.

17. Agreement Binds Successors and Runs with the Land the benefit of the parties, their successors and assigns. The transfer covenants running with the land comprising the Property and shamemorandum of this Agreement shall be recorded in the Offit Texas.	terms of this Agreement shall constitute all be binding on and benefit all Owners. A
IN WITNESS THEREOF, the parties have executed this, 20	agreement on the day of
COUNTY:	
Hoppy Haden Caldwell County Judge	
The State of Texas, County of Caldwell,	
Before me on this day personally to be the person whose name is subscribed to the foregoing that he executed the same for the purposes and consideration	g instrument and acknowledged to me
Given under my hand and seal of office this day of	, A.D., 20
	Name:
	Notary Public

DECLARANT:		
By: Title:		
The State of Texas, County of Caldwell,		
Before me on this proved to me through	day personally appeared	whose name is subscribed to
the foregoing instrument and acknowledged consideration therein expressed.		
Given under my hand and seal of office this	day of	, A.D., 20
	Name:	
	Notary P	

# Exhibit "A" Property Description

# Exhibit "B" Approved Variances

Ordinance #	<b>Current Code</b>	<b>Proposed Variance</b>					
A.3 (B)	The minimum lot is one quarter (1/apply to lots designation drainage detention community uses.	The minimum lot size for residential tracts shall be 3,500 square feet.					
	Road Type		num Lot intage	Building Setbacks			
	Local Streets	,	70'	20'			
A.3 (F)	Minor Collector	1	00'	25'	The minimum lot frontage		
, ,	Major Collector	2	25'	30'	for Local streets shall be 40'		
	Minor Arterial	3	00'	30'			
	Major Arterial	3	75'	30'			
G 2	Road Type  Local street (Rural		edges of	am offset between adjacent driveways me side of the street 75'	The minimum offset between edges of adjacent driveways		
C.2	Local street (curb/s		on the same side of the street shall be 10' for Local streets				
	Local street (curb/gutter) 25' Collector Road 150'				with curb and gutter.		
					with curb and gutter.		
C.2.(6)	Driveways connect closer to the corner percent of parcel from Driveways connect located no closer to than 60 percent of greater.	of interse rontage or ting to all to the corn	Driveways connecting to Local streets are to be located no closer to the corner of an intersecting right of way than 25 feet. Driveways connecting to all other street types are to be located no closer to the corner of an intersecting right of way than 50 feet.				

# Lot Standards

Exhibit "D"

Concept Plan

#### Exhibit E Permitted Commercial Uses

The following uses are allowed by-right:

- 1. Business service establishments.
- 2. Financial institutions and offices.
- 3. Furniture, appliance, and vehicle parts sales. All repair and storage areas shall be enclosed.
- 4. Wireless telecommunication facility
- 5. Indoor recreation, entertainment, and amusement facilities.
- 6. Mixed-use building.
- 7. Bingo parlor.
- 8. Parking lot or garage.
- 9. Telecommunication center or agency for customer service, technical support, or telemarketing operations.
- 10. Light assembly/fabrication or custom handicraft manufacturing
- 11.
- 12. Small engine repair.
- 13. Bar, tavern or lounge.
- 14. Cabinet or upholstery shop.
- 15. Hotel.
- 16. Retail stores, including sale of vehicle fuel and/or alcoholic beverages.
- 17. Parts, light equipment, and motor vehicle sales, rental, maintenance, and services. All repair activities shall be conducted within a fully enclosed building.
- 18. Eating establishments of any type, including on-premise consumption of alcoholic beverages.
- 19. Veterinary clinics. No outside stables or kennels.
- 20. Package sales of alcoholic beverages.
- 21.
- 22. Commercial outdoor recreation, entertainment and amusement.
- 23. Commercial indoor archery or firearms shooting range.
- 24. Limited industrial manufacturing.
- 25. Warehousing for local sales and distribution.

- 26. Self-storage warehouse facility.
- 27. Farm machinery and heavy equipment sales, service, rental and storage.
- 28. Veterinary hospitals and kennels.
- 29. Welding or machine shop.
- 30. Commercial outdoor recreation, entertainment and amusement.
- 31. Commercial outdoor archery range.
- 32. Limited industrial manufacturing.
- 33. Cabin resort.
- 34. Wild game processing.
- 35. Research and administrative facilities.
- 36. Sales, service and repair facilities
- 37. Light assembly/fabrication or custom handicraft manufacturing.
- 38. Service facilities and suppliers furnishing goods and services primarily within this district.
- 39. Restaurants and drive-in convenience stores which provide goods and services primarily within this district.
- 40. Educational facilities including school (public or private) and day care
- 41. Churches
- 42. Medical Office, Dentist Office, Medical Laboratory services, Minor Emergency Clinic

